TRANSPORTATION IMPROVEMENT PROGRAM FY 2022-2026

Municipal Reports

Parkland

Approved 7/8/2021

For complaints, questions or concerns about civil rights or nondiscrimination; or for special requests under the Americans with Disabilities Act, please contact: Hannah Bourgeois, Public Outreach Officer/Title VI Coordinator at (954) 876-0053 or <u>bourgeoish@browardmpo.org</u>



Transportation Improvement Program Overview

The Broward Metropolitan Planning Organization (MPO)'s Transportation Improvement Program (TIP) is a five-year program that prioritizes and documents the funding of transportation improvement projects the region expects to build over the next five years. The projects include reconstruction, maintenance, and operation of major highways, arterials, and intersections; maintenance and expansion of the public transit, aviation, and port systems; construction for bicycle paths, and improvements for pedestrians within the Broward region.

The Broward MPO updates the TIP annually and the MPO Board approves the TIP in July every year. The most recently approved TIP by the Board is the FY 2022-2026 TIP. The full TIP document is available at the link https://browardmpo.org/coreproducts/transportationimprovement-program-tip.

To help municipal partners review and monitor projects in the TIP falling in their jurisdiction, the Broward MPO has extracted a list of projects for each municipality from the FY 2022-2026 TIP. The list presented includes projects that fall in this municipal boundary but exclude county-wide and state-wide projects. The chart to the right illustrates how project information is organized.

How to Read the Broward MPO's TIP Pages

Broward MPO Transportation Improvement Program - FY 2022 - 2026 **Project Identification** Project Number (FM#) 4399901 CITY OF OAKLAND PARK SIDEWALKS - VARIOUS LOCATIONS Non-SIS Project Name SIDEWALK Nork Summary: From **Project Characteristics** To: Work Summary В North Andrees Gardens By-The-FDOT 5.641 Lead Agency ead Agency Lenath: Limits Length MTP Pg.: 5-3 MTP Page Number SIS Classification Fund Source 2022 2023 2024 2025 2026 Total CST TALT 41.941 41.941 0 0 **Financial Information** CST 2 458 145 SU 0 0 0 0 2 458 145 Phase CST TALU 184,683 0 0 184,683 0 0 Fund Source CST SA 101.183 101,183 0 0 Year Funds are Programmed CST ACSA 211.597 0 0 211.597 Prior Year Cost 2,997,549 0 2,997,549 Future Year Cost Tota 0 0 0 Total Project Cost **Project Description** Prior Year Cost: 987.491 Additional information uture Year Cost: linked to the project Total Project Cost: 3.985.040 2016 MPO CSLIP PRIORITY #1 FDOT IS DOING THE PROJECT ON BEHALF OF CITY OF OAKLAND PARK SEE WP45 FOR roject Description ADDITIONAL DETAILS ROADWAYS INCLUDE: NE 2ND AVE, RIGHT: NE 35TH CT. COMPOSITE: NE 37TH CT. NE 37TH CT. COMPOSITE: NE 37TH CT. NE 37TH CT. COMPOSITE: NE 37TH CT. Project Location Map Location of where the COMPOSITE project will implemented 2022-26 TIP (4-5-21)

The TIP may be revised due to changes in project status, project cost, and/or available revenues. These changes can be either a TIP amendment or an administrative modification. To download most recent Municipal TIP Report, please visit http://browarddev.dtstiptool.com/index.pl



Steps to download the most recent Municipal TIP Report:

- Step 1: Visit http://browarddev.dtstiptool.com/index.pl
- Step 2: Click the tab titled "Database Search"
- Step 3: Next to the "Municipality" search feature, click on the dropdown icon to scroll and select the municipality of your choice.
- Step 4: Once the desired municipality is selected, the table below will filter projects to display only those that are within the municipal boundary. **Click** the "Get Report" button above the table.
- Step 5: A window will appear on your screen where you are presented options on how you would like the information displayed. **Read** through the options and **select** the one of your choice.
- Step 6: Unselect "Cover Page"
- Step 7: **Click** the "Generate Report" button on the bottom right of the window.
- Step 8: A new button will appear on the window, titled "Download Report". **Click** this and you will be directed to a new tab with a downloadable PDF of your customized report.
- Step 9: Enjoy!

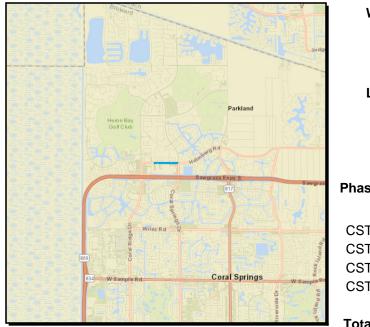
For questions please contact Christopher Restrepo at <u>restrepoc@browardmpo.org</u> or (954) 876-0061.



Section 1 - HIGHWAYS

4399951 HOLMBERG RD FROM HERON BAY BLVD TO PINE ISLAND RD

Non-SIS



Work Summary: BIKE LANE/SI		E/SIDEWALK	From:					
				То:				
Lead Agency:		FDOT		Length: 0.519				
				MTP Pg.: 5	-3			
Phase	Fund Source	2022	2023	2024	2025	2026	Total	
CST	TALT	48,386	0	0	0	0	48,386	
CST	LF	115,365	0	0	0	0	115,365	
CST	SU	494,372	0	0	0	0	494,372	
CST	TALU	89,852	0	0	0	0	89,852	
Total		747,975	0	0	0	0	747,975	

Prior Year Cost:	172,707
Future Year Cost:	
Total Project Cost:	920,682
Project Description:	2016 MP

2016 MPO CSLIP PRIORITY #10 FDOT IS DOING THE PROJECT ON BEHALF OF CITY OF PARKLAND RESTRIPING AND WIDENING FOR BICYCLE LANES AND THE ADDITION OF A RIGHT-TURN LANE. 52-02 LFA WITH CITY OF PARKLAND FOR ADDITIONAL TURN LANE

4365641 LOXAHATCHEE RD. FROM ARTHUR MARSHALL LOXAHATCHEE REFUGE TO SR-7/US-441

Non-SIS



Work Summary:		ROAD RECOI	NSTRUCTION - 2	From:			
				То:			
Lead Agency:		FDOT		Length:	6.15		
				MTP Pg.:	5-3		
Phase	Fund Source	2022	2023	2024	2025	2026	Total
PE	SU	60,000	0	0	0	0	60,000
CST	TALT	0	741,756	0	0	0	741,756
CST	LF	0	4,565,114	0	0	0	4,565,114
CST	CM	0	235,844	0	0	0	235,844
CST	SU	0	11,507,732	124,261	0	0	11,631,993
CST	TALU	0	689,919	0	0	0	689,919
CST	SA	0	9,784,793	0	0	0	9,784,793
Total		60,000	27,525,158	124,261	0	0	27,709,419

Prior Year Cost: 2,278,011

Future Year Cost: Total Project Cost:

Project Description:

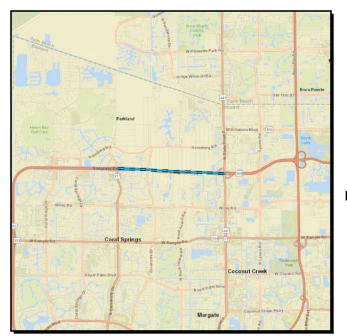
29,987,430

2015 MPO PRIORITY #6 MPO BIKE/PED PROGRAM PROJECT 5202=LF WITH THE CITY OF PARKLAND 5203=LF WITH BROWARD COUNTY REALIGNING EXIST 2 LANE ROAD FOR ADDITION OF BIKE LANE

Section 2 - TURNPIKE

4354615 WIDEN SAWGRASS (SR 869) UNIVERSITY DR TO SR7 (MP 14.8-18.4)(6TO10 LNS)

Non-SIS

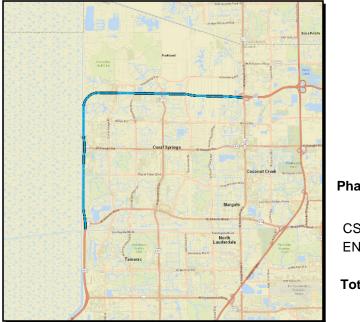


Wo	rk Summary:	ADD LAN RECONS		From:			
				То:			
Lea	d Agency:	FDOT		Length: 3.6			
				MTP Pg.: 1-7			
Phase	Fund Source	2022	2023	2024	2025	2026	Total
ENV	PKYI	200,000	50,000	0	0	0	250,000
CST	PKBD	0	0	0	0	103,843,434	103,843,434
RRU	PKYI	0	0	0	0	90,000	90,000
Total		200,000	50,000	0	0	103,933,434	104,183,434

Prior Year Cost:	1,500
Future Year Cost:	30,000
Total Project Cost:	104,214,934
Project Description:	

4354611 WIDEN SAWGRASS (SR869) ATLANTIC BLVD TO SAMPLE RD (MP 9-12)(6TO10 LNS)

Non-SIS

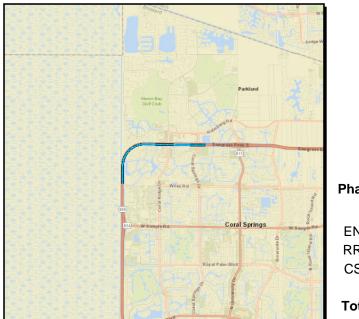


Work Summary:		ADD LANE RECONST		From:			
				То:			
Lead Agency:		FDOT		Length:	3		
				MTP Pg.: {	5-6		
Phase	Fund Source	2022	2023	2024	2025	2026	Total
CST	PKBD	0	0	80,023,525	0	0	80,023,525
ENV	PKYI	0	0	25,000	0	0	25,000
Total		0	0	80,048,525	0	0	80,048,525

Prior Year Cost:21,473,898Future Year Cost:101,522,423Project Description:101,522,423

4354614 WIDEN SAWGRASS (SR869) SAMPLE TO UNIVERSITY DR (MP 12-14.8)(6TO10 LNS)

Non-SIS



Work Summary:		ADD LAN RECONS		From:					
				То:					
Lead Agency:		FDOT		Length: 2.	8				
				MTP Pg.: 1-	7				
Phase	Fund Source	2022	2023	2024	2025	2026	Total		
ENV	PKYI	0	25,000	0	0	0	25,000		
RRU	PKYI	0	150,000	0	0	0	150,000		
CST	PKBD	0	0	0	0	86,613,039	86,613,039		
Total		0	175,000	0	0	86,613,039	86,788,039		

Prior Year Cost:	1,500
Future Year Cost:	1,222
Total Project Cost:	86,790,761
Project Description:	

Section 9 - Maintenance

4367295 HIGHWAY LIGHTING - SAWGRASS XWAY (SR 869)



Wo	rk Summary:	LIGHTIN	G	From:			
				То:			
Lead Agency:		FDOT			0		
				MTP Pg.:	5-3		
Phase	Fund Source	2022	2023	2024	2025	2026	Total
MNT	PKM1	160,000	160,000	160,000	160,000	160,000	800,000
Total		160,000	160,000	160,000	160,000	160,000	800,000

Prior Year Cost:	915,327
Future Year Cost:	
Total Project Cost:	1,715,327
Project Description:	

Non-SIS