# TRANSPORTATION IMPROVEMENT PROGRAM FY 2022-2026

Municipal Reports
Oakland Park

Approved 7/8/2021




# **Transportation Improvement Program Overview**

The Broward Metropolitan Planning Organization (MPO)'s Transportation Improvement Program (TIP) is a five-year program that prioritizes and documents the funding of transportation improvement projects the region expects to build over the next five years. The projects include reconstruction, maintenance, and operation of major highways, arterials, and intersections; maintenance and expansion of the public transit, aviation, and port systems; construction for bicycle paths, and improvements for pedestrians within the Broward region.

The Broward MPO updates the TIP annually and the MPO Board approves the TIP in July every year. The most recently approved TIP by the Board is the FY 2022-2026 TIP. The full TIP document is available at the link <a href="https://browardmpo.org/core-products/transportation-improvement-program-tip">https://browardmpo.org/core-products/transportation-improvement-program-tip</a>.

To help municipal partners review and monitor projects in the TIP falling in their jurisdiction, the Broward MPO has extracted a list of projects for each municipality from the FY 2022-2026 TIP. The list presented includes projects that fall in this municipal boundary but exclude county-wide and state-wide projects. The chart to the right illustrates how project information is organized.



The TIP may be revised due to changes in project status, project cost, and/or available revenues. These changes can be either a TIP amendment or an administrative modification. To download most recent Municipal TIP Report, please visit <a href="http://browarddev.dtstiptool.com/index.pl">http://browarddev.dtstiptool.com/index.pl</a>



# **Steps to download the most recent Municipal TIP Report:**

- Step 1: Visit <a href="http://browarddev.dtstiptool.com/index.pl">http://browarddev.dtstiptool.com/index.pl</a>
- Step 2: Click the tab titled "Database Search"
- Step 3: Next to the "Municipality" search feature, click on the dropdown icon to scroll and select the municipality of your choice.
- Step 4: Once the desired municipality is selected, the table below will filter projects to display only those that are within the municipal boundary. **Click** the "Get Report" button above the table.
- Step 5: A window will appear on your screen where you are presented options on how you would like the information displayed. **Read** through the options and **select** the one of your choice.
- Step 6: Unselect "Cover Page"
- Step 7: **Click** the "Generate Report" button on the bottom right of the window.
- Step 8: A new button will appear on the window, titled "Download Report". **Click** this and you will be directed to a new tab with a downloadable PDF of your customized report.
- Step 9: Enjoy!

For questions please contact Christopher Restrepo at <a href="restrepoc@browardmpo.org">restrepoc@browardmpo.org</a> or (954) 876-0061.



# Section 1 - HIGHWAYS

### 4399961 CITY OF OAKLAND PARK LAKESIDE SIDEWALKS - VARIOUS LOCATIONS

**Non-SIS** 



**Work Summary:** SIDEWALK From:

To:

Lead Agency: **FDOT Length:** 1.773

MTP Pg.: 5-3

Phase	Fund Source	2022	2023	2024	2025	2026	Total
CST	SU	1,549,664	0	0	0	0	1,549,664
CST	TALU	54,992	0	0	0	0	54,992
CST	ACSA	24,466	0	0	0	0	24,466
Total	_	1,629,122	0	0	0	0	1,629,122

**Prior Year Cost:** 586,070

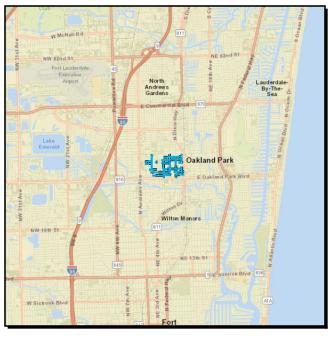
**Future Year Cost:** 

**Total Project Cost:** 2,215,192

2016 MPO CSLIP PRIORITY #12 FDOT IS DOING THE PROJECT ON BEHALF OF CITY OF OAKLAND PARK \*\*\*\*SEE WP45 FOR ADDITIONAL PROJ INFO\*\*\*\* **Project Description:** 

## 4399901 CITY OF OAKLAND PARK SIDEWALKS - VARIOUS LOCATIONS

**Non-SIS** 



Work Summary: SIDEWALK From:

To:

Lead Agency: FDOT Length: 5.641

MTP Pg.: 5-3

Total	2026	2025	2024	2023	2022	Fund Source	Phase
41,941	0	0	0	0	41,941	TALT	CST
2,458,145	0	0	0	0	2,458,145	SU	CST
184,683	0	0	0	0	184,683	TALU	CST
101,183	0	0	0	0	101,183	SA	CST
211,597	0	0	0	0	211,597	ACSA	CST
2,997,549	0	0	0	0	2,997,549	_	Total

Prior Year Cost: 987,491

**Future Year Cost:** 

Total Project Cost: 3,985,040

Project Description: 2016 MPO CSLIP PRIORITY #1 FDOT IS DOING THE PROJECT ON BEHALF OF CITY OF OAKLAND PARK SEE WP45 FOR

ADDITIONAL DETAILS ROADWAYS INCLUDE: NE 2ND AVE, RIGHT; NE 35TH CT, COMPOSITE; NE 35TH CT, COMPOSITE; NE 35TH ST, COMPOSITE; NE 35TH ST, COMPOSITE; NE 35TH ST, LEFT; NE 34TH ST, LEFT; NE 33RD ST, COMPOSITE; NE 32ND ST, COMPOSITE; NE 35TH ST, COMPOSITE; NE 35TH ST, COMPOSITE; NE 36TH ST, COMPOSITE; NE 37TH ST, COMPOSITE;

10TH AVE, LEFT; NE 10TH AVE, COMPOSITE; NE 32ND ST, COMPOSITE; NE 32ND ST, COMPOSITE; NE 11TH AVE,

COMPOSITE

# 4415811 FLORANADA ROAD FROM SR-811/DIXIE HWY TO SR-5/US-1/FEDERAL HWY

**Non-SIS** 



Work Summary: SIDEWALK From:

To:

Lead Agency: FDOT Length: 0.984

**MTP Pg.:** 5-3

Total	2026	2025	2024	2023	2022	Fund Source	Phase
418,041	0	0	0	33,162	384,879	SU	PE
59,999	0	0	50,000	9,999	0	SU	RRU
104,996	0	0	0	104,996	0	TALU	ENV
1,327,757	0	1,327,757	0	0	0	SU	CST
1,910,793	0	1,327,757	50,000	148,157	384,879	_	Total

**Prior Year Cost:** 

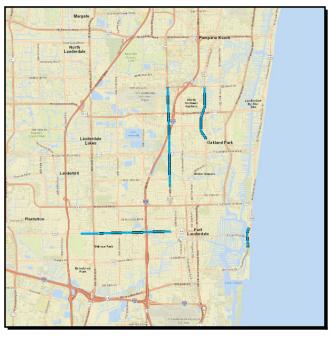
**Future Year Cost:** 

**Total Project Cost:** 1,910,793

**Project Description:** 2020 MPO CSLIP PRIORITY #2 FDOT IS DOING THE PROJECT ON BEHALF OF CITY OF OAKLAND PARK

# 4469991 INTERSECTION LIGHTING RETROFIT IMPROVEMENT

**Non-SIS** 



Work Summary: LIGHTING From:

To:

Lead Agency: FDOT Length: 11.07

MTP Pg.: 5-36

Phase	Fund Source	2022	2023	2024	2025	2026	Total
RRU	ACSS	0	137,758	0	0	0	137,758
CST	ACSS	0	0	899,135	0	0	899,135
Total	_	0	137,758	899,135	0	0	1,036,893

Prior Year Cost: 443,001

**Future Year Cost:** 

**Total Project Cost:** 1,479,894

**Project Description:** VARIOUS LOCATIONS WITHIN EAST-CENTRAL BROWARD COUNTY AND FTL AREAS

### 4442401 LLOYD ESTATES ELEMENTARY SCHOOL - VARIOUS LOCATIONS

**Non-SIS** 



**Work Summary:** SIDEWALK From:

To:

Lead Agency: **Length:** 3.111 CITY OF OAKLAND PARK

MTP Pg.: 5-3

Phase	Fund Source	2022	2023	2024	2025	2026	Total
CST	SR2T	0	917,749	0	0	0	917,749
Total	_	0	917,749	0	0	0	917,749

**Prior Year Cost:** 5,000

**Future Year Cost:** 

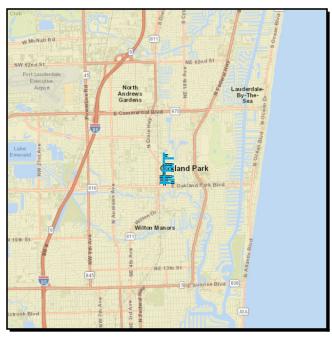
**Total Project Cost:** 922,749

**Project Description:** SRTS LAP PROJECT WITH CITY OF OAKLAND PARK; FILL SIDEWALK GAPS; INCLUDES MISCELLANEOUS INTERSECTION

UPGRADES (CROSSING AND ADA RAMPS) AS WELL AS SHARED LANE MARKINGS (SHARROWS). AREA BOUNDED BY SR-9/I-95;SR-845/POWERLINE RD. TO ANDREWS AVE. AND NW 38TH STREET TO PROSPECT RD.

# 4449981 NE 13TH IMPROVEMENTS VARIOUS LOCATIONS - CITY OF OAKLAND PARK

Non-SIS



Work Summary: BIKE LANE/SIDEWALK From:

To:

Lead Agency: FDOT Length: 2.884

MTP Pg.: 5-3

Phase	Fund Source	2022	2023	2024	2025	2026	Total
PE	TALU	5,000	0	0	0	0	5,000
CST	LF	0	0	4,077,759	0	0	4,077,759
CST	SU	0	0	1,265,223	0	0	1,265,223
CST	SA	0	0	5,000	0	0	5,000
Total	_	5,000	0	5,347,982	0	0	5,352,982

**Prior Year Cost:** 

**Future Year Cost:** 

**Total Project Cost:** 5,352,982

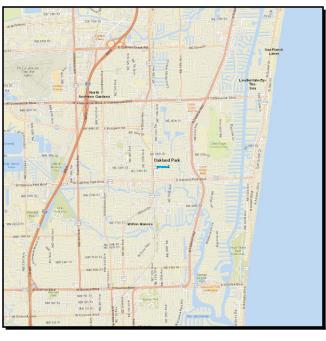
Project Description: 2019 MPO CSLIP PRIORITY; LAP WITH CITY OF OAKLAND PARK; NE 13TH AVENUE FROM OAKLAND PARK BLVD TO 40TH
PLACE: NE 32ND STREET FROM NE 12TH AVE TO NE 16TH AVE: NE 33RD STREET FROM NE 12TH AVE TO NE 16TH AVE: NE

PLACE; NE 32ND STREET FROM NE 12TH AVE TO NE 16TH AVE; NE 33RD STREET FROM NE 12TH AVE TO NE 16TH AVE; NE 34TH ST FROM NE 12TH AVE TO NE 16TH AVE; NE 35TH ST FROM NE 12TH AVE TO NE 36TH ST FROM NE

12TH AVE TO NE 16TH AVE; SEE WP45

### 4381161 NE 34 COURT FROM NE 12 TERRACE TO NE 16 AVENUE

**Non-SIS** 



**Work Summary:** LIGHTING From:

To:

Lead Agency: CITY OF OAKLAND **Length:** 0.249

PARK

MTP Pg.: 5-3

Total	2026	2025	2024	2023	2022	Fund Source	Phase
417,265	0	0	0	0	417,265	ACSU	PE
37,735	0	0	0	0	37,735	TALU	PE
310,317	0	0	310,317	0	0	SU	CST
1,102,260	0	0	1,102,260	0	0	TALU	CST
1,867,577	0	0	1,412,577	0	455,000	_	Total

**Prior Year Cost:** 

**Future Year Cost:** 

**Total Project Cost:** 1,867,577

2015 MPO PRIORITY #3 BROWARD MPO LOCAL INITIATIVE PRIORITY PROJECT IN CITY OF OAKLAND PARK 2015; ADDING NEW SIDEWALKS, BIKE LANES, AND PEDESTRIAN LIGHTING; LAP WITH CITY OF OAKLAND PARK-DESIGN AND CONSTRUCTION **Project Description:** 

### 4455191 NW 19TH STREET FROM NW 31ST AVENUE TO POWERLINE ROAD

**Non-SIS** 



**Work Summary:** MEDIAN MODIFICATION From:

To:

Lead Agency: **Length:** 1.177 **FDOT** 

MTP Pg.: 5-30

Phase	Fund Source	2022	2023	2024	2025	2026	Total
PE	TALU	0	5,000	0	0	0	5,000
CST	LF	0	0	0	135,643	0	135,643
CST	SU	0	0	0	1,536,533	0	1,536,533
Total		0	5,000	0	1,672,176	0	1,677,176

**Prior Year Cost:** 

**Future Year Cost:** 

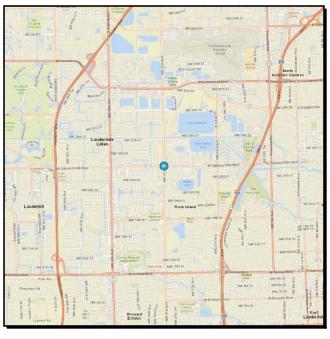
**Total Project Cost:** 1,677,176

**Project Description:** 

2021 MPO CSLIP PRIORITY #9 LAP W/BROWARD COUNTY. SCOPE INCLUDES THE FOLLOWING: MILLING AND RESURFACING; CONSTRUCT RAISED MEDIAN REFUGE ISLANDS IN THE CENTER OF A TWO WAY LEFT TURN; EXISTING CROSSWALK WILL BE REPLACED AND CURB RAMPS UPGRADED TO MEET ADA.

### 4475461 SR-816/OAKLAND PARK BLVD AT NW 31ST AVENUE

**Non-SIS** 



**Work Summary:** LIGHTING From:

To:

Lead Agency: Length: 0.11 **FDOT** 

MTP Pg.: 5-36

Phase	Fund Source	2022	2023	2024	2025	2026	Total
PE	DDR	92,960	0	0	0	0	92,960
PE	ACSS	294,466	0	0	0	0	294,466
PE	SA	0	33,381	0	0	0	33,381
Total	_	387,426	33,381	0	0	0	420,807

**Prior Year Cost:** 

**Future Year Cost:** 

**Total Project Cost:** 420,807

**Project Description:** 

B/C RATIO = 7.3 NPV 14,945,053 SHSP EMPHASIS AREA (S) INTERSECTION CRASHES. UPGRADE EXISTING LIGHTING ALONG INTERSECTION APPROACHES. ADD A RIGHT-TURN OVERLAP PHASE FOR EASTBOUND AND WESTBOUND RIGHT-TURN MOVEMENTS. INSTALL ADDITIONAL SIGNAL HEADS FACING EASTBOUND/WESTBOUND TRAFFIC, SO THAT

EACH THROUGH LANE HAS A SIGNAL HEAD. (SEE WP45)

### 4417591 **SR-84 RAIL MONITORING & 4 FEC CROSSINGS**

**Non-SIS** 



**Work Summary:** ITS COMMUNICATION SYSTEM From:

To:

Lead Agency: **FDOT** Length: 1.71

**MTP Pg.:** 5-3

Phase	Fund Source	2022	2023	2024	2025	2026	Total
CST	DITS	0	1,298,737	0	0	0	1,298,737
CST	DIH	0	56,868	0	0	0	56,868
CST	DDR	0	383,173	0	0	0	383,173
Total		0	1,738,778	0	0	0	1,738,778

531,622 **Prior Year Cost:** 

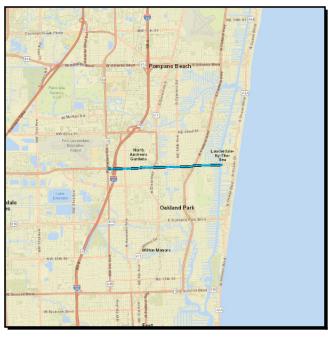
**Future Year Cost:** 

**Total Project Cost:** 2,270,400

**Project Description:** CROSSINGS: OAKLAND PARK BLVD, SUNRISE BLVD, PEMBROKE ROAD, HALLANDALE BEACH BLVD 2019 MPO PRIORITY #16/TSM&O

# 4461821 SR-870/COMMERCIAL BLVD FR SR-845/POWERLINE RD TO W TRADEWINDS AVE

**Non-SIS** 



Work Summary: RESURFACING From:

To:

Lead Agency: FDOT Length: 3.663

**MTP Pg.:** 5-3

Total	2026	2025	2024	2023	2022	Fund Source	Phase
35,478	0	0	0	0	35,478	DIH	PE
95,000	0	0	0	0	95,000	DDR	PE
5,113,908	0	0	5,113,908	0	0	DS	CST
68,385	0	17,472	50,913	0	0	DIH	CST
709,052	0	0	709,052	0	0	DDR	CST
6,021,823	0	17,472	5,873,873	0	130,478	_	Total

**Prior Year Cost:** 1,018,605

**Future Year Cost:** 

**Total Project Cost:** 7,040,428

**Project Description:** G/W: 441944-1;441944-2

### 4419442 SR-870/COMMERCIAL BLVD FROM ROCK ISLAND ROAD TO ANDREWS AVENUE

**Non-SIS** 



TRAFFIC OPS IMPROVEMENT **Work Summary:** From:

To:

Lead Agency: **FDOT Length:** 4.851

MTP Pg.: 5-3

Tota	2026	2025	2024	2023	2022	Fund Source	Phase
27,12	0	0	0	13,563	13,563	DIH	PE
287,22	0	0	0	0	287,222	ACSS	PE
1,967,68	0	0	1,967,687	0	0	ACSS	CST
69,12	0	0	69,125	0	0	SA	CST
2,351,16	0	0	2,036,812	13,563	300,785	_	Total

**Prior Year Cost:** 

**Future Year Cost:** 

**Total Project Cost:** 2,351,160

ANTICIPATED NPV=\$16,463,201; B/C=10.3 DEPLOY ADAPTIVE TRAFFIC CONTROL SYSTEM (ATCS) G/W: 441944-1 & 446182-1 2019 MPO PRIORITY #16/TSM&O **Project Description:** 

### 4419441 SR-870/COMMERCIAL BLVD FROM ROCK ISLAND ROAD TO SR-5/US-1

**Non-SIS** 



**Work Summary:** ATMS - ARTERIAL TRAFFIC MGMT From:

To:

Lead Agency: **FDOT Length:** 6.778

MTP Pg.: 5-3

Phase	Fund Source	2022	2023	2024	2025	2026	Total
PE	DITS	675,000	0	0	0	0	675,000
CST	LF	0	0	782,970	0	0	782,970
CST	DIH	0	0	141,200	0	0	141,200
CST	DDR	0	0	2,613,457	0	0	2,613,457
Total	_	675,000	0	3,537,627	0	0	4,212,627

**Prior Year Cost:** 

**Future Year Cost:** 

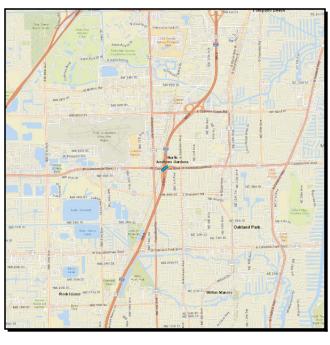
**Total Project Cost:** 4,212,627

INSTALL ADAPTIVE TRAFFIC CONTROL SYSTEM AND ATMS G/W: 441944-2 & 446182-1 2019 MPO PRIORITY #16/TSM&O 52-02:LFA W/BROWARD COUNTY FOR BLUETOOTH DEVICES AND ATSPM (AUTOMATED TRAFFIC SIGNAL PERFORMANCE **Project Description:** 

MEASURES) - SURTAX

# 4434621 SR-870/COMMERCIAL BLVD WB ON RAMP TO I-95 SB

**Non-SIS** 



Work Summary: BRIDGE - PAINTING From:

To:

Lead Agency: FDOT Length: 0.147

MTP Pg.: 5-3

Phase	Fund Source	2022	2023	2024	2025	2026	Total
CST	DIH	52,102	0	0	0	0	52,102
CST	BRRP	594,486	0	0	0	0	594,486
Total	_	646,588	0	0	0	0	646,588

Prior Year Cost: 143,353

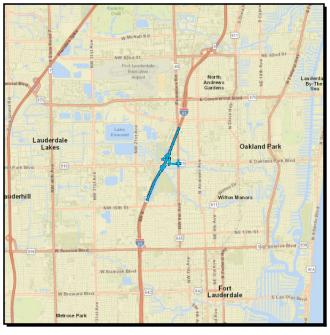
**Future Year Cost:** 

**Total Project Cost:** 789,941

**Project Description:** BRIDGE PAINTING

### 4391721 SR-9/I-95 AT SR-816/OAKLAND PARK BOULEVARD

**Non-SIS** 



**Work Summary:** INTERCHANGE - ADD From: LANES

Lead Agency: **FDOT Length: 3.351** 

MTP Pg.: 5-5

To:

Phase	Fund Source	2022	2023	2024	2025	2026	Total
PDE	ACNP	0	510,000	2,000,000	0	0	2,510,000
PDE	SA	0	0	75,000	0	0	75,000
PE	ACNP	0	0	0	0	5,415,000	5,415,000
ENV	ACNP	0	0	0	0	20,000	20,000
Total	_	0	510,000	2,075,000	0	5,435,000	8,020,000

**Prior Year Cost:** 

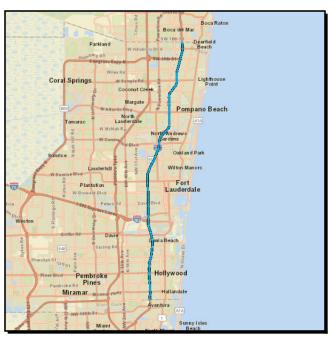
**Future Year Cost:** 

**Total Project Cost:** 8,020,000

BASED ON I-95 BROWARD INTERCHANGE MASTER PLAN CONCEPT. INCLUDES INTERSECTION AT SR-845/POWERLINE RD AND SR-816/OAKLAND PARK BLVD R/W NEEDED **Project Description:** 

# 4331088 SR-9/I-95 FR MIAMI-DADE/BROWARD COUNTY LINE TO PALM BEACH COUNTY LINE

**Non-SIS** 



**Work Summary:** PRELIM ENG FOR From: FUTURE CAPACITY

To:

Lead Agency: FDOT Length: 25.307

MTP Pg.: 5-5

Phase	Fund Source	2022	2023	2024	2025	2026	Total
CST	ACNP	250,000	0	0	0	0	250,000
CST	DDR	0	500,000	250,000	0	0	750,000
Total	_	250,000	500,000	250,000	0	0	1,000,000

**Prior Year Cost:** 15,951,121

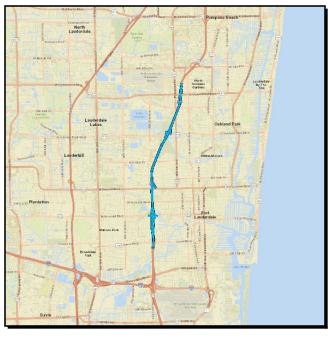
**Future Year Cost:** 

**Total Project Cost:** 16,951,121

Project Description: CORRIDOR DESIGN CONSULTANT CONTRACT #2 FOR I-95 PHASE 3 CORRIDOR-433108 1

# 4331084 SR-9/I-95 FR S. OF SR-842/BROWARD BLVD TO N. OF SR-870/COMMERCIAL BLVD

**Non-SIS** 



Work Summary: ADD SPECIAL USE LANE From:

To:

Lead Agency: FDOT Length: 10.079

**MTP Pg.:** 5-5

Total	2026	2025	2024	2023	2022	Fund Source	Phase
1,342,198	0	0	0	0	1,342,198	ACSA	DSB
1,342,198	0	0	0	0	1,342,198	-	Total

**Prior Year Cost:** 173,596,331

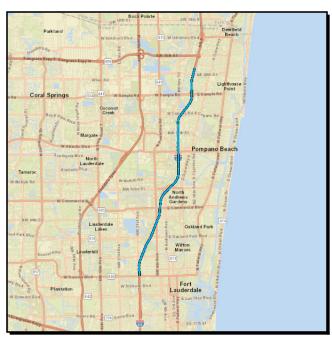
**Future Year Cost:** 

**Total Project Cost:** 174,938,529

Project Description: PHASE 3A MANAGED LANES (3A-1) 2014 MPO #19; LET WITH 428009-1

### SR-9/I-95 FROM N OF SUNRISE TO S OF SW 10TH STREET 4331087

**Non-SIS** 



**Work Summary:** LANDSCAPING From:

To:

Lead Agency: **FDOT** Length: 10

MTP Pg.: 5-3

Phase	Fund Source	2022	2023	2024	2025	2026	Total
CST	DIH	0	51,331	0	0	0	51,331
CST	DDR	0	1,439,554	0	0	0	1,439,554
Total	_	0	1,490,885	0	0	0	1,490,885

200,478 **Prior Year Cost:** 

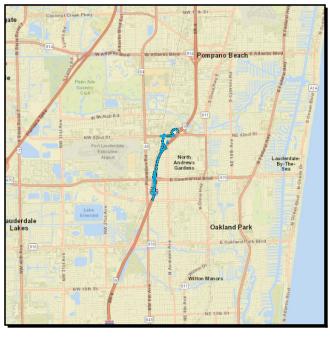
**Future Year Cost:** 

**Total Project Cost:** 1,691,363

STANDALONE DEPENDENT PROJECT ALONG I-95 CORRIDOR AND SAMPLE ROAD INTERCHANGE. MINOR IMPROVEMENTS AT INTERCHANGES WITH ATLANTIC AND COPANS. I-95 EXPRESS PHASE 3A-1, 3A-2,3B-1 BROWARD. **Project Description:** 

### 4358082 SR-9/I-95 FROM S OF COMMERCIAL BLVD. TO CYPRESS CREEK ROAD

**Non-SIS** 



**Work Summary: INTERCHANGE** From: JUSTIFICA/MODIFICA

To:

Lead Agency: **FDOT** Length: 3.65

MTP Pg.: 5-5

Phase	Fund Source	2022	2023	2024	2025	2026	Total
ROW	DDR	58,020	366,734	0	0	0	424,754
Total	_	58,020	366,734	0	0	0	424,754

**Prior Year Cost:** 531,000

**Future Year Cost:** 

**Total Project Cost:** 955,754

CYPRESS CREEK RD FROM SFRC TO CENTERLINE OF I-95; N ANDREWS AVE FROM N OF NW 57TH ST TO NW 1ST AVE AND BRIDGE; I-95 SB OFF RAMP TO COMMERCIAL BLVD; I-95 SB ON RAMP FROM EB COMMERCIAL BLVD; I-95 SB ON RAMP **Project Description:** 

FROM WB COMMERCIAL BVLD

### 4441171 **TSM&O GENERATOR INTEGRATION - 3 LOCATIONS**

**Non-SIS** 



**Work Summary:** MISCELLANEOUS CONSTRUCTION From:

To:

Lead Agency: **FDOT Length:** 2.303

**MTP Pg.:** 5-3

Phase	Fund Source	2022	2023	2024	2025	2026	Total
CST	DIH	60,952	0	0	0	0	60,952
CST	DDR	1,410,427	0	0	0	0	1,410,427
Total	-	1,471,379	0	0	0	0	1,471,379

**Prior Year Cost:** 445,867

**Future Year Cost:** 

**Total Project Cost:** 1,917,246

**Project Description:** SR-9/I-95 AND SR-816/OAKLAND PARK BLVD; SR-9/I-95 AND SR-842/BROWARD BLVD; SR-9/I-95 AND SR-858/HALLANDALE BEACH BLVD

Section 10 - FLP: INTERMODAL

# 4233932 BROWARD/I-95 EXPRESS BUS PURCHASE & STATION IMPROVEMENTS

**Non-SIS** 



Work Summary: INTERMODAL HUB From: CAPACITY

To:

**Lead Agency:** BROWARD COUNTY 0

MTP Pg.: 5-4

Total	2026	2025	2024	2023	2022	Fund Source	Phase
851,102	0	0	0	0	851,102	DPTO	CAP
851,102	0	0	0	0	851,102	•	Total

**Prior Year Cost:** 9,829,693

**Future Year Cost:** 

**Total Project Cost:** 10,680,795

**Project Description:** PHASE 2 EXPRESS BUS REPLACEMENT

# Section 11 - MISCELLANEOUS

### 4402322 I-95/MOT/ENHANCED OPERATIONS IN BROWARD & PALM BEACH

**Non-SIS** 



**Work Summary:** OPERATING/ADMIN. From: ASSISTANCE

To:

Responsible Agency Not Available Lead Agency: 0

**MTP Pg.:** 5-3

Total	2026	2025	2024	2023	2022	Fund Source	Phase
800,000	200,000	0	200,000	200,000	200,000	DS	OPS
800,000	200,000	0	200,000	200,000	200,000	•	Total

**Prior Year Cost:** 

**Future Year Cost:** 

**Total Project Cost:** 800,000

**Project Description: HOV ENFORCEMENT** 

### 2314824 I-95/MOT/ENHANCED OPERATIONS IN BROWARD & PALM BEACH

**Non-SIS** 



**Work Summary:** OPERATING/ADMIN. From: ASSISTANCE

To:

Responsible Agency Not Available Lead Agency: 0

**MTP Pg.:** 5-3

Phase	Fund Source	2022	2023	2024	2025	2026	Total
OPS	TOBG	377,918	377,918	377,918	377,918	377,918	1,889,590
OPS	TOBD	377,918	377,918	377,918	377,918	377,918	1,889,590
Total	_	755,836	755,836	755,836	755,836	755,836	3,779,180

**Prior Year Cost:** 

**Future Year Cost:** 

**Total Project Cost:** 3,779,180

**Project Description:** EXEMPT CONTRACT FOR FHP EXPRESS LANES ENFORCEMENT