

# FY 2013/2014 through FY 2017/2018 Capacity Projects on the Strategic Intermodal System State of Florida Department of Transportation

ultimodal



This Page is intentionally left blank

The FDOT Systems Planning Office produces a document set known as the SIS Funding Strategy, which includes three inter-related sequential documents that identify potential Strategic Intermodal System (SIS) Capacity Improvement projects in various stages of development. All of the projects identified within the SIS Funding Strategy are considered financially feasible for implementation within the next 25 year period. The Florida Legislature established the SIS in 2003 to enhance Florida's economic prosperity and competitiveness. The system encompasses transportation facilities of statewide and interregional significance, and is focused on the efficient movement of passengers and freight. The combined document set, as illustrated below, illustrates projects that are funded (Year 1), programmed for proposed funding (Years 2 through 5), planned to be funded (Years 6 through 10), and considered financially feasible based on projected State revenues (Years 11 through 25).

### **First Five Year Plan**\*

The First Five Plan illustrates projects on the SIS that are funded by the Legislature in the Work Program (Year 1) and projects that are programmed for proposed funding in the next 2 to 5 years.

**<u>Update Cycle:</u>** Adopted annually by the Legislature, effective July  $1^{st}$  each year with the start of the new fiscal year.

\*SIS Capacity Projects included in the Adopted Five-Year Work Program

### **Second Five Year Plan**

The Second Five Plan illustrates projects on the SIS that are planned to be funded in the second five years of the Work Program (Years 6 through 10). Projects in this plan could move forward into the First Five Plan as funds become available.

**Update Cycle:** Typically updated annually, usually in late summer following the First Five Plan update.

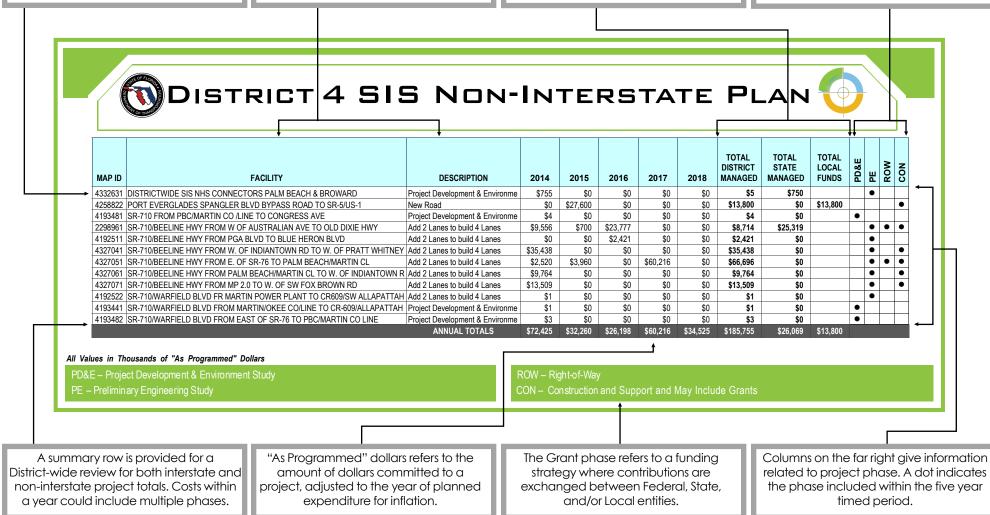
### **Cost Feasible Plan**

The Cost Feasible Plan illustrates projects on the SIS that are considered financially feasible during the last fifteen years (years 11 to 25) of the State's Long Range Plan, based on current revenue forecasts. Projects in this plan could move forward into the Second Five as funds become available or backwards into the Needs Plan if revenues fall short of projections.

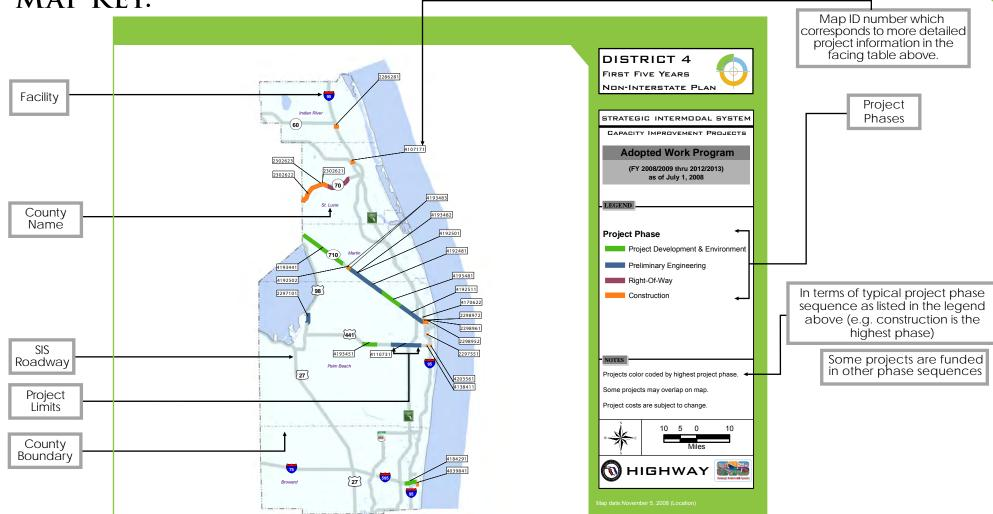
**<u>Update Cycle:</u>** Typically updated every 2 to 3 years as new revenue forecasts become available.

### TABLE KEY:

Projects are listed in the table and the associated map by Map ID numbers that correspond to the Work Program Item Segment. Project facility name and limits, or in the case of an interchange project, the interchange location is identified; and the work improvement description are identified in these columns. Project funding distribution is shown in these columns and is summarized by District, Statewide, and Local allocated funds. Some projects may not display on the map due to undetermined project location at this time. Most of these projects are in the early planning and engineering phases.



### MAP KEY:



#### **Project Phases**

Work Program Phase consists of Phase Group (major areas of work performed) and Phase Type (who is being paid to perform the work). Phases include all Phase Types other than Phase Type 1 (In-House) and Phase Type 9 (Indirect Support). See the Work Program Instructions at http://www.dot.state.fl.us/programdevelopmentoffice/ for additional information.

Project Development and Environment - Study that satisfies the National Environmental Policy Act (NEPA) process resulting in a location design concept for an engineering and environmentally feasible alternative to meet the need determined in the planning phase. Defined by Phase Group 2 (PD&E).

Preliminary Engineering - Program to further develop and analyze location and design engineering phases of highway and bridge construction projects. Defined by Phase Group 3 (PE) and Phase Group C (Environmental).

Right of Way - The phase of acquiring land to support the construction projects. Defined by Phase Group 4 (ROW).

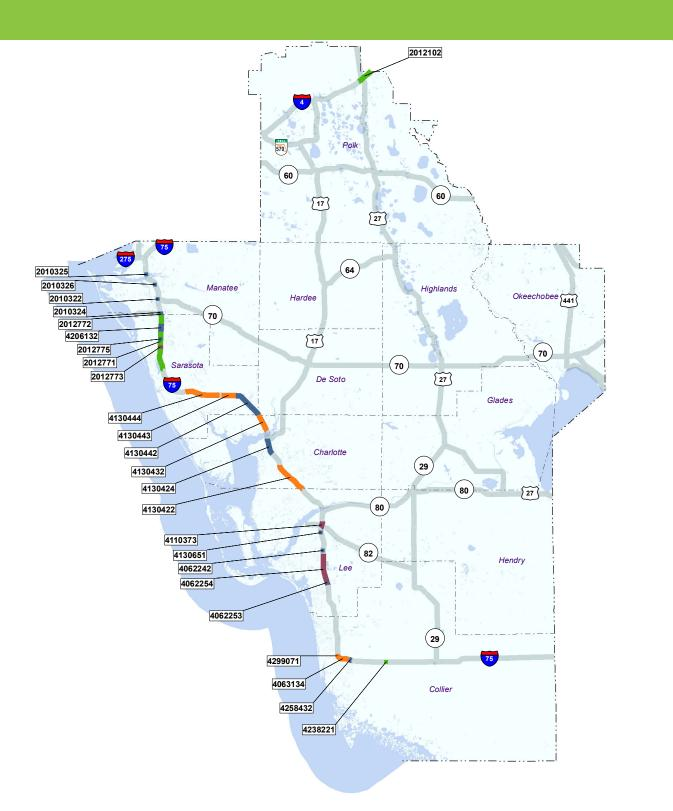
Construction - Phase consists of the physical work performed to build or assemble the infrastructure. Defined by Phase Group 5 (Construction) and Phase Group 6 (Construction Support).



### District 1 SIS Interstate Plan



| MAP ID  | FACILITY  | DESCRIPTION                     | 2014     | 2015     | 2016 | 2017    | 2018 | TOTAL<br>DISTRICT<br>MANAGED | TOTAL<br>STATE<br>MANAGED | total<br>Local<br>Funds | PD&E<br>PE | ROW<br>CON |
|---------|---|---------------------------------|----------|----------|------|---------|------|------------------------------|---------------------------|-------------------------|------------|------------|
| 2012102 | -4 US 27 POLK/OSCEOLA COUNTY LINE                     | Project Development & Environme | \$10     | \$0      | \$0  | \$0     | \$0  | \$10                         | \$0                       |                         | •          |            |
| 2010322 | -75 AT SR 70 INTERCHANGE                              | Modify Interchange              | \$1      | \$960    | \$0  | \$0     | \$0  | \$1                          | \$960                     |                         | •          |            |
|         | -75 AT UNIVERSITY INTERCHANGE                         | Modify Interchange              | \$3      | \$660    | \$0  | \$0     | \$0  | \$663                        | \$0                       |                         | •          |            |
| 2010325 | -75 AT US 301 INTERCHANGE                             | Modify Interchange              | \$3      | \$0      | \$0  | \$0     | \$0  | \$3                          | \$0                       |                         | •          |            |
| 2010326 | -75 AT SR 64  | Modify Interchange              | \$252    | \$0      | \$0  | \$0     | \$0  | \$2                          | \$250                     |                         | •          |            |
| 2012771 | -75 FROM SR 681 TO UNIVERSITY PARKWAY                 | Project Development & Environme | \$2      | \$0      | \$0  | \$0     | \$0  | \$2                          | \$0                       |                         | •          |            |
| 2012772 | -75 AT UNIVERSITY PARKWAY                             | Modify Interchange              | \$1      | \$120    | \$0  | \$0     | \$0  | \$121                        | \$0                       |                         | •          |            |
| 2012773 | -75 AT SR 72  | Modify Interchange              | \$8,000  | \$0      | \$0  | \$6,427 | \$0  | \$14,427                     | \$0                       |                         | •          | •          |
| 2012775 | -75 AT BEE RIDGE ROAD                                 | Modify Interchange              | \$249    | \$0      | \$0  | \$0     | \$0  | \$249                        | \$0                       |                         | •          |            |
| 4062242 | -75 AT DANIELS PARKWAY INTERCHANGE                    | Modify Interchange              | \$6      | \$0      | \$0  | \$0     | \$0  | \$0                          | \$6                       |                         | •          |            |
| 4062253 | -75 AT CORKSCREW INTERCHANGE                          | Modify Interchange              | \$89     | \$0      | \$0  | \$0     | \$0  | \$0                          | \$89                      |                         | •          |            |
| 4062254 | -75 FROM S OF CORKSCREW ROAD TO S OF DANIELS PARKWAY  | Add 2 Lanes to build 6 Lanes    | \$1,251  | \$0      | \$0  | \$0     | \$0  | \$1                          | \$1,250                   |                         |            | •          |
| 4063134 | -75 FROM N OF SR 951 TO N OF GOLDEN GATE              | Add 2 Lanes to build 6 Lanes    | \$47     | \$29,265 | \$0  | \$0     | \$0  | \$854                        | \$28,457                  |                         | •          | •          |
| 4110373 | -75 FROM S OF SR 82 TO S OF LUCKETT ROAD              | Right Of Way                    | \$271    | \$0      | \$0  | \$0     | \$0  | \$0                          | \$271                     |                         |            | •          |
| 4130424 | -75 FROM S OF N JONES LOOP TO N OF US 17              | Add 2 Lanes to build 6 Lanes    | \$44     | \$0      | \$0  | \$0     | \$0  | \$44                         | \$0                       |                         | •          |            |
| 4130432 | -75 FROM S OF HARBORVIEW ROAD TO NORTH OF KINGS HWY   | Add 2 Lanes to build 6 Lanes    | \$691    | \$30,085 | \$0  | \$0     | \$0  | \$619                        | \$30,157                  |                         | •          | •          |
| 4130443 | -75 FROM S OF TOLEDO BLADE TO N OF SUMTER BLVD        | Add 2 Lanes to build 6 Lanes    | \$1,225  | \$22,411 | \$0  | \$0     | \$0  | \$566                        | \$23,070                  |                         | •          | •          |
| 4130444 | -75 FROM N OF SUMTER BLVD TO N OF RIVER ROAD (CR 777) | Add 2 Lanes to build 6 Lanes    | \$2,330  | \$0      | \$0  | \$0     | \$0  | \$198                        | \$2,132                   |                         | •          | •          |
| 4130651 | -75 AT SR 884 (COLONIAL BLVD) INTERCHANGE             | Modify Interchange              | \$744    | \$0      | \$0  | \$0     | \$0  | \$0                          | \$744                     |                         | •          |            |
| 4206132 | -75 AT FRUITVILLE ROAD/CR 780                         | Modify Interchange              | \$5,509  | \$0      | \$0  | \$0     | \$0  | \$259                        | \$5,250                   |                         | •          |            |
| 4258432 | -75 AT SR 951   | Modify Interchange              | \$246    | \$5,575  | \$0  | \$0     | \$0  | \$5,821                      | \$0                       |                         | •          |            |
| 4130442 | -75 FROM CHARLOTTE/SARASOTA C/L TO S OF TOLEDO BLADE  | Add 2 Lanes to build 6 Lanes    | \$31     | \$0      | \$0  | \$0     | \$0  | \$31                         | \$0                       |                         | •          |            |
| 4130422 | -75 FROM LEE C/L TO TUCKERS GRADE                     | Add 2 Lanes to build 6 Lanes    | \$35,644 | \$0      | \$0  | \$0     | \$0  | \$703                        | \$34,941                  |                         | •          | •          |
| 4238221 | -75 (SR 93) AT EVERGLADES BOULEVARD INTERCHANGE       | New Interchange                 | \$146    | \$0      | \$0  | \$0     | \$0  | \$146                        | \$0                       |                         | •          |            |
| 4299071 | -75 (SR 93) AT GOLDEN GATE PARKWAY                    | Modify Interchange              | \$1,591  | \$0      | \$0  | \$0     | \$0  | \$1,591                      | \$0                       |                         |            | •          |
|         |   | ANNUAL TOTALS                   | \$58,386 | \$89,076 | \$0  | \$6,427 | \$0  | \$26,311                     | \$127,577                 |                         |            |            |







## District 1 SIS Non-Interstate Plan

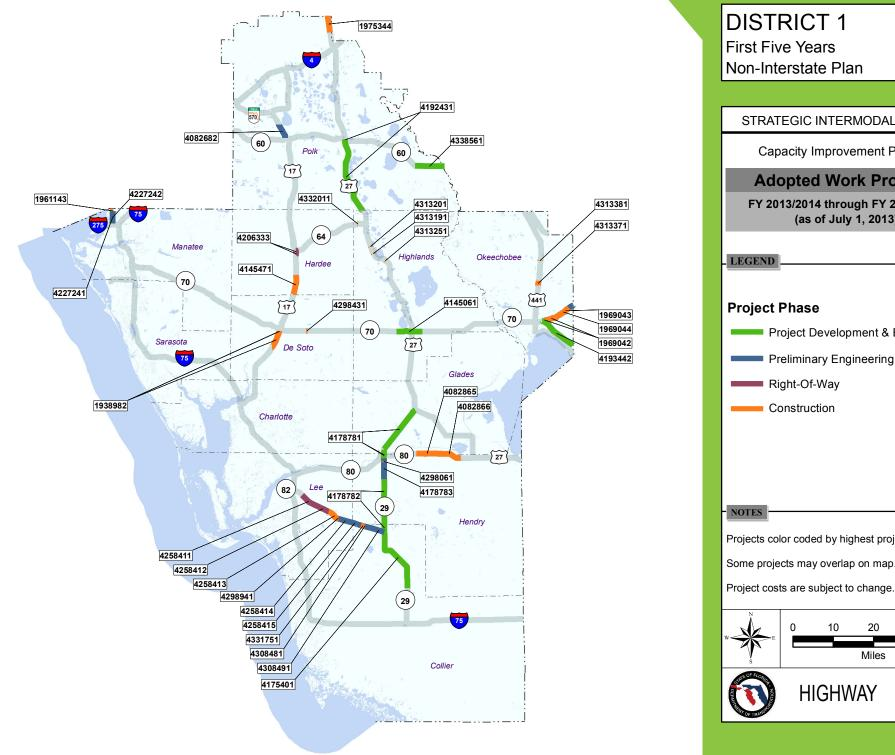


| MAP ID  | FACILITY   | DESCRIPTION                     | 2014     | 2015     | 2016     | 2017     | 2018     | TOTAL<br>DISTRICT<br>MANAGED | TOTAL<br>STATE<br>MANAGED | TOTAL<br>LOCAL<br>FUNDS | PD&E | PE  | CON |
|---------|--|---------------------------------|----------|----------|----------|----------|----------|------------------------------|---------------------------|-------------------------|------|-----|-----|
| 4227241 | PORT MANATEE CONNECTOR FROM US 41 TO I-75                          | Project Development & Environme | \$1      | \$0      | \$0      | \$0      | \$0      | \$1                          | \$0                       |                         | •    |     |     |
| 4227242 | PORT MANATEE CONNECT OR FROM US 41 TO I-75                         | Preliminary Engineering         | \$10     | \$4,000  | \$0      | \$0      | \$0      | \$0                          | \$4,010                   |                         |      | •   |     |
| 4175401 | SR 29 FROM OIL WELL ROAD TO SR 82                                  | Project Development & Environme | \$55     | \$0      | \$0      | \$0      | \$0      | \$55                         | \$0                       |                         | •    |     |     |
| 4178781 | SR 29 FROM CR 80-A TO US 27  | Project Development & Environme | \$4      | \$0      | \$0      | \$0      | \$0      | \$4                          | \$0                       |                         | •    |     |     |
| 4178782 | SR 29 FROM SR 82 TO CR 80-A  | Project Development & Environme | \$18     | \$0      | \$0      | \$0      | \$0      | \$18                         | \$0                       |                         | •    |     |     |
| 4178783 | SR 29 FROM SPENCER TO N OF COWBOY WAY                              | Add 2 Lanes to build 4 Lanes    | \$1      | \$90     | \$0      | \$0      | \$0      | \$91                         | \$0                       |                         |      | •   |     |
| 4298061 | SR 29 AT S INDUSTRIAL LOOP RD                                      | Add Turn Lane                   | \$64     | \$0      | \$0      | \$0      | \$0      | \$64                         | \$0                       |                         |      | •   | •   |
| 1961143 | SR 45 (US 41/TAMIAMI TRAIL) AT PINEY POINT RD (PORT MANATEE)       | WIDEN/RESURFACE EXIST LAN       | \$44     | \$7,428  | \$0      | \$0      | \$0      | \$7,428                      | \$44                      |                         |      | •   | •   |
| 4338561 | SR 60/CR 630 KISSIMMEE RIVER BRIDGE                                | Project Development & Environme | \$298    | \$0      | \$0      | \$0      | \$0      | \$298                        | \$0                       |                         | •    |     |     |
| 4332011 | SR 64 AT NORTH OLIVIA DRIVE  | Add Turn Lane                   | \$0      | \$0      | \$0      | \$83     | \$372    | \$455                        | \$0                       |                         |      | •   | •   |
| 1969042 | SR 70 FROM NE 34TH AVENUE TO NE 80TH AVENUE                        | Add 2 Lanes to build 4 Lanes    | \$33,733 | \$907    | \$0      | \$0      | \$0      | \$1,434                      | \$31,933                  | \$1,273                 |      | • • | •   |
| 1969043 | SR 70 FROM NE 80TH AVENUE TO ST. LUCIE COUNTY LINE                 | Add 2 Lanes to build 4 Lanes    | \$2      | \$0      | \$0      | \$0      | \$0      | \$2                          | \$0                       |                         |      | •   |     |
| 1969044 | SR 70 FROM NE 80TH AVENUE TO BERMAN ROAD                           | Add 2 Lanes to build 4 Lanes    | \$14,695 | \$0      | \$0      | \$0      | \$0      | \$0                          | \$14,195                  | \$500                   |      | •   | •   |
| 4145061 | SR 70 FROM JEFFERSON AVENUE TO CR 29                               | Project Development & Environme | \$0      | \$1,700  | \$0      | \$0      | \$0      | \$1,700                      | \$0                       |                         | •    |     |     |
| 4298431 | SR 70 AT CR 760  | Add Turn Lane                   | \$3      | \$492    | \$0      | \$0      | \$0      | \$496                        | \$0                       |                         |      | •   | •   |
| 4193442 | SR 710 FROM US 441 TO MARTIN COUNTY LINE                           | Project Development & Environme | \$1      | \$0      | \$0      | \$0      | \$0      | \$1                          | \$0                       |                         | •    |     |     |
| 4082865 | SR 80 FROM DALTON LANE TO INDIAN HILLS DRIVE                       | Add 2 Lanes to build 4 Lanes    | \$3,233  | \$1,173  | \$250    | \$25,385 | \$0      | \$3,390                      | \$26,650                  |                         |      | • • | •   |
| 4082866 | SR 80 FROM INDIAN HILLS DRIVE TO CR 833                            | Add 2 Lanes to build 4 Lanes    | \$189    | \$3,939  | \$707    | \$29,164 | \$0      | \$5,250                      | \$28,748                  |                         |      | • • | •   |
| 4258411 | SR 82 FROM CR 884 (LEE BLVD) TO SHAWNEE ROAD                       | Add 4 Lanes to build 6 Lanes    | \$2,894  | \$3,539  | \$0      | \$0      | \$0      | \$6,433                      | \$0                       |                         |      | • • | •   |
| 4258412 | SR 82 FROM SHAWNEE ROAD TO ALABAMA ROAD S                          | Add 4 Lanes to build 6 Lanes    | \$710    | \$0      | \$0      | \$2,645  | \$0      | \$791                        | \$2,564                   |                         |      | • • | •   |
| 4258413 | SR 82 FROM ALABAMA ROAD S TO HOMESTEAD ROAD S                      | Add 4 Lanes to build 6 Lanes    | \$748    | \$0      | \$2,938  | \$0      | \$37,428 | \$41,114                     | \$0                       |                         |      | •   | • • |
| 4258414 | SR 82 FROM HOMESTEAD ROAD S TO HENDRY C/L                          | Add 2 Lanes to build 4 Lanes    | \$387    | \$0      | \$0      | \$0      | \$0      | \$387                        | \$0                       |                         |      | •   | -   |
|         | SR 82 FROM LEE C/L TO COLLIER C/L                                  | Add 2 Lanes to build 4 Lanes    | \$327    | \$0      | \$0      | \$0      | \$0      | \$327                        | \$0                       |                         |      | •   | -   |
|         | SR 82 FROM HENDRY COUNTY LINE TO GATOR SLOUGH LANE                 | Add 2 Lanes to build 4 Lanes    | \$543    | \$0      | \$35     | \$0      | \$0      | \$578                        | \$0                       |                         |      | •   | -   |
| 4308491 | SR 82 FROM GATOR SLOUGH LANE TO SR 29                              | Add 2 Lanes to build 4 Lanes    | \$19     | \$0      | \$15     | \$0      | \$0      | \$34                         | \$0                       |                         |      | •   |     |
| 4298941 | SR 82 (IMMOKALEE RD) AT HOMESTEAD ROAD                             | Add Turn Lane                   | \$97     | \$0      | \$842    | \$0      | \$0      | \$939                        | \$0                       |                         |      | •   | •   |
| 4331751 | SR 82 (IMMOKALEE RD) AT CR 850 (CORKSCREW RD)                      | Add Turn Lane                   | \$0      | \$0      | \$72     | \$906    | \$0      | \$906                        | \$0                       | \$72                    |      | •   | •   |
|         | US 17 FROM CR 760A (NOCATEE) TO HEARD STREET                       | Add 2 Lanes to build 4 Lanes    | \$12,109 | \$31,270 | \$0      | \$0      | \$0      | \$16,582                     | \$26,797                  |                         |      | •   | •   |
|         | US 17 FROM DESOTO C/L TO CR 634 (SWEETWATER RD)                    | Add 2 Lanes to build 4 Lanes    | \$3,605  | \$2,270  | \$25,375 | \$0      | \$0      | \$31,250                     | \$0                       |                         |      | •   | • • |
| 4206333 | US 17 FROM S OF WEST 9TH STREET TO N OF WEST 3RD STREET(ZOLFO SPRI | Add 2 Lanes to build 6 Lanes    | \$2,430  | \$1,344  | \$0      | \$0      | \$0      | \$3,773                      | \$0                       |                         |      | •   |     |
| 1975344 | US 27 FROM BARRY ROAD TO LAKE COUNTY LINE                          | Add 2 Lanes to build 6 Lanes    | \$40     | \$0      | \$0      | \$0      | \$0      | \$40                         | \$0                       |                         |      |     | •   |
| 4192431 | US 27 FROM HIGHLANDS C/L TO N OF SR 60                             | Project Development & Environme | \$1      | \$0      | \$0      | \$0      | \$0      | \$1                          | \$0                       |                         | •    |     | -   |
|         | US 27 AT VICKI DRIVE   | Add Turn Lane                   | \$0      | \$94     | \$335    | \$0      | \$0      | \$429                        | \$0                       |                         |      | •   | •   |
|         | US 27 AT SEBRING PARKWAY   | Add Turn Lane                   | \$0      | \$89     | \$0      | \$328    | \$0      | \$418                        | \$0                       |                         |      | •   | •   |
|         | US 27 AT S HIGHLANDS AVE   | Add Turn Lane                   | \$0      | \$86     | \$0      | \$268    | \$0      | \$354                        | \$0                       |                         |      | •   | •   |
|         | US 441 AT NW 144TH STREET  | Add Turn Lane                   | \$0      | \$0      | \$0      | \$150    | \$686    | \$836                        | \$0                       |                         |      | •   | •   |
|         | US 441 AT CR 724 (240TH STREET)                                    | Add Turn Lane                   | \$0      | \$0      | \$0      | \$103    | \$507    | \$610                        | \$0                       |                         |      | •   | •   |
|         | US 98 FROM SR 60 TO CR 540A  | Add 2 Lanes to build 6 Lanes    | \$1      | \$0      | \$0      | \$0      | \$0      | \$1                          | \$0                       |                         |      | •   | -   |
|         |  | ANNUAL TOTALS                   | \$76.262 | \$58,421 | \$30,569 | \$59.032 | \$38,993 | \$126,490                    | \$134.941                 | \$1,845                 |      |     |     |

#### All Values in Thousands of "As Programmed" Dollars

PD&E - Project Development & Environmental; PE - Preliminary Engineering;

#### ROW - Right-of-Way; CON - Construction & Support (may Include Grants)



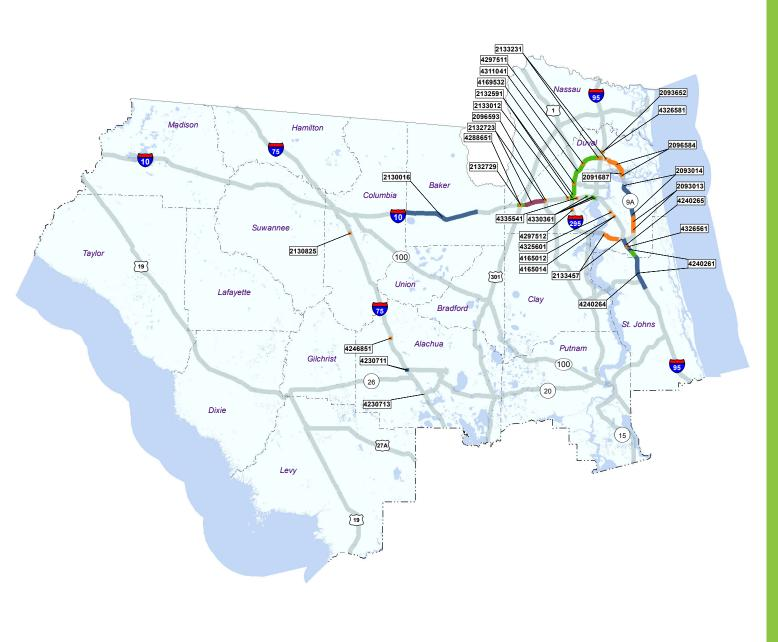





### District 2 SIS Interstate Plan



| MAP ID  | FACILITY   | DESCRIPTION                     | 2014      | 2015      | 2016      | 2017      | 2018  | TOTAL<br>DISTRICT<br>MANAGED | TOTAL<br>STATE<br>MANAGED | TOTAL<br>Local<br>Funds | PD&E<br>Pr | PE<br>ROW | CON |
|---------|--|---------------------------------|-----------|-----------|-----------|-----------|-------|------------------------------|---------------------------|-------------------------|------------|-----------|-----|
| 4335541 | I-10 AT I-295 OPERATIONAL IMPROVEMENT                                | Modify Interchange              | \$5,906   | \$0       | \$0       | \$0       | \$0   | \$5,906                      | \$0                       |                         |            |           | •   |
| 2096593 | I-10 (SR 8) INTERCHANGE AT SR 10 (US 90) AND SR 23                   | Modify Interchange              | \$8,102   | \$47,957  | \$0       | \$0       | \$0   | \$1,275                      | \$54,784                  |                         | • •        | •         | •   |
| 2130016 | I-10 (SR 8) FROM COLUMBIA C/L TO CR 125 (EXPRESS LANES)              | Add 2 Lanes to build 6 Lanes    | \$0       | \$0       | \$0       | \$0       | \$1   | \$1                          | \$0                       |                         | (          | •         |     |
| 2132723 | I-10 (SR 8) FROM US 301 TO SR 23 (BFCR) 6-LANING                     | Add 2 Lanes to build 6 Lanes    | \$3       | \$72      | \$4,263   | \$0       | \$0   | \$25                         | \$4,313                   |                         | (          | • •       | ,   |
| 2132729 | I-10 (SR 8) @ SR 200 (US301) OPERATIONAL IMPROVEMENTS                | Modify Interchange              | \$2       | \$0       | \$0       | \$0       | \$0   | \$2                          | \$0                       |                         | •          |           |     |
| 2133012 | I-10 (SR 8) @ MARIETTA INTERCHANGE (HAMMOND BLVD)                    | Modify Interchange              | \$2,625   | \$106     | \$0       | \$0       | \$0   | \$1,047                      | \$1,684                   |                         | (          | • •       |     |
| 4288651 | I-10 (SR 8) AT SR 200 (US 301) RAMP MODIFICATIONS                    | Modify Interchange              | \$2,823   | \$4,726   | \$83,553  | \$724     | \$390 | \$4,328                      | \$87,888                  |                         | •          | • •       |     |
| 2091687 | I-295 (SR 9A) @ HECKSCHER DR INTERCHNGE NEW BERLIN ACCESS            | Modify Interchange              | \$1,263   | \$0       | \$0       | \$0       | \$0   | \$1,263                      | \$0                       |                         | • •        | • •       | •   |
| 2093013 | I-295 (SR 9A) FROM SR202 JTB BLVD TO SR 9B (MANAGED LANES)           | Add 2 Lanes to build 6 Lanes    | \$55      | \$51,111  | \$819     | \$115     | \$347 | \$2,262                      | \$49,896                  | \$288                   | • •        | • •       | •   |
| 2093014 | I-295 (SR 9A) FROM SOUTHSIDE CONNECTOR TO SR 202 JTB                 | Add 2 Lanes to build 6 Lanes    | \$43      | \$50      | \$50      | \$50      | \$0   | \$193                        | \$0                       |                         | • •        | •         |     |
| 2096584 | I-295 (SR 9A) FROM I-95 INTERCHANGE TO DAMES POINT BRIDGE            | Add 2 Lanes to build 6 Lanes    | \$7,315   | \$250     | \$2,100   | \$126,170 | \$0   | \$3,229                      | \$129,716                 | \$2,890                 | • •        | • •       | •   |
| 2133457 | I-295 (SR 9A) FROM BUCKMAN BRIDGE TO I-95 MANAGED LANES              | Managed Lanes                   | \$100,238 | \$3,338   | \$317     | \$0       | \$0   | \$10,067                     | \$93,249                  | \$576                   | • •        | • •       | •   |
| 4169532 | I-295 (SR 9A) AT PRITCHARD ROAD OPERATIONAL IMPROVEMENT              | Modify Interchange              | \$4,117   | \$42      | \$43      | \$0       | \$0   | \$133                        | \$3,839                   | \$230                   | • •        | •         | •   |
| 4297511 | I-295 (SR 9A) AT SR 104 (DUNN AVE)                                   | Modify Interchange              | \$2,057   | \$26      | \$27      | \$0       | \$0   | \$2,110                      | \$0                       |                         | (          | •         | •   |
| 4297512 | I-295 (SR 9A) AT SR 208 (WILSON BLVD)                                | Modify Interchange              | \$4,266   | \$34      | \$35      | \$0       | \$0   | \$3,760                      | \$0                       | \$576                   | (          | •         | •   |
| 4311041 | I-295 (SR 9A) FROM I-10 TO I-95 NORTH                                | Project Development & Environme | \$0       | \$825     | \$0       | \$0       | \$0   | \$825                        | \$0                       |                         | •          |           |     |
| 2132591 | I-295 (SR 9A) AUX LN FROM NORTH OF I-10 (SR 8) TO N. OF COMMONWEALTH | Add 2 Lanes to build 6 Lanes    | \$15,589  | \$122     | \$126     | \$0       | \$0   | \$13,991                     | \$1,846                   |                         | (          | • •       |     |
| 2130825 | I-75 (SR 93) INTCHG AT US 90 OPERATIONAL IMPROVEMENTS                | Modify Interchange              | \$2,647   | \$23      | \$23      | \$0       | \$0   | \$70                         | \$2,623                   |                         | •          | •         | •   |
| 4230711 | I-75 (SR 93) AT SR 222 (39TH AVENUE)                                 | Modify Interchange              | \$17      | \$0       | \$0       | \$0       | \$0   | \$17                         | \$0                       |                         | • •        | •         |     |
| 4230713 | I-75 (SR 93) AT SR 121   | Modify Interchange              | \$151     | \$0       | \$501     | \$1       | \$0   | \$653                        | \$0                       |                         | • •        | •         |     |
| 4246851 | I-75 (SR 93) AT US 441 OPERATIONAL IMPROVEMENTS                      | Modify Interchange              | \$1,316   | \$108     | \$0       | \$0       | \$0   | \$298                        | \$1,049                   | \$77                    |            | •         |     |
| 4240261 | I-95 FROM INT'L GOLF PARKWAY TO I-295                                | Add 2 Lanes to build 8 Lanes    | \$4       | \$0       | \$0       | \$0       | \$0   | \$4                          | \$0                       |                         | •          |           |     |
| 2093652 | I-95 (SR 9) AT AIRPORT ROAD(SR 102) ACCESS TO JIA - FLYOVER          | Project Development & Environme | \$580     | \$0       | \$0       | \$0       | \$0   | \$580                        | \$0                       |                         | •          |           |     |
| 2133231 | I-95 (SR 9) AT NORTH I-295 INTERCHANGE                               | Modify Interchange              | \$851     | \$7,723   | \$159,249 | \$0       | \$0   | \$1,655                      | \$166,168                 |                         | (          | • •       |     |
| 4240264 | I-95 (SR 9) FROM INT'L GOLF PARKWAY TO DUVAL COUNTY LINE             | Add 2 Lanes to build 8 Lanes    | \$25      | \$0       | \$0       | \$0       | \$0   | \$25                         | \$0                       |                         | (          | •         |     |
| 4240265 | I-95 (SR 9) FROM DUVAL COUNTY LINE TO I-295 (SR 9A)                  | Add 2 Lanes to build 8 Lanes    | \$27      | \$0       | \$5       | \$0       | \$0   | \$27                         | \$0                       | \$5                     | (          | •         |     |
| 4326561 | I-95 (SR 9) FR S OLD ST. AUG INTERCH TO N OLD ST. AUG INTERCH.       | Modify Interchange              | \$178     | \$0       | \$1,112   | \$0       | \$0   | \$1,058                      | \$0                       | \$231                   | (          | •         | •   |
| 4326581 | I-95 (SR 9) FR NB I-95 TO E SR 102 OFF RAMP TO N I-95 ON RAMP        | Modify Interchange              | \$43      | \$0       | \$345     | \$0       | \$0   | \$158                        | \$0                       | \$231                   | (          | •         | •   |
| 4330361 | I-95 AUX LANE SAN MARCO RAMP PARK STREET OVERPASS                    | Modify Interchange              | \$506     | \$5       | \$0       | \$0       | \$0   | \$511                        | \$0                       |                         | •          |           |     |
| 4165012 | I-95 INTERCHANGE @ SR 202 / JT BUTLER BLVD                           | Modify Interchange              | \$495     | \$0       | \$0       | \$0       | \$0   | \$495                        | \$0                       |                         | (          | • •       | ,   |
| 4165014 | I-95 INTERCHANGE @ SR 202 / JT BUTLER BLVD OPERATIONAL IMPROVEMENT   | Modify Interchange              | \$79,298  | \$0       | \$0       | \$0       | \$0   | \$714                        | \$78,584                  |                         | • •        | •         | •   |
| 4325601 | I-95 NB OFF RAMP AT BOWDEN ROAD                                      | Modify Interchange              | \$39      | \$0       | \$0       | \$0       | \$0   | \$39                         | \$0                       |                         | (          | •         | •   |
|         |  | ANNUAL TOTALS                   | \$240,581 | \$116,518 | \$252,568 | \$127,060 | \$738 | \$56,721                     | \$675,639                 | \$5,104                 |            |           |     |

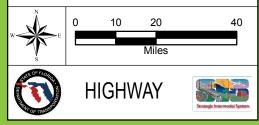




**DISTRICT 2** 

Some projects may overlap on map.

Project costs are subject to change.

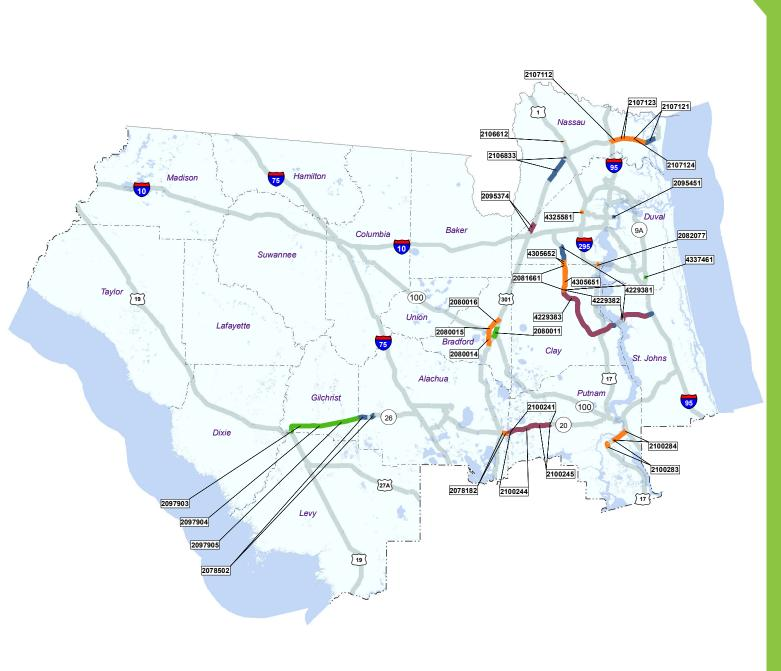





## District 2 SIS Non-Interstate Plan

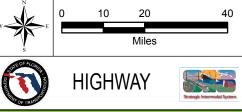


| MAP ID  | FACILITY   | DESCRIPTION                     | 2014      | 2015     | 2016      | 2017     | 2018      | TOTAL<br>DISTRICT<br>MANAGED | TOTAL<br>STATE<br>MANAGED | TOTAL<br>Local<br>Funds | PD&E | PE | ROW | CON |
|---------|--|---------------------------------|-----------|----------|-----------|----------|-----------|------------------------------|---------------------------|-------------------------|------|----|-----|-----|
| 4229381 | FC OUTER BELTWAY FROM I-95 TO I-10                                   | New Road                        | \$2,018   | \$0      | \$0       | \$0      | \$0       | \$1,411                      | \$608                     |                         |      | •  |     |     |
| 4229382 | FC OUTER BELTWAY FROM I-95 (SR 9) TO SR 15 (US17)                    | New Road                        | \$11,157  | \$425    | \$855     | \$5,276  | \$51,376  | \$18,909                     | \$50,180                  |                         |      |    | •   |     |
| 4229383 | FC OUTER BELTWAY FROM SR 15 (US 17) TO SR 21                         | New Road                        | \$41,765  | \$10,992 | \$1,436   | \$19,726 | \$114,157 | \$57,319                     | \$130,758                 |                         |      |    | •   |     |
| 4325581 | PRITCHARD ROAD AT SPORTSMAN CLUB ROAD                                | Modify Interchange              | \$34      | \$0      | \$0       | \$0      | \$0       | \$34                         | \$0                       |                         |      |    |     | •   |
| 2095451 | SR 115(MARTIN LUTHER KING JR PKWY)/21ST ST (TALLEYRAND AVENUE)       | Modify Interchange              | \$2       | \$0      | \$0       | \$0      | \$0       | \$2                          | \$0                       |                         |      | •  |     |     |
| 2100283 | SR 15 ( US 17 ) FROM CR 309 IN SATSUMA TO W.OF DUNN CREEK BRIDGE     | Add 2 Lanes to build 4 Lanes    | \$222     | \$17,690 | \$3,541   | \$0      | \$0       | \$21,303                     | \$0                       | \$150                   |      | •  |     | •   |
| 2106612 | SR 15 (US 1) AT 3.5 MI.N. OF CALLAHAN                                | Add Turn Lane                   | \$41      | \$0      | \$0       | \$0      | \$0       | \$41                         | \$0                       |                         |      | •  |     | •   |
| 2082077 | SR 15 (US 17) FROM WELLS ROAD TO DUVAL CO. LINE                      | Add Turn Lane                   | \$2,870   | \$0      | \$0       | \$0      | \$0       | \$336                        | \$0                       | \$2,534                 |      | •  | •   | •   |
| 2100284 | SR 15 (US 17) FROM W .DUNN CREEK BRIDGE TO N. BOUNDARY RD IN SAN MAT | Add 2 Lanes to build 4 Lanes    | \$2,776   | \$0      | \$0       | \$0      | \$0       | \$2,001                      | \$775                     |                         |      | •  |     | •   |
| 2078182 | SR 20 FROM EAST OF US 301 TO PUTNAM C/L                              | Add 2 Lanes to build 4 Lanes    | \$287     | \$1,631  | \$16,709  | \$28     | \$205     | \$17,360                     | \$0                       | \$1,500                 |      | •  | •   | •   |
| 2100241 | SR 20 FROM ALACHUA C/L TO CR 315 IN INTERLACHEN                      | Add 2 Lanes to build 4 Lanes    | \$9       | \$0      | \$0       | \$0      | \$0       | \$9                          | \$0                       |                         | •    |    |     |     |
|         | SR 20 FROM ALACHUA C/L TO SW 56TH AVENUE                             | Add 2 Lanes to build 4 Lanes    | \$32      | \$2,898  | \$6,173   | \$13,085 | \$346     | \$1,714                      | \$20,819                  |                         |      | •  | •   |     |
| 2100245 | SR 20 FROM SW 56TH AVENUE TO CR 315 IN INTERLACHEN                   | Add 2 Lanes to build 4 Lanes    | \$322     | \$1,808  | \$7,393   | \$4,931  | \$0       | \$999                        | \$13,455                  |                         |      | •  | •   |     |
| 2107112 | SR 200 (A1A) FROM I-95 TO W.OF STILL QUARTERS RD                     | Add 2 Lanes to build 6 Lanes    | \$2,921   | \$1,793  | \$575     | \$36,286 | \$509     | \$5,842                      | \$33,241                  | \$3,000                 |      | •  | •   | •   |
| 2107121 | SR 200 (A1A) FROM US 17 TO CR 107                                    | Add 2 Lanes to build 6 Lanes    | \$638     | \$0      | \$0       | \$0      | \$0       | \$638                        | \$0                       |                         |      | •  |     |     |
| 2107124 | SR 200 (A1A) FROM WEST OF RUBIN RD TO EAST OF CR107/SCOTT RD         | Add 2 Lanes to build 6 Lanes    | \$5,408   | \$5,467  | \$33,074  | \$3,557  | \$540     | \$24,516                     | \$20,530                  | \$3,000                 |      |    | •   | •   |
|         | SR 200 (A1A) FROM W.OF STILL QUARTERS ROAD TO WEST OF RUBIN LANE     | Add 2 Lanes to build 6 Lanes    | \$28,366  | \$2,347  | \$140     | \$0      | \$0       | \$27,218                     | \$0                       | \$3,635                 |      | •  | •   | •   |
| 2080011 | SR 200 (US 301) FROM S. CITY LIMITS TO N. CITY LIMITS                | Project Development & Environme | \$10      | \$0      | \$0       | \$0      | \$0       | \$10                         | \$0                       |                         | •    |    |     |     |
|         | SR 200 (US 301) FROM SR 200 (US301) TO SR 100 (STARKE BYPASS)        | New Road                        | \$13,392  | \$9,668  | \$46,971  | \$0      | \$0       | \$27,337                     | \$42,694                  |                         |      | •  | •   | •   |
| 2080015 | SR 200 (US 301) FROM SR 100 TO SR 16 (BYPASS)                        | New Road                        | \$6,691   | \$6,605  | \$28,984  | \$0      | \$0       | \$15,060                     | \$27,220                  |                         |      | •  | •   | •   |
| 2080016 | SR 200 (US 301) FROM SR 16 TO SR 200(US301) BYPASS                   | New Road                        | \$7,519   | \$6,066  | \$28,135  | \$0      | \$0       | \$13,902                     | \$27,819                  |                         |      | •  | •   | •   |
| 2106833 | SR 200 (US 301) FROM N OF THOMAS CREEK TO S OF CALLAHAN              | Add 2 Lanes to build 4 Lanes    | \$1       | \$0      | \$0       | \$0      | \$0       | \$1                          | \$0                       |                         |      | •  |     |     |
| 2095374 | SR 200 (US301) FROM SOUTH OF BALDWIN TO NO.OF BALDWIN (BYPASS)       | New Road                        | \$1,704   | \$2,767  | \$1,197   | \$1,189  | \$3,720   | \$10,577                     | \$0                       |                         | •    | •  | •   |     |
| 4305651 | SR 23 FR: SR 21 (BLANDING BLVD) TO: DUVAL C/L                        | New Road                        | \$72,458  | \$159    | \$164     | \$0      | \$0       | \$72,781                     | \$0                       |                         |      |    |     | •   |
| 4305652 | SR 23 FR: CLAY C/L TO: N. ARGYLE FOREST BLVD                         | New Road                        | \$25,509  | \$159    | \$164     | \$0      | \$0       | \$25,832                     | \$0                       |                         |      |    |     | •   |
| 2081661 | SR 23/BFCR SR 21 DUVAL CO. LINE                                      | New Road                        | \$12      | \$0      | \$0       | \$0      | \$0       | \$12                         | \$0                       |                         |      |    | •   |     |
| 2097904 | SR 26 FROM W. OF TRENTON TO E. OF TRENTON                            | Add 2 Lanes to build 4 Lanes    | \$0       | \$0      | \$0       | \$0      | \$202     | \$202                        | \$0                       |                         | •    |    |     |     |
| 2097905 | SR 26 FROM E. OF TRENTON TO ALACHUA C/L                              | Add 2 Lanes to build 4 Lanes    | \$0       | \$0      | \$0       | \$0      | \$202     | \$202                        | \$0                       |                         | •    |    |     |     |
| 2097903 | SR 26 FROM US 19(FANNING SPRINGS) TO W. OF TRENTON                   | Add 2 Lanes to build 4 Lanes    | \$0       | \$0      | \$0       | \$0      | \$202     | \$202                        | \$0                       |                         | •    |    |     |     |
| 2078502 | SR 26 CORRIDOR FROM GILCHRIST C/L TO CR 26A E OF NEWBERRY            | New Road                        | \$800     | \$0      | \$0       | \$0      | \$100     | \$900                        | \$0                       |                         | •    | •  |     |     |
| 4337461 | SR 9B (DAVIS INTCHG) FR: N OF 9B/US 1 INTCHG TO S OF 9A/9B INTCHG    | Modify Interchange              | \$7       | \$0      | \$0       | \$0      | \$0       | \$7                          | \$0                       |                         | •    |    |     |     |
|         |  | ANNUAL TOTALS                   | \$226,971 | \$70,475 | \$175,511 | \$84,078 | \$171,559 | \$346,677                    | \$368,099                 | \$13,819                |      |    |     |     |





**DISTRICT 2** 





# **District 3 SIS Interstate Plan**

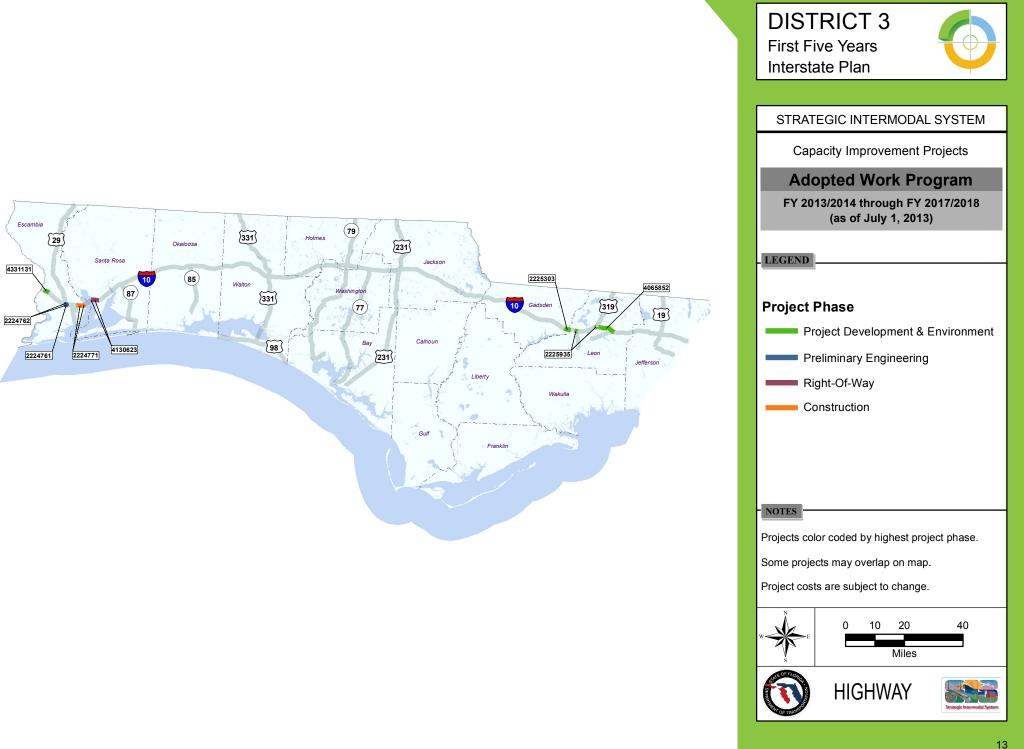


| MAP ID  | FACILITY   | DESCRIPTION                     | 2014     | 2015 | 2016    | 2017 | 2018 | TOTAL<br>DISTRICT<br>MANAGED | TOTAL<br>STATE<br>MANAGED | TOTAL<br>Local<br>Funds | PD&E<br>PF | ROW      | CON |
|---------|--|---------------------------------|----------|------|---------|------|------|------------------------------|---------------------------|-------------------------|------------|----------|-----|
| 2224761 | SR 8 (I-10) @ SR 95 (US 29) INTERCHANGE                        | Modify Interchange              | \$1      | \$0  | \$0     | \$0  | \$0  | \$1                          | \$0                       |                         | •          | <i>i</i> |     |
| 2224762 | SR 8 (I-10) @ SR 95 (US 29) PH I IMPROVEMENTS                  | Modify Interchange              | \$858    | \$0  | \$0     | \$0  | \$0  | \$858                        | \$0                       |                         | •          | <i>i</i> |     |
| 2224771 | SR 8 (I-10) FROM SR 291 DAVIS HIGHWAY TO SR 10A (US 90) SCENIC | Add 2 Lanes to build 6 Lanes    | \$46,802 | \$0  | \$0     | \$0  | \$0  | \$46,030                     | \$773                     |                         | •          | •        | •   |
| 2225303 | SR 8 (I-10) FROM W OF SR 10 (US 90) TO OCHLOCKONEE RIVER BR.   | Project Development & Environme | \$775    | \$0  | \$0     | \$0  | \$0  | \$775                        | \$0                       |                         | •          |          |     |
| 2225935 | SR 8 (I-10) INTERCHANGE STUDIES AT SR 263 & SR 61 (US319)      | Project Development & Environme | \$2,067  | \$0  | \$0     | \$0  | \$0  | \$2,067                      | \$0                       |                         | •          |          |     |
| 4065852 | SR 8 (I-10) FROM E OF SR 261 CAP CIR TO E SR 10 (US 90) MAHAN  | Add 2 Lanes to build 6 Lanes    | \$1,589  | \$0  | \$0     | \$0  | \$0  | \$1,589                      | \$0                       |                         | •          |          |     |
| 4130623 | SR 8 (I-10) FROM ESCAMBIA BAY BRIDGE TO E SR 281 AVALON BLVD   | Add 2 Lanes to build 6 Lanes    | \$6      | \$0  | \$1,393 | \$0  | \$0  | \$6                          | \$1,393                   |                         | •          | •        |     |
| 4331131 | SR 8 (I-10) AT CR 99 BEULAH ROAD                               | Project Development & Environme | \$19     | \$0  | \$0     | \$0  | \$0  | \$19                         | \$0                       |                         | •          |          |     |
|         |  | ANNUAL TOTALS                   | \$52,117 | \$0  | \$1,393 | \$0  | \$0  | \$51,345                     | \$2,166                   |                         |            |          |     |

All Values in Thousands of "As Programmed" Dollars

PD&E - Project Development & Environmental; PE - Preliminary Engineering;

12



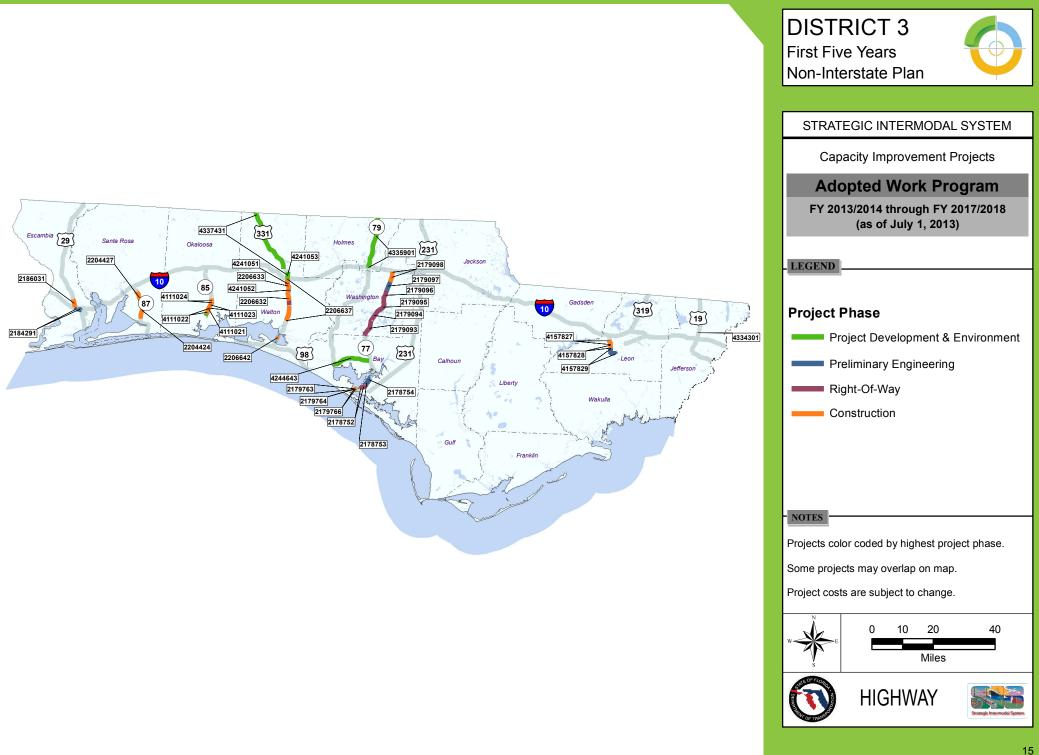


### District 3 SIS Non-Interstate Plan



| MAP ID  | FACILITY   | DESCRIPTION                     | 2014      | 2015      | 2016     | 2017    | 2018    | TOTAL<br>DISTRICT<br>MANAGED | TOTAL<br>STATE<br>MANAGED | TOTAL<br>LOCAL<br>FUNDS | PD&E | PE<br>ROW | CON |
|---------|--|---------------------------------|-----------|-----------|----------|---------|---------|------------------------------|---------------------------|-------------------------|------|-----------|-----|
|         |  | Project Development & Environme | \$6       | \$0       | \$0      | \$0     | \$0     | \$6                          | \$0                       |                         | •    |           |     |
| 4111022 | SR 123 FROM NORTH OF SR 85 SOUTH TO NORTH OF TOMS CREEK              | Right Of Way                    | \$17,559  | \$0       | \$0      | \$0     | \$0     | \$186                        | \$17,373                  |                         |      | • •       |     |
| 4111023 | SR 123 FROM NORTH OF TOMS CREEK TO NORTH OF TURKEY CREEK             | Right Of Way                    | \$21,027  | \$0       | \$0      | \$0     | \$0     | \$189                        | \$20,838                  |                         |      | •         | •   |
| 4111024 | SR 123 FROM N OF TURKEY CREEK TO SR 85 NORTH                         | Add 2 Lanes to build 4 Lanes    | \$14,515  | \$0       | \$0      | \$0     | \$0     | \$14,515                     | \$0                       |                         |      |           | •   |
| 4337431 | SR 187 (US 331) FROM SR 8 (I-10) TO ALABAMA STATE LINE               | Project Development & Environme | \$3,075   | \$0       | \$0      | \$0     | \$0     | \$3,075                      | \$0                       |                         | •    |           |     |
| 4157829 | SR 263 CAPITAL CIR FROM CR2203 SPRINGHILL RD TO SR 371 ORANGE AVENU  | Add 4 Lanes to build 6 Lanes    | \$1       | \$0       | \$0      | \$0     | \$0     | \$1                          | \$0                       |                         |      | •         |     |
| 4157827 | SR 263 CAPITAL CIR. FROM N OF SR 20 TO SOUTH OF SR 10 (US 90)        | Add 4 Lanes to build 8 Lanes    | \$2       | \$0       | \$0      | \$0     | \$0     | \$2                          | \$0                       |                         |      |           | •   |
| 4157828 | SR 263 CAPITAL CIR. FROM N SR 371 ORANGE AVE TO N OF SR 20 B-TOWN HW | Add 4 Lanes to build 8 Lanes    | \$1       | \$0       | \$0      | \$0     | \$0     | \$1                          | \$0                       |                         |      |           | •   |
| 2179763 | SR 30 (US 98) @ SR 368 23RD STREET INTERSECTION PHASE I              | New Interchange                 | \$6,907   | \$57,669  | \$0      | \$0     | \$0     | \$221                        | \$64,355                  |                         |      | •         | •   |
| 2179764 | SR 30 (US 98) @ SR 368 23RD STREET INTERSECTION PHASE II             | Add 2 Lanes to build 6 Lanes    | \$39      | \$38,012  | \$0      | \$0     | \$0     | \$39                         | \$38,012                  |                         |      | •         | •   |
| 2179766 | SR 30 (US 98) FROM E END OF HATHAWAY BR TO SR 368 23RD ST            | Add 2 Lanes to build 6 Lanes    | \$2,003   | \$0       | \$0      | \$0     | \$0     | \$2,003                      | \$0                       |                         |      | •         |     |
| 2178752 | SR 390 ST ANDREWS FROM SR 368 23RD ST TO E OF CR 2312 BALDWIN        | Preliminary Engineering         | \$1       | \$0       | \$0      | \$0     | \$0     | \$1                          | \$0                       |                         |      | •         |     |
| 2178753 | SR 390 ST ANDREWS FROM E OF CR 2312 BALDWIN TO JENKS AVENUE          | Preliminary Engineering         | \$164     | \$0       | \$0      | \$0     | \$0     | \$164                        | \$0                       |                         |      | •         |     |
| 2178754 | SR 390 ST ANDREWS FROM JENKS AVENUE TO SR 77 OHIO AVENUE             | Preliminary Engineering         | \$7       | \$0       | \$0      | \$0     | \$0     | \$7                          | \$0                       |                         |      | •         |     |
| 4334301 | SR 57 (US 19) @ INDUSTRIAL PARK ROAD INTERSECTION                    | Add Turn Lane                   | \$187     | \$0       | \$0      | \$0     | \$0     | \$1                          | \$187                     |                         |      | •         | •   |
| 2184291 | SR 742 BURGESS ROAD FROM SR 95 (US 29) TO HILLBURN DRIVE             | Right Of Way                    | \$220     | \$0       | \$0      | \$0     | \$0     | \$220                        | \$0                       |                         |      | •         |     |
| 2179093 | SR 77 FROM BAY COUNTY LINE TO NORTH OF CR 279                        | Add 2 Lanes to build 4 Lanes    | \$1       | \$0       | \$0      | \$3,006 | \$7,684 | \$10,692                     | \$0                       |                         |      | • •       |     |
| 2179094 | SR 77 FROM NORTH OF CR 279 TO N SUNNY HILLS ENTRANCE                 | Add 2 Lanes to build 4 Lanes    | \$188     | \$4,604   | \$0      | \$0     | \$0     | \$4,791                      | \$0                       |                         |      | • •       |     |
| 2179095 | SR 77 FROM N SUNNY HILLS ENT TO 1 MI S WAUSAU CITY LIM               | Add 2 Lanes to build 4 Lanes    | \$224     | \$3,945   | \$4,100  | \$0     | \$0     | \$8,269                      | \$0                       |                         |      | • •       |     |
| 2179096 | SR 77 FROM 1 MI S WAUSAU CITY L TO 1 MI N WAUSAU CITY LIM            | Add 2 Lanes to build 4 Lanes    | \$218     | \$0       | \$3,750  | \$0     | \$0     | \$3,968                      | \$0                       |                         |      | • •       |     |
| 2179097 | SR 77 FROM 1 MI N WAUSAU CITY L TO S CR 276 CLAYTON ROAD             | Add 2 Lanes to build 4 Lanes    | \$198     | \$0       | \$0      | \$0     | \$0     | \$198                        | \$0                       |                         |      | •         |     |
| 2179098 | SR 77 FROM S CR 276 CLAYTON RD TO N OF BLUE LAKE ROAD                | Add 2 Lanes to build 4 Lanes    | \$1,915   | \$21,163  | \$1,000  | \$364   | \$0     | \$5,428                      | \$19,013                  |                         |      | •         | •   |
| 4335901 | SR 79 FROM SR 8 (I-10) TO ALABAMA LINE                               | Project Development & Environme | \$0       | \$0       | \$0      | \$5,050 | \$0     | \$5,050                      | \$0                       |                         | •    |           |     |
| 2206632 | SR 83 (US 331) FROM NEW ALIGN OWL'S HEAD TO EDGEWOOD CIRCLE          | Add 2 Lanes to build 4 Lanes    | \$112     | \$0       | \$0      | \$0     | \$0     | \$112                        | \$0                       |                         |      | •         |     |
| 2206633 | SR 83 (US 331) FROM EDGEWOOD CIRCLE TO SR 8 (I-10)                   | Add 2 Lanes to build 4 Lanes    | \$12,416  | \$4,791   | \$1,527  | \$500   | \$0     | \$12,851                     | \$6,383                   |                         |      | • •       |     |
| 2206637 | SR 83 (US 331) FROM NORTH OF SR 20 TO SR 8 (I-10)                    | Add 2 Lanes to build 4 Lanes    | \$2,130   | \$0       | \$0      | \$0     | \$0     | \$1,326                      | \$300                     | \$505                   |      | •         | •   |
| 2206642 | SR 83 (US 331) CHOCTAWHATCHEE BAY & RELIEF BRIDGE ADDITIONS          | Bridge                          | \$57,819  | \$0       | \$0      | \$0     | \$0     | \$319                        | \$500                     | \$57,000                | •    | • •       | •   |
| 4241051 | SR 83 (US 331) @ CR 278 COY BURGESS LOOP INTERSECTION                | Add Turn Lane                   | \$30      | \$0       | \$0      | \$0     | \$0     | \$30                         | \$0                       |                         |      | •         |     |
| 4241052 | SR 83 (US 331) @ SHERWOOD ROAD INTERSECTION                          | Add Turn Lane                   | \$4       | \$0       | \$0      | \$0     | \$0     | \$4                          | \$0                       |                         |      | •         |     |
| 4241053 | SR 83 (US 331) @ BRUCE AVENUE INTERSECTION                           | Add Turn Lane                   | \$634     | \$252     | \$0      | \$0     | \$0     | \$886                        | \$0                       |                         |      | • •       | •   |
| 2204424 | SR 87 FROM EGLIN AFB BOUNDARY TO 2 MI S YELLOW RIVER BR              | Add 2 Lanes to build 4 Lanes    | \$39      | \$24,592  | \$0      | \$0     | \$0     | \$189                        | \$24,442                  |                         |      | • •       | •   |
| 2204427 | SR 87 FROM 2 MI S YELLOW RIVER TO CR 184                             | Add 2 Lanes to build 4 Lanes    | \$6       | \$0       | \$37,905 | \$0     | \$0     | \$324                        | \$37,587                  |                         |      | •         | •   |
| 2186031 | SR 95 (US 29) FROM SR 8 (I-10) TO N OF SR 10 (US90A) 9MI             | Add 2 Lanes to build 6 Lanes    | \$2,068   | \$3,468   | \$41,091 | \$1,000 | \$0     | \$4,174                      | \$43,452                  |                         |      | • •       | •   |
| 4244643 | WESTBAY PARKWAY FROM SR 79 TO SR 77                                  | Project Development & Environme | \$1       | \$0       | \$0      | \$0     | \$0     | \$1                          | \$0                       |                         | •    |           |     |
|         |  | ANNUAL TOTALS                   | \$143,717 | \$158,496 | \$89,373 | \$9,920 | \$7,684 | \$79,243                     | \$272,442                 | \$57,505                |      |           |     |

#### All Values in Thousands of "As Programmed" Dollars





### District 4 SIS Interstate Plan



| MAP ID  | FACILITY  | DESCRIPTION                     | 2014      | 2015      | 2016      | 2017      | 2018      | TOTAL<br>DISTRICT<br>MANAGED | TOTAL<br>STATE<br>MANAGED | TOTAL<br>LOCAL<br>FUNDS | PD&E | PE            |               | CON |
|---------|---|---------------------------------|-----------|-----------|-----------|-----------|-----------|------------------------------|---------------------------|-------------------------|------|---------------|---------------|-----|
|         | I-595/P3/UTILITIES FROM I-75 TO WEST OF I-95                      | Add 2 Reversible Use Lanes      | \$31      | \$0       | \$0       | \$0       | \$0       | \$31                         | \$0                       |                         |      |               |               | •   |
|         | I-595/SR-862 E/W CENTRAL BROW TRANSIT TRANSIT ANALYSIS            | Project Development & Environme | \$2       | \$0       | \$0       | \$0       | \$0       | \$2                          | \$0                       |                         | •    |               |               |     |
|         | I-595/SR-862 FROM E OF I-75 TO W OF I-95                          | Preliminary Engineering         | \$3,404   | \$325     | \$125     | \$125     | \$125     | \$479                        | \$3,625                   |                         |      | •             |               | •   |
|         | I-595/SR-862/ P3 FROM E. OF I-75 TO W. OF I-95                    | Add 3 Reversible Use Lanes      | \$179,814 | \$148,882 | \$175,036 | \$204,934 | \$301,780 | \$155,522                    | \$854,923                 |                         |      |               |               | •   |
|         | I-595/SR-862/P3 FROM E. OF I-75 TO W. OF I-95                     | Preliminary Engineering         | \$3       | \$3       | \$0       | \$0       | \$0       | \$5                          | \$0                       |                         |      | •             |               |     |
|         | I-595/SR-862/P3/CEI FROM I-75 TO W. OF I-95                       | Add 2 Reversible Use Lanes      | \$625     | \$0       | \$0       | \$0       | \$0       | \$0                          | \$625                     |                         |      |               |               | •   |
| 4218542 | I-595/SR862/P3/R/W FROM I-75 TO W. OF I-95                        | Right Of Way                    | \$1,125   | \$0       | \$0       | \$0       | \$0       | \$62                         | \$1,063                   |                         |      |               | •             |     |
|         | I-75/SR-93 AT GRIFFIN RD.   | Modify Interchange              | \$1,202   | \$0       | \$0       | \$0       | \$0       | \$1,202                      | \$0                       |                         |      | •             |               |     |
|         | I-75/SR-93 AT GRIFFIN RD.   | Modify Interchange              | \$30      | \$0       | \$0       | \$0       | \$0       | \$30                         | \$0                       |                         |      | •             |               |     |
|         | I-75/SR-93 AT SHERIDAN ST.  | Modify Interchange              | \$0       | \$3,050   | \$0       | \$0       | \$62,667  | \$65,717                     | \$0                       |                         |      | •             |               | •   |
| 4093552 | I-95/SR-9 FROM BROWARD CO LINE TO S. OF GLADES ROAD               | Ultimate Plan                   | \$0       | \$975     | \$0       | \$0       | \$0       | \$75                         | \$900                     |                         |      | •             |               |     |
| 4093553 | I-95/SR-9 FROM NORTH OF YAMATO ROAD TO LINTON BLVD                | Ultimate Plan                   | \$27      | \$35,875  | \$0       | \$0       | \$0       | \$35,902                     | \$0                       |                         |      | •             |               | •   |
| 4093591 | I-95/SR-9 FROM OAKLAND PARK BLVD TO PALM BCH C/L                  | Project Development & Environme | \$1       | \$0       | \$0       | \$0       | \$0       | \$0                          | \$1                       |                         | •    |               |               |     |
| 4093592 | I-95/SR-9 FROM N OF OAKLANDPARK BL TO S. OF ATLANTIC BLVD         | Ultimate Plan                   | \$0       | \$1,858   | \$0       | \$0       | \$0       | \$0                          | \$1,858                   |                         |      | •             |               |     |
|         | I-95/SR-9 FROM S. OF ATLANTIC BLVD TO S. OF SAMPLE ROAD           | Ultimate Plan                   | \$5       | \$1,610   | \$0       | \$0       | \$0       | \$115                        | \$1,500                   |                         |      | •             |               |     |
| 4093594 | I-95/SR-9 FROM S. OF SAMPLE ROAD TO PALM BCH CO/LINE              | Ultimate Plan                   | \$0       | \$1,220   | \$0       | \$0       | \$0       | \$0                          | \$1,220                   |                         |      | •             |               |     |
| 4127332 | I-95/SR-9 @ 10TH AVENUE NORTH (INTERIM INTERCHANGE)               | Modify Interchange              | \$6,494   | \$0       | \$0       | \$0       | \$0       | \$6,494                      | \$0                       |                         |      | •             |               | •   |
| 4130482 | I-95/SR-9 @ OSLO ROAD INTERCHANGE                                 | New Interchange                 | \$3       | \$3,400   | \$0       | \$0       | \$0       | \$3                          | \$3,400                   |                         | •    | •             |               |     |
| 4130491 | I-95/SR-9 FROM SR-60/OSCEOLA BLVD TO N. OF CR-512                 | Add 2 Lanes to build 6 Lanes    | \$887     | \$0       | \$0       | \$0       | \$0       | \$0                          | \$887                     |                         |      | •             |               |     |
| 4130501 | I-95/SR-9 FROM N. OF CR-512 TO BREVARD CO/LINE                    | Add 2 Lanes to build 6 Lanes    | \$172     | \$0       | \$0       | \$0       | \$0       | \$0                          | \$172                     |                         |      | •             |               |     |
| 4132572 | I-95/SR-9 @ HYPOLUXO ROAD (INTERIM INTERCHANGE)                   | Modify Interchange              | \$4,618   | \$0       | \$0       | \$0       | \$0       | \$4,618                      | \$0                       |                         |      | •             |               | •   |
| 4226811 | I-95/SR-9 FROM S OF HIGH MEADOW AVE TO NORTH OF BECKER ROAD       | Project Development & Environme | \$3       | \$6,850   | \$0       | \$0       | \$0       | \$3                          | \$6,850                   |                         | •    | •             |               |     |
| 4226812 | I-95/SR-9 FROM N OF BECKER ROAD TO S OF SR-70                     | Project Development & Environme | \$3       | \$0       | \$0       | \$0       | \$0       | \$3                          | \$0                       |                         | •    |               |               |     |
| 4226813 | I-95/SR-9 FROM N. OF GLADES C/O RD TO S. OF SR-70                 | Project Development & Environme | \$4,500   | \$0       | \$0       | \$0       | \$0       | \$0                          | \$4,500                   |                         |      | •             |               |     |
| 4093551 | I-95/SR-9/AUX LANES FROM PALM BCH/BROWARD C/L TO S. OF GLADES RD. | Project Development & Environme | \$6       | \$0       | \$0       | \$0       | \$0       | \$0                          | \$6                       |                         | •    |               |               |     |
| 2319322 | SR-9/I-95 WOOLBRIGHT BLVD (INTERIM INTERCHANGE)                   | Modify Interchange              | \$14,570  | \$0       | \$0       | \$0       | \$0       | \$13,407                     | \$1,163                   |                         |      | •             |               | •   |
| 4124202 | SR-9/I-95 FROM S. OF GLADES RD TO N. OF YAMATO                    | Add 2 Auxiliary Lanes           | \$205     | \$0       | \$37,353  | \$0       | \$0       | \$37,557                     | \$0                       |                         |      | •             |               | •   |
| 4124203 | SR-9/I-95 FROM NORTH OF GLADES ROAD TO SOUTH OF CONGRESS AVE      | Modify Interchange              | \$1,643   | \$79      | \$0       | \$0       | \$0       | \$1,722                      | \$0                       |                         |      | •             | •             | •   |
| 4132521 | SR-9/I-95 F. S OF SR-706/INDIANTOWN TO PALM BEACH/MARTIN C/L      | Add 2 Lanes to build 8 Lanes    | \$0       | \$1,300   | \$0       | \$0       | \$0       | \$0                          | \$1,300                   |                         |      | •             |               |     |
|         | SR-9/I-95 FROM PALM BCH/MARTIN C/L TO S OF CR-708/BRIDGE RD       | Add 2 Lanes to build 8 Lanes    | \$11      | \$4,570   | \$0       | \$0       | \$0       | \$0                          | \$4,581                   |                         | •    | •             |               |     |
| 4132541 | SR-9/I-95 F. S OF CR-708/BRIDGE RD. TO HIGH MEADOW                | Add 2 Lanes to build 8 Lanes    | \$1       | \$3,710   | \$0       | \$0       | \$0       | \$3,700                      | \$11                      |                         | •    | •             |               |     |
|         | SR-9/I-95 @ PGA BOULEVARD/CENTRAL BOULEVARD                       | Modify Interchange              | \$56      | \$0       | \$0       | \$0       | \$0       | \$56                         | \$0                       |                         | •    |               |               |     |
| 4247641 | SR-9/I-95 FROM GRIFFIN RD TO BROWARD/PALM BCH CO/L                | Project Development & Environme | \$9       | \$0       | \$0       | \$0       | \$0       | \$1                          | \$9                       |                         | •    |               |               |     |
|         | SR-9/I-95 FROM BROWARD/PALM BCH C/L TO SR-706                     | Project Development & Environme | \$10      | \$0       | \$0       | \$0       | \$0       | \$0                          | \$10                      |                         | •    |               |               |     |
|         | SR-9/I-95 FROM MIAMI-DADE/BROWARD TO SR-842/BROWARD BLVD          | Project Development & Environme | \$0       | \$0       | \$0       | \$0       | \$4,890   | \$0                          | \$4,890                   |                         | •    | $\neg$        | -             |     |
|         | SR-9/I-95 @ DONALD ROSS ROAD VARIOUS LOCATIONS                    | Modify Interchange              | \$2,952   | \$0       | \$0       | \$0       | \$0       | \$2,374                      | \$0                       | \$578                   |      | •             |               | •   |
|         | SR-9/I-95 @ SR-76/KANNER HIGHWAY                                  | Modify Interchange              | \$0       | \$5,250   | \$0       | \$0       | \$0       | \$2,625                      | \$0                       | \$2,625                 |      | +             | +             | •   |
|         | SR-9/I-95 FR SR-848/STIRLING RD TO N OF SR-816/OAKLAND PK BV      | Add 2 Special Use Lanes         | \$12      | \$0       | \$0       | \$0       | \$0       | \$12                         | \$0                       | +=,==0                  | •    | $\rightarrow$ | $\rightarrow$ |     |
|         | SR-9/I-95 FR N OF SR-848/STIRLING TO S OF SR-842/BROWARD BV       | Ultimate Plan                   | \$0       | \$1,760   | \$0       | \$0       | \$100     | \$0                          | \$1,860                   |                         |      | •             | -+            | •   |

#### All Values in Thousands of "As Programmed" Dollars



## **District 4 SIS Interstate Plan**

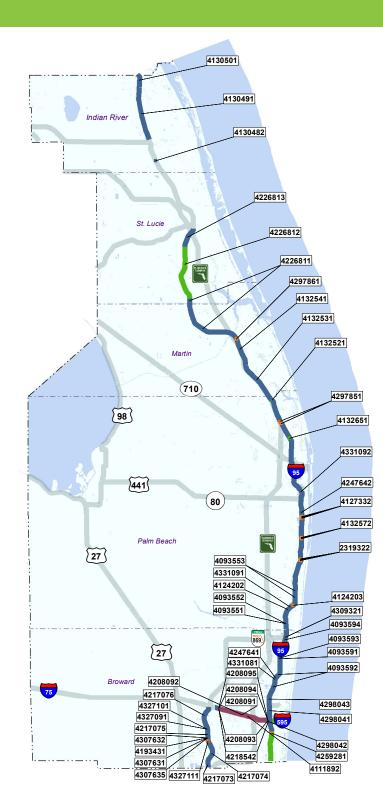


| MAP ID  | FACILITY  | DESCRIPTION                     | 2014      | 2015      | 2016      | 2017      | 2018      | TOTAL<br>DISTRICT<br>MANAGED | TOTAL<br>STATE<br>MANAGED | TOTAL<br>LOCAL<br>FUNDS | PD&E<br>PE | ROW | CON |
|---------|---|---------------------------------|-----------|-----------|-----------|-----------|-----------|------------------------------|---------------------------|-------------------------|------------|-----|-----|
| 4298043 | SR-9/I-95 FR S OF SR-842/BROWARD BV TO N OF SR-816/OAKLAND PK       | Ultimate Plan                   | \$0       | \$2,084   | \$0       | \$0       | \$0       | \$0                          | \$2,084                   |                         | •          | •   |     |
| 4309321 | SR-9/I-95 FR S. OF SW 10TH ST TO S. OF HILLSBORO BLVD.              | Add 2 Auxiliary Lanes           | \$9,801   | \$0       | \$0       | \$0       | \$0       | \$9,801                      | \$0                       |                         | •          |     | •   |
| 4331081 | SR-9/I-95 FROM N. OF STIRLING RD TO PALM BEACH CO LINE              | Preliminary Engineering         | \$3,112   | \$0       | \$0       | \$0       | \$0       | \$3,112                      | \$0                       |                         | •          | ,   |     |
| 4331091 | SR-9/I-95 FROM BROW/PALM BCH CO LIN TO LINTON BLVD.                 | Preliminary Engineering         | \$1,069   | \$0       | \$0       | \$0       | \$0       | \$1,069                      | \$0                       |                         | •          |     |     |
| 4331092 | SR-9/I-95 FROM LINTON BLVD. TO INDIANTOWN RD.                       | Preliminary Engineering         | \$10      | \$0       | \$0       | \$0       | \$0       | \$10                         | \$0                       |                         | •          | e   |     |
| 4193431 | SR-93/I-75 FROM N OF HEFT,BR/DADE CL TO I-595                       | Project Development & Environme | \$1       | \$0       | \$0       | \$0       | \$0       | \$1                          | \$0                       |                         | •          |     |     |
| 4307631 | SR-93/I-75 FROM N OF HEFT,BR/DADE CL TO I-595                       | Preliminary Engineering         | \$3       | \$0       | \$0       | \$0       | \$0       | \$3                          | \$0                       |                         | •          |     |     |
| 4307632 | SR-93/I-75 FROM N OF HEFT,BR/DADE CL TO I-595                       | Preliminary Engineering         | \$4,452   | \$2,190   | \$1,460   | \$1,460   | \$0       | \$8,102                      | \$1,460                   |                         | •          | e   | •   |
| 4307635 | SR-93/I-75 MIAMI-DADE/BROWARD CL TO I-595                           | Preliminary Engineering         | \$1,166   | \$0       | \$0       | \$0       | \$0       | \$0                          | \$1,166                   |                         | •          |     |     |
| 4217073 | SR-93/I-75 ML SYSTEM FR MIAMI-DADE/BROWARD CL TO S. OF MIRAMAR PARK | Managed Lanes                   | \$38,932  | \$0       | \$0       | \$0       | \$0       | \$3,089                      | \$35,843                  |                         | •          |     | •   |
| 4217074 | SR-93/I-75 ML SYSTEM FR S OF MIRAMAR PKWY INTG TO S OF SHERIDAN ST  | Managed Lanes                   | \$112,096 | \$0       | \$0       | \$0       | \$0       | \$14,981                     | \$97,114                  |                         | •          | •   | •   |
| 4217075 | SR-93/I-75 ML SYSTEM FR S OF SHERIDAN ST INTRG TO N OF GRIFFIN ROAD | Managed Lanes                   | \$118,379 | \$0       | \$0       | \$0       | \$0       | \$18,746                     | \$99,633                  |                         | •          | •   | •   |
| 4217076 | SR-93/I-75 ML SYSTEM FR N OF GRIFFIN ROAD TO I-595                  | Managed Lanes                   | \$96,143  | \$0       | \$0       | \$0       | \$0       | \$106                        | \$96,037                  |                         | •          | ·   | •   |
|         |   | ANNUAL TOTALS                   | \$607,588 | \$224,991 | \$213,974 | \$206,519 | \$369,562 | \$390,737                    | \$1,228,691               | \$3,203                 |            |     |     |

All Values in Thousands of "As Programmed" Dollars

PD&E - Project Development & Environmental; PE - Preliminary Engineering;

17



| First     | TRICT 4<br>Five Years<br>state Plan       |                             |
|-----------|---|-----------------------------|
|           |   |                             |
| STR       | ATEGIC INTERMOD                           | AL SYSTEM                   |
| С         | apacity Improvement                       | t Projects                  |
| Α         | dopted Work P                             | rogram                      |
| FY        | 2013/2014 through Fi<br>(as of July 1, 20 |                             |
| - LEGEN   | D   |                             |
| Projec    | t Phase                                   |                             |
| _         | Project Development                       | & Environment               |
|           | Preliminary Engineerii                    | ng                          |
| _         | Right-Of-Way                              |                             |
| _         | Construction                              |                             |
|           |   |                             |
|           |   |                             |
|           |   |                             |
| NOTES     |   |                             |
| Projects  | color coded by highest p                  | roject phase.               |
| Some pro  | ojects may overlap on m                   | ap.                         |
| Project c | osts are subject to chang                 | ge.                         |
| w         | -E 0 5 10<br>Miles                        | 20<br>s                     |
|           | HIGHWAY                                   | Stategic Internedial System |

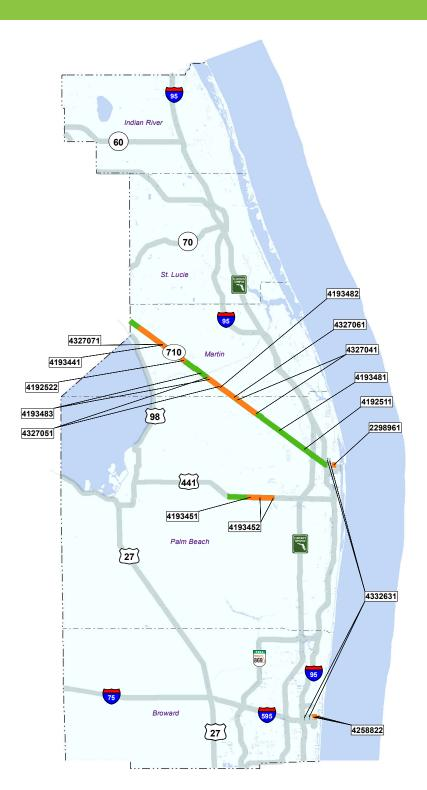
This Page is intentionally left blank



## District 4 SIS Non-Interstate Plan



| MAP ID  | FACILITY   | DESCRIPTION                     | 2014     | 2015     | 2016     | 2017     | 2018     | TOTAL<br>DISTRICT<br>MANAGED | TOTAL<br>STATE<br>MANAGED | TOTAL<br>LOCAL<br>FUNDS | PD&E<br>PE | ROW<br>CON |
|---------|--|---------------------------------|----------|----------|----------|----------|----------|------------------------------|---------------------------|-------------------------|------------|------------|
| 4332631 | DISTRICTWIDE SIS NHS CONNECTORS PALM BEACH & BROWARD               | Project Development & Environme | \$755    | \$0      | \$0      | \$0      | \$0      | \$5                          | \$750                     |                         | •          |            |
| 4258822 | PORT EVERGLADES SPANGLER BLVD BYPASS ROAD TO SR-5/US-1             | New Road                        | \$0      | \$27,600 | \$0      | \$0      | \$0      | \$13,800                     | \$0                       | \$13,800                |            | •          |
| 4193481 | SR-710 FROM PBC/MARTIN CO /LINE TO CONGRESS AVE                    | Project Development & Environme | \$4      | \$0      | \$0      | \$0      | \$0      | \$4                          | \$0                       |                         | •          |            |
| 2298961 | SR-710/BEELINE HWY FROM W OF AUSTRALIAN AVE TO OLD DIXIE HWY       | Add 2 Lanes to build 4 Lanes    | \$9,556  | \$700    | \$23,777 | \$0      | \$0      | \$8,714                      | \$25,319                  |                         | •          | • •        |
| 4192511 | SR-710/BEELINE HWY FROM PGA BLVD TO BLUE HERON BLVD                | Add 2 Lanes to build 4 Lanes    | \$0      | \$0      | \$2,421  | \$0      | \$0      | \$2,421                      | \$0                       |                         | •          |            |
| 4327041 | SR-710/BEELINE HWY FROM W. OF INDIANTOWN RD TO W. OF PRATT WHITNEY | Add 2 Lanes to build 4 Lanes    | \$35,438 | \$0      | \$0      | \$0      | \$0      | \$35,438                     | \$0                       |                         | •          | •          |
| 4327051 | SR-710/BEELINE HWY FROM E. OF SR-76 TO PALM BEACH/MARTIN CL        | Add 2 Lanes to build 4 Lanes    | \$2,520  | \$3,960  | \$0      | \$60,216 | \$0      | \$66,696                     | \$0                       |                         | •          | • •        |
| 4327061 | SR-710/BEELINE HWY FROM PALM BEACH/MARTIN CL TO W. OF INDIANTOWN R | Add 2 Lanes to build 4 Lanes    | \$9,764  | \$0      | \$0      | \$0      | \$0      | \$9,764                      | \$0                       |                         | •          |            |
| 4327071 | SR-710/BEELINE HWY FROM MP 2.0 TO W. OF SW FOX BROWN RD            | Add 2 Lanes to build 4 Lanes    | \$13,509 | \$0      | \$0      | \$0      | \$0      | \$13,509                     | \$0                       |                         | •          | •          |
| 4192522 | SR-710/WARFIELD BLVD FR MARTIN POWER PLANT TO CR609/SW ALLAPATTAH  | Add 2 Lanes to build 4 Lanes    | \$1      | \$0      | \$0      | \$0      | \$0      | \$1                          | \$0                       |                         | •          |            |
| 4193441 | SR-710/WARFIELD BLVD FROM MARTIN/OKEE CO/LINE TO CR-609/ALLAPATTAH | Project Development & Environme | \$1      | \$0      | \$0      | \$0      | \$0      | \$1                          | \$0                       |                         | •          |            |
| 4193482 | SR-710/WARFIELD BLVD FROM EAST OF SR-76 TO PBC/MARTIN CO LINE      | Project Development & Environme | \$3      | \$0      | \$0      | \$0      | \$0      | \$3                          | \$0                       |                         | •          |            |
| 4193483 | SR-710/WARFIELD BLVD FROM CR-609/ALLAPATTAH RD TO EAST OF SR-76    | Project Development & Environme | \$2      | \$0      | \$0      | \$0      | \$0      | \$2                          | \$0                       |                         | •          |            |
| 4193451 | SR-80 FROM CR-880 TO FOREST HILL BLVD                              | Project Development & Environme | \$5      | \$0      | \$0      | \$0      | \$0      | \$5                          | \$0                       |                         | •          |            |
| 4193452 | SR-80 FR WEST OF LION CO SAFARI RD TO FOREST HILL/CRESTWOOD BL     | Project Development & Environme | \$867    | \$0      | \$0      | \$0      | \$34,525 | \$35,392                     | \$0                       |                         | •          | • •        |
|         |  | ANNUAL TOTALS                   | \$72,425 | \$32,260 | \$26,198 | \$60,216 | \$34,525 | \$185,755                    | \$26,069                  | \$13,800                |            |            |



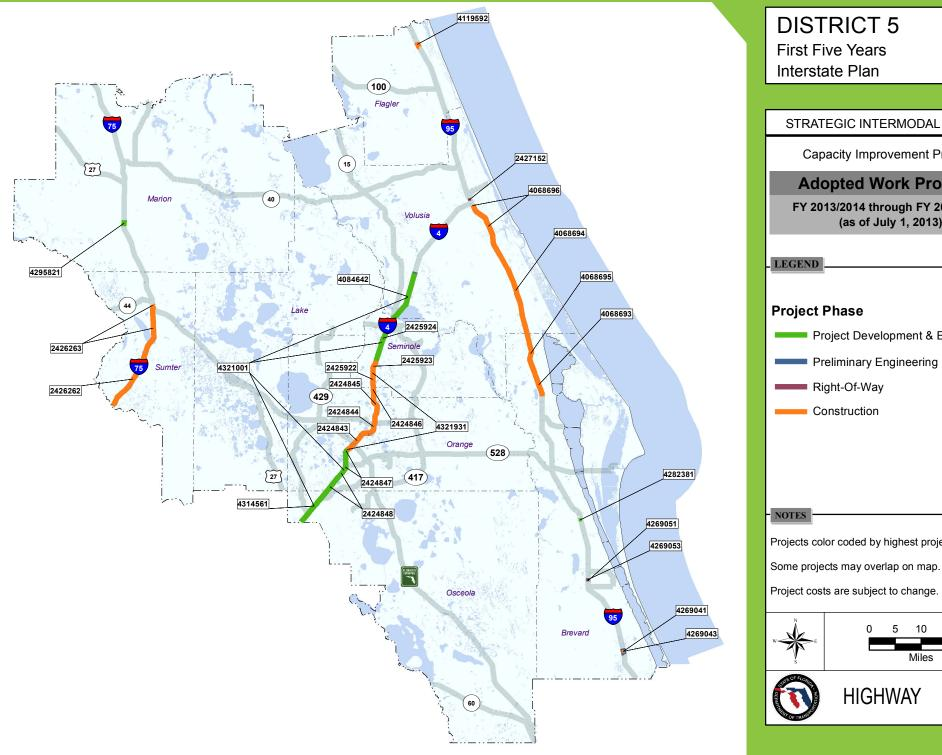
| First Fi    | RICT 4<br>ve Years<br>terstate Plan                   |
|-------------|---|
|             |   |
| STRA        | TEGIC INTERMODAL SYSTEM                               |
| Ca          | pacity Improvement Projects                           |
| Ad          | opted Work Program                                    |
| FY 20       | 013/2014 through FY 2017/2018<br>(as of July 1, 2013) |
| LEGEND      | l   |
| Project     | Phase   |
| P           | roject Development & Environment                      |
| P           | reliminary Engineering                                |
| R           | ight-Of-Way   |
| c           | onstruction   |
|             |   |
|             |   |
|             |   |
| NOTES       |   |
| Projects co | olor coded by highest project phase.                  |
| Some proje  | ects may overlap on map.                              |
| Project cos | sts are subject to change.                            |
| W S E       | 0 5 10 20<br>Miles                                    |
|             | HIGHWAY   |



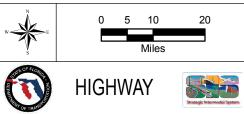
### District 5 SIS Interstate Plan



| MAP ID  | FACILITY   | DESCRIPTION                     | 2014      | 2015      | 2016      | 2017      | 2018      | TOTAL<br>DISTRICT<br>MANAGED | TOTAL<br>STATE<br>MANAGED | TOTAL<br>LOCAL<br>FUNDS | PD&E | PE | ROW | CON |
|---------|--|---------------------------------|-----------|-----------|-----------|-----------|-----------|------------------------------|---------------------------|-------------------------|------|----|-----|-----|
| 2424843 | I-4 FROM S OF SR 435 TO S OF US 441/OBT                          | Add 2 Lanes to build 8 Lanes    | \$9       | \$0       | \$0       | \$0       | \$0       | \$9                          | \$0                       |                         |      | ٠  |     |     |
| 2424844 | I-4 FROM S OF US 441 (OBT) TO S. OF IVANHOE BLVD.                | Add 2 Lanes to build 8 Lanes    | \$83      | \$0       | \$0       | \$0       | \$0       | \$83                         | \$0                       |                         |      | •  |     |     |
| 2424845 | I-4 FROM S OF IVANHOE BLVD TO N OF KENNEDY BLVD                  | Add 2 Special Use Lanes         | \$149     | \$0       | \$0       | \$0       | \$0       | \$149                        | \$0                       |                         |      | •  |     |     |
| 2424846 | I-4 FROM N OF KENNEDY BLVD TO SEMINOLE CO LINE                   | Add 2 Lanes to build 8 Lanes    | \$168     | \$0       | \$0       | \$0       | \$0       | \$42                         | \$126                     |                         |      | •  | •   |     |
| 2425922 | I-4 FROM ORANGE CO LINE TO .25MILE E CENTRAL PKWY                | Add 2 Lanes to build 8 Lanes    | \$1       | \$0       | \$0       | \$0       | \$0       | \$1                          | \$0                       |                         |      | •  |     |     |
| 4321001 | I-4 FROM POLK COUNTY LINE TO SR 472                              | Project Development & Environme | \$13      | \$0       | \$0       | \$0       | \$0       | \$4                          | \$9                       |                         | ٠    |    |     |     |
| 2425923 | I-4 FROM 0 .25 MILE E CENTRAL PKWY TO 1.0MILE E OF SR 434        | Add 2 Lanes to build 8 Lanes    | \$44      | \$0       | \$0       | \$0       | \$0       | \$0                          | \$44                      |                         |      | •  |     |     |
| 2424848 | I-4 (SR 400) FROM OSCEOLA CO. LINE TO W OF SR 528 BEACHLINE      | Managed Lanes                   | \$17      | \$1,500   | \$4,010   | \$0       | \$0       | \$17                         | \$5,510                   |                         |      | •  |     |     |
| 2425924 | I-4 (SR 400) FROM 1 MI E OF SR 434 TO VOLUSIA COUNTY LINE        | Managed Lanes                   | \$15      | \$1,950   | \$3,110   | \$0       | \$0       | \$15                         | \$5,060                   |                         |      | •  |     |     |
| 4084642 | I-4 (SR 400) FROM SEMINOLE COUNTY LINE TO 1/2 MI E OF SR 472     | Preliminary Engineering         | \$4       | \$2,220   | \$4,180   | \$0       | \$0       | \$4                          | \$6,400                   |                         |      | •  |     |     |
| 4314561 | I-4 (SR 400) FROM POLK COUNTY LINE TO ORANGE COUNTY LINE         | Preliminary Engineering         | \$8       | \$1,870   | \$2,920   | \$0       | \$0       | \$8                          | \$4,790                   |                         |      | •  |     |     |
| 4321931 | I-4 MANAGED LANES FROM KIRKMAN TO SR 434                         | Managed Lanes                   | \$10,125  | \$302,962 | \$604,495 | \$172,274 | \$353,202 | \$170,423                    | \$1,197,633               | \$75,000                |      | •  |     | •   |
| 2426262 | I-75 FROM HERNANDO CO LINE TO CR 470                             | Add 2 Lanes to build 6 Lanes    | \$94,069  | \$5,500   | \$0       | \$300     | \$0       | \$208                        | \$99,661                  |                         |      | •  | •   | •   |
| 2426263 | I-75 FROM CR 470 TO SR91(FLORIDA TURNPIKE)                       | Add 2 Lanes to build 6 Lanes    | \$4,251   | \$60,843  | \$0       | \$0       | \$175     | \$1,055                      | \$64,214                  |                         |      | •  | •   | •   |
| 4295821 | I-75 FROM SW 95TH ST TO SW 49TH AVE                              | Project Development & Environme | \$30      | \$1,200   | \$0       | \$0       | \$0       | \$1,230                      | \$0                       |                         | •    |    |     |     |
| 4068694 | I-95 FROM BREVARD CO LINE TO 0.5 MILE N OF SR 44                 | Add 2 Lanes to build 6 Lanes    | \$1,366   | \$170     | \$0       | \$0       | \$0       | \$1,339                      | \$196                     |                         |      | •  | •   | •   |
| 4068695 | I-95 FROM 0.5 MILE N OF SR 46 TO VOLUSIA CO LINE                 | Add 2 Lanes to build 6 Lanes    | \$3       | \$250     | \$0       | \$0       | \$0       | \$3                          | \$250                     |                         |      | •  |     | •   |
| 4068696 | I-95 FROM 0.5 MILE N OF SR 44 SOUTH OF I-4                       | Add 2 Lanes to build 6 Lanes    | \$18      | \$98,993  | \$0       | \$0       | \$0       | \$18                         | \$98,993                  |                         |      | •  |     | •   |
| 4282381 | I-95 INTERCHANGE AT VIERA BLVD                                   | Modify Interchange              | \$5       | \$0       | \$0       | \$0       | \$0       | \$4                          | \$0                       | \$1                     | •    |    |     |     |
| 2427152 | I-95 FROM 1.508 MILES S OF I-4 TO 1.6 MILES N US 92              | Modify Interchange              | \$883     | \$0       | \$34,266  | \$0       | \$0       | \$15                         | \$35,134                  |                         |      | •  | •   |     |
| 4068693 | I-95 (SR 9) FROM SR 406 TO SR 46                                 | Add 2 Lanes to build 6 Lanes    | \$1,497   | \$200     | \$0       | \$0       | \$0       | \$26                         | \$1,671                   |                         |      | •  | •   | •   |
| 4269051 | I-95 @ ELLIS ROAD ST JOHNS HERITAGE PARKWAY INTERCHANGE STUDY    | Project Development & Environme | \$158     | \$0       | \$0       | \$0       | \$0       | \$158                        | \$0                       |                         | •    |    |     |     |
| 4269041 | I-95 @ N OF MICCO RD ST JOHNS HERITAGE PARKWAY INTERCHANGE STUDY | Project Development & Environme | \$84      | \$0       | \$0       | \$0       | \$0       | \$84                         | \$0                       |                         | •    | •  |     |     |
| 4269053 | I-95 INT @ ELLIS RD /ST JOHNS HERITAGE PKWY                      | Modify Interchange              | \$10      | \$11,006  | \$0       | \$0       | \$0       | \$11,016                     | \$0                       |                         |      | •  | •   |     |
|         | I-95 INT @ ST JOHNS HERITAGE PKWY/PALM BAY PK WY N OF MICCO RD   | Modify Interchange              | \$3,557   | \$27,848  | \$0       | \$0       | \$0       | \$1,752                      | \$29,653                  |                         |      | •  | •   | •   |
| 4119592 | I-95/MATANZAS WOODS INTERCHANGE                                  | New Road                        | \$22      | \$7,500   | \$0       | \$0       | \$0       | \$7,522                      | \$0                       |                         |      | •  |     | •   |
| 2424847 | SR 400 I-4 FROM W OF SR528 BEACHLINE TO W OF SR 435 KIRKMAN RD   | Managed Lanes                   | \$17      | \$1,090   | \$2,410   | \$0       | \$0       | \$17                         | \$3,500                   |                         |      | ٠  |     |     |
|         |  | ANNUAL TOTALS                   | \$116,606 | \$525,102 | \$655,391 | \$172,574 | \$353,377 | \$195,202                    | \$1,552,844               | \$75,001                |      |    |     |     |





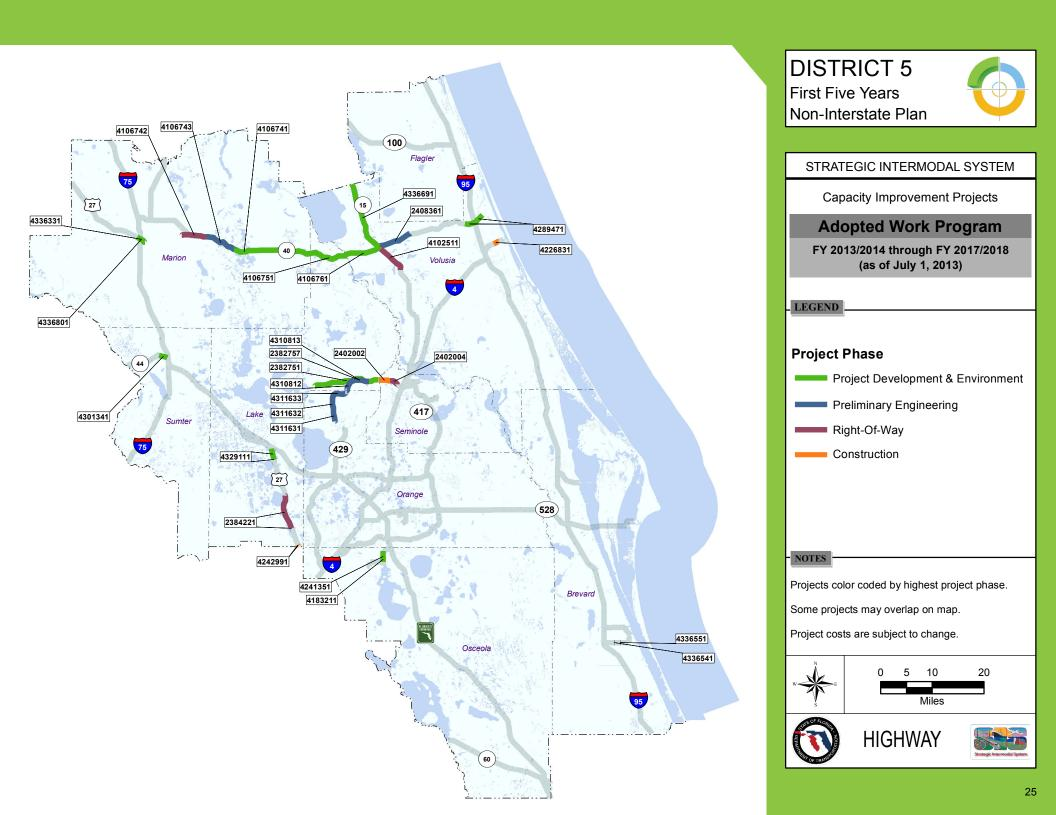




### District 5 SIS Non-Interstate Plan



| MAP ID  | FACILITY   | DESCRIPTION                     | 2014    | 2015      | 2016     | 2017      | 2018      | TOTAL<br>DISTRICT<br>MANAGED | TOTAL<br>STATE<br>MANAGED | TOTAL<br>Local<br>Funds | PD&E<br>PE | ROW<br>CON |
|---------|--|---------------------------------|---------|-----------|----------|-----------|-----------|------------------------------|---------------------------|-------------------------|------------|------------|
| 4102511 | SR 15 (US 17) FROM DELEON SPRINGS BLVD TO SR 40                        | Project Development & Environme | \$452   | \$12,517  | \$0      | \$0       | \$0       | \$12,969                     | \$0                       |                         | •          | •          |
| 4336691 | SR 15 (US 17) FROM SR 40 TO PUTNAM CO LINE                             | Project Development & Environme | \$0     | \$1,810   | \$0      | \$0       | \$0       | \$1,810                      | \$0                       |                         | •          |            |
| 2384221 | SR 25 (US27) FROM N OF BOGGY MARSH RD TO N OF LAKE LOUISA RD           | Add 2 Lanes to build 6 Lanes    | \$1,024 | \$0       | \$0      | \$0       | \$0       | \$26                         | \$998                     |                         | •          | •          |
| 4242991 | SR 25 US 27 FROM POLK CO LINE TO END OF 1ST RAMP N OF US 192           | Preliminary Engineering         | \$47    | \$0       | \$0      | \$0       | \$0       | \$47                         | \$0                       |                         | •          | •          |
| 2408361 | SR 40 FROM SR 15 US 17 TO SR 11  | Add 2 Lanes to build 4 Lanes    | \$3,308 | \$4,200   | \$0      | \$0       | \$0       | \$7,508                      | \$0                       |                         | •          |            |
| 4106741 | SR 40 FROM END OF 4 LN SECTION TO LAKE CO LINE                         | Project Development & Environme | \$4     | \$0       | \$0      | \$0       | \$0       | \$4                          | \$0                       |                         | •          |            |
| 4106742 | SR 40 FROM END OF 4 LANES TO EAST OF CR 314                            | Preliminary Engineering         | \$172   | \$7,019   | \$0      | \$0       | \$0       | \$7,191                      | \$0                       |                         | •          | •          |
| 4106743 | SR 40 FROM EAST OF CR 314 TO EAST OF CR 314A                           | Preliminary Engineering         | \$553   | \$0       | \$0      | \$0       | \$0       | \$553                        | \$0                       |                         | •          |            |
| 4106751 | SR 40 FROM MARION CO LINE TO VOLUSIA CO LINE                           | Project Development & Environme | \$1     | \$0       | \$0      | \$0       | \$0       | \$1                          | \$0                       |                         | •          |            |
| 4106761 | SR 40 LAKE CO LINE TO SR 15 US 17                                      | Project Development & Environme | \$5     | \$0       | \$0      | \$0       | \$0       | \$5                          | \$0                       |                         | •          |            |
| 4289471 | SR 40 FROM BREAKAWAY TRAIL TO WILLIAMSON BLVD                          | Project Development & Environme | \$2     | \$0       | \$0      | \$0       | \$0       | \$2                          | \$0                       |                         | •          |            |
| 2402004 | SR 429 (WEKIVA PKWY) FROM ORANGE BOULEVARD TO W OF I-4 (SR 400)        | New Road                        | \$8     | \$69,732  | \$840    | \$0       | \$0       | \$70,580                     | \$0                       |                         | •          | •          |
| 4311631 | SR 429 (WEKIVA PKWY) FROM 0.25MI N OF US 441 TO 0.129MI N OF PONKAN RD | New Road                        | \$2     | \$0       | \$0      | \$0       | \$0       | \$2                          | \$0                       |                         | •          |            |
| 4311632 | SR 429 (WEKIVA PKWY) FM N OF PONKAN RD TO N OF KELLY PARK RD           | New Road                        | \$2     | \$0       | \$0      | \$0       | \$0       | \$2                          | \$0                       |                         | •          |            |
| 4311633 | SR 429 (WEKIVA PKWY) FROM N OF KELLY PARK RD TO CR 435 MT. PLYMOUTH    | New Road                        | \$3     | \$0       | \$0      | \$0       | \$0       | \$3                          | \$0                       |                         | •          |            |
| 4301341 | SR 44 FROM CR 475 TO I-75  | Project Development & Environme | \$870   | \$0       | \$0      | \$0       | \$0       | \$870                        | \$0                       |                         | •          |            |
| 2382751 | SR 46 FROM SR 500 (US 441) TO SEMINOLE CO LINE                         | New Road                        | \$5     | \$0       | \$0      | \$0       | \$0       | \$5                          | \$0                       |                         | •          |            |
| 4183211 | SR 500 (US 17-92) 2 INTERSECTIONS VINE ST AND DONEGAN AVE              | Add Turn Lane                   | \$2,468 | \$260     | \$0      | \$1,752   | \$0       | \$322                        | \$4,157                   |                         | •          | • •        |
|         | SR 500 (US 27) FROM NW 44TH AVE TO NW 27TH AVE                         | Project Development & Environme | \$0     | \$0       | \$0      | \$0       | \$1,005   | \$1,005                      | \$0                       |                         | •          |            |
| 4241351 | SR 500(US 17-92-441) FROM SR500-US192-VINE ST TO S OF OSCEOLA PARKWA   | Add 2 Lanes to build 6 Lanes    | \$4     | \$0       | \$0      | \$0       | \$0       | \$4                          | \$0                       |                         | •          |            |
| 4336541 | SR 500/US 192 AT WICKHAM RD  | Add Turn Lane                   | \$0     | \$0       | \$0      | \$0       | \$722     | \$722                        | \$0                       |                         | •          |            |
| 4336551 | SR 500/US 192 AT HOLLYWOOD BLVD  | Add Turn Lane                   | \$0     | \$0       | \$0      | \$0       | \$629     | \$629                        | \$0                       |                         | •          |            |
| 4226831 | SR 600 US 92 AT SR 5A (NOVA RD)  | Add Turn Lane                   | \$45    | \$0       | \$0      | \$0       | \$0       | \$45                         | \$0                       |                         |            | •          |
| 4329111 | SR25 (US 27) FROM CR 561 SOUTH TO CR 561 NORTH                         | Add 2 Lanes to build 8 Lanes    | \$0     | \$0       | \$0      | \$0       | \$855     | \$855                        | \$0                       |                         | •          |            |
| 2382757 | SR429/46(WEKIVA PKW) FROM W OF OLD MCDONALD RD TO E OF WEKIVA RIVE     | New Road                        | \$10    | \$36,640  | \$2,580  | \$243,742 | \$0       | \$187,960                    | \$95,011                  |                         | •          | • •        |
| 2402002 | SR429/46(WEKIVA PKW) FROM E OF WEKIVA RIVER RD TO ORANGE BOULEVAR      | New Road                        | \$120   | \$39,338  | \$31,164 | \$0       | \$140,316 | \$152,401                    | \$58,537                  |                         | •          | • •        |
| 4336801 | US27 WIDENING FROM NW 44TH AVE TO NW 27TH AVE                          | Project Development & Environme | \$0     | \$0       | \$0      | \$0       | \$1,005   | \$1,005                      | \$0                       |                         | •          |            |
| 4310812 | WEKIVA PARKWAY LINE AND GRADE WEST LAKE COUNTY SEGMENT                 | Preliminary Engineering         | \$1     | \$0       | \$0      | \$0       | \$0       | \$1                          | \$0                       |                         | •          |            |
| 4310813 | WEKIVA PARKWAY LINE AND GRADE EAST LAKE COUNTY SEGMENT                 | Preliminary Engineering         | \$9     | \$0       | \$0      | \$0       | \$0       | \$9                          | \$0                       |                         | •          |            |
|         |  | ANNUAL TOTALS                   | \$9,115 | \$171,516 | \$34,584 | \$245,494 | \$144,532 | \$446,536                    | \$158,703                 |                         |            |            |





# **District 6 SIS Interstate Plan**

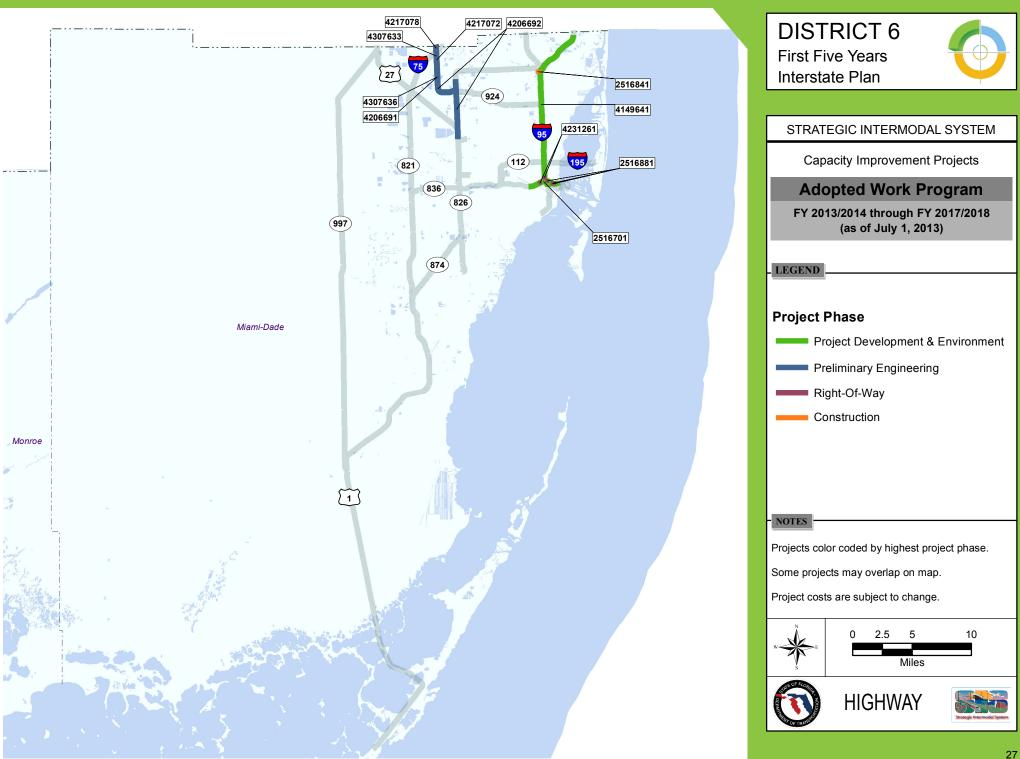


| Map ID  | FACILITY   | DESCRIPTION                     | 2014      | 2015     | 2016  | 2017     | 2018     | TOTAL<br>DISTRICT<br>MANAGED | TOTAL<br>STATE<br>MANAGED | total<br>Local<br>Funds | PD&E | Е | ROW<br>CON |
|---------|--|---------------------------------|-----------|----------|-------|----------|----------|------------------------------|---------------------------|-------------------------|------|---|------------|
| 2516881 | SR 836/I-395 FROM EAST OF I-95 TO MACARTHUR CSWY BRIDGE                | Modify Interchange              | \$34,896  | \$10,229 | \$50  | \$50     | \$0      | \$619                        | \$44,607                  |                         |      | • | •          |
| 2516701 | SR 836/I-395/I-95 FROM NW 17TH AVENUE TO MACARTHUR CSWY BR.            | Project Development & Environme | \$5       | \$0      | \$0   | \$0      | \$0      | \$5                          | \$0                       |                         | •    |   |            |
| 4231261 | SR 836/I-95 INTERCHANGE RAMPS FROM NW 12 AVE TO I-95                   | Modify Interchange              | \$0       | \$10,430 | \$0   | \$6,531  | \$729    | \$692                        | \$13,499                  | \$3,499                 |      | • | •          |
| 4307633 | SR 93/I-75 FROM S. OF NW 170 STREET TO MIAMI-DADE COUNTY LINE          | Preliminary Engineering         | \$1,364   | \$810    | \$540 | \$540    | \$0      | \$14                         | \$3,240                   |                         |      | • | •          |
| 4206691 | SR 93/I-75 FROM MIAMI-DADE/BROWARD LINE TO SR 826/PALMETTO EXPY.       | Project Development & Environme | \$14      | \$0      | \$0   | \$0      | \$0      | \$14                         | \$0                       |                         | •    |   |            |
| 4206692 | SR 93/I-75 FROM SR 826 TO NW 170 ST & SR 826 FROM NW 74 ST TO NW154 ST | Preliminary Engineering         | \$42      | \$0      | \$0   | \$0      | \$0      | \$42                         | \$0                       |                         | •    | • |            |
| 4217072 | SR 93/I-75 ML SYSTEM FROM NW 170 STREET TO S OF HEFT INTERCHANGE       | Managed Lanes                   | \$37,157  | \$0      | \$0   | \$0      | \$0      | \$1,095                      | \$36,062                  |                         |      | • | •          |
| 4217078 | SR 93/I-75 ML SYSTEM FR S. OF HEFT INTCH. TO MIAMI/DADE COUNTYLINE     | Managed Lanes                   | \$41,492  | \$0      | \$0   | \$0      | \$0      | \$106                        | \$41,386                  |                         |      | • | •          |
| 2516841 | SR 9A/I-95 GOLDEN GLADES MULTIMODAL TERMINAL                           | Intermodal                      | \$25      | \$0      | \$0   | \$0      | \$18,750 | \$18,750                     | \$25                      |                         |      | • | •          |
| 4149641 | SR 9A/I-95 FROM S. OF SR 836/I-395 TO BROWARD COUNTY LINE              | Project Development & Environme | \$0       | \$0      | \$0   | \$13,035 | \$0      | \$0                          | \$13,035                  |                         | •    |   |            |
| 4307636 | SR-93/I-75 FROM NW 103 STREET TO MIAMI-DADE/BROWARD CL                 | Preliminary Engineering         | \$2,770   | \$0      | \$0   | \$0      | \$0      | \$0                          | \$2,770                   |                         |      | • |            |
|         |  | ANNUAL TOTALS                   | \$117,765 | \$21,469 | \$590 | \$20,156 | \$19,479 | \$21,337                     | \$154,624                 | \$3,499                 |      |   |            |

All Values in Thousands of "As Programmed" Dollars

PD&E - Project Development & Environmental; PE - Preliminary Engineering;

26



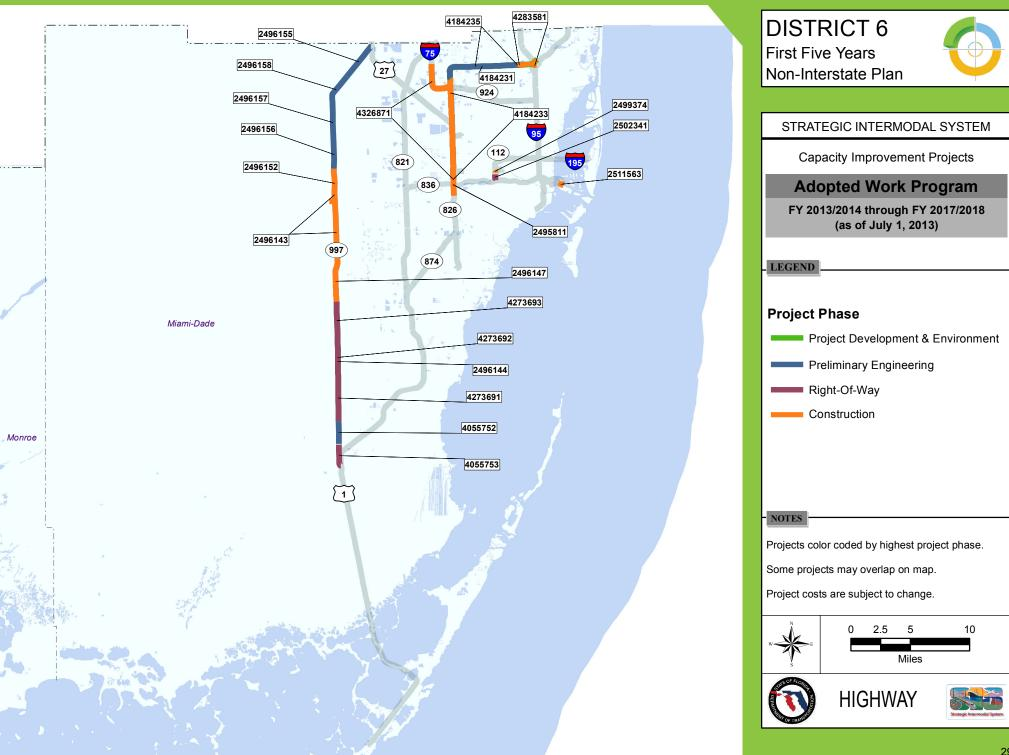


## District 6 SIS Non-Interstate Plan



| MAP ID  | FACILITY  | DESCRIPTION                     | 2014      | 2015      | 2016      | 2017      | 2018      | TOTAL<br>DISTRICT<br>MANAGED | TOTAL<br>STATE<br>MANAGED | TOTAL<br>Local<br>Funds | PD&E<br>PF | ROW | CON |
|---------|---|---------------------------------|-----------|-----------|-----------|-----------|-----------|------------------------------|---------------------------|-------------------------|------------|-----|-----|
| 2499374 | MIAMI INTERMODAL CTR (MIC) TERMINAL ACCESS ROADWAY (MTAR)               | New Road                        | \$3       | \$0       | \$0       | \$0       | \$0       | \$3                          | \$0                       |                         |            |     | •   |
| 2502341 | MIAMI INTERMODAL CTR (MIC) LEJEUNE ROAD STRIP (PRIORITY 2 ROW)          | Right Of Way                    | \$354     | \$0       | \$0       | \$0       | \$0       | \$74                         | \$281                     |                         |            | •   |     |
| 2511562 | PORT OF MIAMI TUNNEL FROM PORT OF MIAMI TO SR836/I-395                  | New Road                        | \$1,400   | \$250     | \$250     | \$250     | \$250     | \$0                          | \$1,580                   | \$820                   | •          | )   |     |
| 2511563 | PORT OF MIAMI TUNNEL FROM PORT OF MIAMI TO SR 836/I-395                 | New Road                        | \$362,559 | \$39,242  | \$40,415  | \$41,624  | \$42,869  | \$516                        | \$332,206                 | \$193,986               | •          | •   | •   |
| 4326871 | SR 826 FROM FLAGLER ST TO NW 154 ST. & I-75 FROM SR 826 TO NW 170 ST.   | Managed Lanes                   | \$293,109 | \$10,642  | \$16,071  | \$6,407   | \$1,191   | \$67,834                     | \$259,585                 |                         | •          |     | •   |
| 4184231 | SR 826/PALMETTO EXPY FROM SR 93/I-75 TO GOLDEN GLADES INTRCHNG          | Project Development & Environme | \$8       | \$0       | \$0       | \$0       | \$0       | \$8                          | \$0                       |                         | •          |     |     |
| 4184233 | SR 826/PALMETTO EXPY FROM SR 836 TO SR 93/I-75                          | Project Development & Environme | \$46      | \$0       | \$0       | \$0       | \$0       | \$46                         | \$0                       |                         | • •        | )   |     |
| 4184235 | SR 826/PALMETTO EXPY FROM NW 154 STREET TO NW 17 AVENUE                 | Add 4 Special Use Lanes         | \$0       | \$0       | \$2,755   | \$345     | \$0       | \$3,100                      | \$0                       |                         | •          | r   |     |
| 4283581 | SR 826/PALMETTO EXPY - SR 826 EASTBOUND RAMP TO SR 9A/I-95 NORTHBOU     | Modify Interchange              | \$1,114   | \$895     | \$0       | \$65,759  | \$7,219   | \$1,014                      | \$73,973                  |                         | • •        | •   | •   |
| 2495811 | SR 826/SR 836 FROM N OF SW 8 ST TO S OF NW 25 ST & FM NW 87 TO 57 AVE'S | Modify Interchange              | \$26,654  | \$25,010  | \$25,000  | \$46,500  | \$0       | \$0                          | \$1,123                   | \$122,040               |            |     | •   |
| 2496143 | SR 997/KROME AVENUE FROM SR 94/KENDALL DRIVE TO 1 MI N OF SW 8TH ST     | Add 2 Lanes to build 4 Lanes    | \$4,178   | \$64,506  | \$0       | \$0       | \$0       | \$16,041                     | \$50,644                  | \$2,000                 | •          | •   | •   |
| 2496144 | SR 997/KROME AVENUE FROM SW 296 STREET TO SW 136 STREET                 | Project Development & Environme | \$32      | \$30      | \$0       | \$0       | \$0       | \$62                         | \$0                       |                         | •          |     |     |
| 2496147 | SR 997/KROME AVENUE FROM S.W. 136TH STREET TO SR 94/KENDALL DRIVE       | Add 2 Lanes to build 4 Lanes    | \$718     | \$3,655   | \$33,421  | \$0       | \$0       | \$281                        | \$37,513                  |                         | •          | •   | •   |
| 2496152 | SR 997/KROME AVENUE FROM NORTH OF SW 8 ST. TO MP 2.754                  | Add 2 Lanes to build 4 Lanes    | \$10      | \$0       | \$0       | \$0       | \$30,592  | \$30,598                     | \$0                       | \$4                     | •          | r   | •   |
| 2496155 | SR 997/KROME AVENUE FROM MP 10.935 TO MP 14.184/OKEECHOBEE ROAD         | Add 2 Lanes to build 4 Lanes    | \$9       | \$0       | \$0       | \$0       | \$0       | \$9                          | \$0                       |                         | •          | r   |     |
| 2496156 | SR 997/KROME AVENUE FROM MP 2.754 TO MP 5.122                           | Add 2 Lanes to build 4 Lanes    | \$1       | \$0       | \$0       | \$0       | \$0       | \$1                          | \$0                       |                         | •          | r   |     |
| 2496157 | SR 997/KROME AVENUE FROM MP 5.122 TO MP 8.151                           | Add 2 Lanes to build 4 Lanes    | \$1       | \$0       | \$0       | \$0       | \$0       | \$1                          | \$0                       |                         | •          | 1   |     |
| 2496158 | SR 997/KROME AVENUE FROM MP 8.151 TO MP 10.935                          | Add 2 Lanes to build 4 Lanes    | \$3       | \$0       | \$0       | \$0       | \$0       | \$3                          | \$0                       |                         | •          | )   |     |
| 4055752 | SR 997/KROME AVENUE FROM SO. OF FLAGLER AVE TO SW 296TH ST. (BY-PAS     | Project Development & Environme | \$8       | \$0       | \$0       | \$1,725   | \$0       | \$1,733                      | \$0                       |                         | • •        | 1   |     |
| 4055753 | SR 997/KROME AVENUE FROM SR 5/US-1 TO LUCY STREET                       | Add 2 Lanes to build 4 Lanes    | \$350     | \$0       | \$0       | \$0       | \$0       | \$2                          | \$348                     |                         |            | •   |     |
| 4273691 | SR 997/KROME AVENUE FROM SW 296 STREET TO SW 232 STREET                 | Add 2 Lanes to build 4 Lanes    | \$16      | \$150     | \$100     | \$19,384  | \$18,275  | \$37,924                     | \$0                       |                         | •          | •   |     |
| 4273692 | SR 997/KROME AVENUE FROM SW 232 STREET TO SW 184TH ST/EUREKA DR.        | Add 2 Lanes to build 4 Lanes    | \$197     | \$85      | \$17,062  | \$12,800  | \$0       | \$30,144                     | \$0                       |                         | •          | •   |     |
| 4273693 | SR 997/KROME AVENUE FROM SW 184 STREET TO SW 136 STREET                 | Add 2 Lanes to build 4 Lanes    | \$2,107   | \$87      | \$8,304   | \$4,400   | \$0       | \$14,898                     | \$0                       |                         | •          | •   |     |
|         |   | ANNUAL TOTALS                   | \$692,877 | \$144,552 | \$143,378 | \$199,194 | \$100,396 | \$204,292                    | \$757,253                 | \$318,850               |            |     |     |

All Values in Thousands of "As Programmed" Dollars

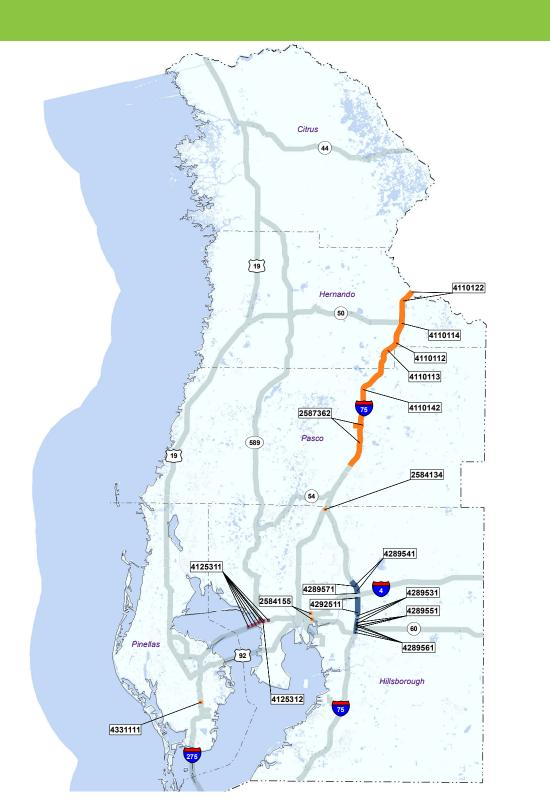




## District 7 SIS Interstate Plan



| MAP ID  | FACILITY   | DESCRIPTION                  | 2014      | 2015      | 2016     | 2017    | 2018    | TOTAL<br>DISTRICT<br>MANAGED | TOTAL<br>STATE<br>MANAGED | total<br>Local<br>Funds | PD&E<br>PE | ROW | CON |
|---------|--|------------------------------|-----------|-----------|----------|---------|---------|------------------------------|---------------------------|-------------------------|------------|-----|-----|
| 2584134 | I-275 (SR 93) @ I-75   | Modify Interchange           | \$3,175   | \$0       | \$0      | \$0     | \$0     | \$3,175                      | \$0                       |                         |            |     | •   |
| 4125311 | I-275 (SR 93) FM WEST OF SR 60/MEMORIAL TO N OF SPRUCE STREET        | Modify Interchange           | \$14      | \$0       | \$0      | \$0     | \$0     | \$14                         | \$0                       |                         |            | •   |     |
| 4125312 | I-275 (SR 93) I-275/SR 60 INTERCHANGE                                | Modify Interchange           | \$0       | \$0       | \$1      | \$9,732 | \$3,000 | \$12,733                     | \$0                       |                         | •          | •   |     |
| 4331111 | 1275(SR93/22ND AV N) FROM 22ND ST NORTH TO 19TH ST NORTH             | Modify Interchange           | \$71      | \$1,834   | \$0      | \$0     | \$0     | \$1,905                      | \$0                       |                         | •          |     | •   |
| 2584155 | I-4/SELMON XWAY FROM S OF SELMON XWAY TO I-4 (TOLL EQUIPMENT)        | Modify Interchange           | \$4,500   | \$0       | \$0      | \$0     | \$0     | \$4,500                      | \$0                       |                         |            |     | •   |
| 2587362 | I-75 (SR 93) FROM NORTH OF SR/CR 54 TO NORTH OF SR 52                | Add 2 Lanes to build 6 Lanes | \$94,962  | \$11,028  | \$6,702  | \$0     | \$0     | \$89,405                     | \$23,287                  |                         | •          | •   | •   |
| 4110112 | I-75 (SR 93) FROM PASCO/HERNANDO CO/L TO N OF US98/SR50/CORTEZ       | Add 2 Lanes to build 6 Lanes | \$13,488  | \$24,081  | \$10,000 | \$0     | \$0     | \$21,228                     | \$26,341                  |                         | •          | •   |     |
| 4110113 | I-75 (SR 93) FROM PASCO/HERNANDO CO/L TO S OF US98/SR50/CORTEZ       | Add 2 Lanes to build 6 Lanes | \$47,344  | \$0       | \$0      | \$0     | \$0     | \$46,606                     | \$739                     |                         | •          |     | •   |
| 4110114 | I-75 (SR 93) FM S OF US98/SR50/CORTEZ TO N OF US98/SR50/CORTEZ       | Add 2 Lanes to build 6 Lanes | \$505     | \$78,433  | \$0      | \$0     | \$0     | \$0                          | \$78,938                  |                         | •          |     | •   |
| 4110122 | I-75 (SR 93) FROM N OF SR 50 TO HERNANDO/SUMTER CO/L                 | Add 2 Lanes to build 6 Lanes | \$1,172   | \$24,471  | \$0      | \$0     | \$0     | \$22                         | \$25,620                  |                         | •          | •   | •   |
| 4110142 | I-75 (SR 93) FROM N OF SR 52 TO PASCO/HERNANDO CO/L                  | Add 2 Lanes to build 6 Lanes | \$59,906  | \$2,782   | \$0      | \$0     | \$0     | \$55,725                     | \$6,963                   |                         | •          | •   | •   |
| 4289531 | I-75 (SR 93A) FM WB SR60 ENTRANCE RAMP TO S OF CSX/BROADWAY AVE      | Modify Interchange           | \$1       | \$2,194   | \$0      | \$0     | \$0     | \$1                          | \$2,194                   |                         | •          |     |     |
| 4289561 | I-75 (SR 93A) FM S OF SELMON EXP OVRPSS TO N OF SR 60                | Modify Interchange           | \$1       | \$1,368   | \$0      | \$0     | \$0     | \$1,369                      | \$0                       |                         | •          |     |     |
| 4292511 | I-75 (SR 93A) FM S OF CSX/BROADWAY AVE TO EB/WB I-4 EXIT RAMP        | Add 2 Auxiliary Lanes        | \$1       | \$2,325   | \$0      | \$0     | \$0     | \$2,326                      | \$0                       |                         | •          |     |     |
| 4289551 | I-75 (SR93A)& SR 60 FM S OF SR60 @ SLIP RMP TO N OF SR 60 AT CSX BRG | Modify Interchange           | \$0       | \$1       | \$1,275  | \$0     | \$0     | \$1,276                      | \$0                       |                         | •          |     |     |
| 4289541 | 175(SR93A)NB ON-RAMP FROM EB/WB I-4 TO SOUTH OF BYPASS CANAL         | Modify Interchange           | \$1       | \$1,980   | \$0      | \$0     | \$0     | \$1,981                      | \$0                       |                         | •          |     |     |
| 4289571 | 175(SR93A)SB OFF-RMP FROM S OF BYPASS CANAL TO EB/WB I-4             | Add 1 Auxiliary Lane         | \$1       | \$1,482   | \$0      | \$0     | \$0     | \$1,483                      | \$0                       |                         | •          |     |     |
|         |  | ANNUAL TOTALS                | \$225,142 | \$151,979 | \$17,978 | \$9,732 | \$3,000 | \$243,749                    | \$164,082                 |                         |            |     |     |



| DISTRICT 7<br>First Five Years<br>Interstate Plan         |
|---|
|   |
| STRATEGIC INTERMODAL SYSTEM                               |
| Capacity Improvement Projects                             |
| Adopted Work Program                                      |
| FY 2013/2014 through FY 2017/2018<br>(as of July 1, 2013) |
| LEGEND  |
| Desired Direct  |
| Project Phase   |
| Project Development & Environment                         |
| Preliminary Engineering                                   |
| Right-Of-Way  |
| Construction  |
|   |
|   |
|   |
| - NOTES   |
| Projects color coded by highest project phase.            |
| Some projects may overlap on map.                         |
| Project costs are subject to change.                      |
| 0 5 10 20   |
| Miles   |
| HIGHWAY   |

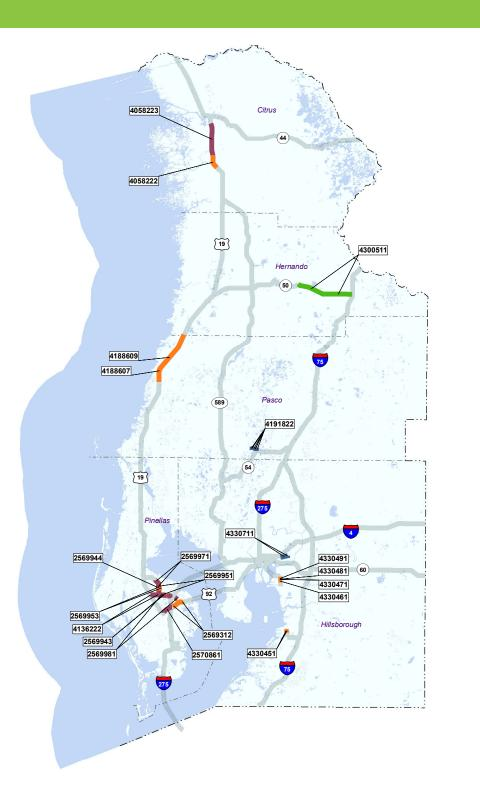


## District 7 SIS Non-Interstate Plan



| MAP ID  | FACILITY   | DESCRIPTION                     | 2014     | 2015     | 2016     | 2017    | 2018 | TOTAL<br>DISTRICT<br>MANAGED | TOTAL<br>STATE<br>MANAGED | TOTAL<br>Local<br>Funds | PD&E<br>PF | ROW | CON |
|---------|--|---------------------------------|----------|----------|----------|---------|------|------------------------------|---------------------------|-------------------------|------------|-----|-----|
| 4330711 | BROADWAY FROM US 41 TO N 62ND ST CSX INTRMD                          | Project Development & Environme | \$801    | \$0      | \$0      | \$0     | \$0  | \$0                          | \$801                     |                         | •          |     |     |
| 4136222 | CR 296(FUTURE SR690) FROM US 19 (SR 55) TO E OF ROOSEVELT/CR 296     | New Road                        | \$19,766 | \$8,388  | \$741    | \$0     | \$0  | \$5,953                      | \$12,942                  | \$10,000                | •          | •   |     |
| 4300511 | SR 50 FROM BROOKSVILLE BYPASS TO I-75                                | Project Development & Environme | \$1,001  | \$0      | \$0      | \$0     | \$0  | \$1,001                      | \$0                       |                         | •          |     |     |
| 2569951 | SR 686 FROM N OF SR 688/ULMERTON TO E OF 40TH ST                     | New Road                        | \$2,465  | \$3,986  | \$0      | \$0     | \$0  | \$6,451                      | \$0                       |                         |            | •   |     |
| 2569981 | SR 686 FROM W OF I-275 TO W OF 9TH ST N                              | New Road                        | \$344    | \$0      | \$0      | \$0     | \$0  | \$344                        | \$0                       |                         | •          | •   |     |
| 2569971 | SR 686 (ROOSEVELT) FROM 49TH ST BRIDGE TO N OF SR 688(ULMERTON)      | New Road                        | \$15,019 | \$19,064 | \$0      | \$0     | \$0  | \$34,083                     | \$0                       |                         | •          | •   |     |
| 2569953 | SR 688 (ULMERTON RD) FM E OF 49TH STREET TO W OF 38TH STREET NORTH   | Add 2 Lanes to build 6 Lanes    | \$107    | \$18,614 | \$0      | \$0     | \$0  | \$17,054                     | \$0                       | \$1,667                 | •          |     | •   |
| 2569943 | SR 690 (SR 686) FROM EAST OF 40TH ST TO EAST OF 28TH ST              | New Road                        | \$0      | \$0      | \$30,826 | \$0     | \$0  | \$30,826                     | \$0                       |                         |            |     | •   |
| 2569944 | SR 690 (SR 686) FROM EAST OF 34TH ST TO WEST OF 28TH ST              | New Road                        | \$0      | \$0      | \$3,732  | \$0     | \$0  | \$423                        | \$3,309                   |                         |            |     | •   |
| 2569312 | SR 694 (GANDY BLVD) FROM W OF 9TH ST NORTH E OF 4TH ST NORTH         | Add 4 Lanes to build 8 Lanes    | \$976    | \$0      | \$0      | \$0     | \$0  | \$0                          | \$976                     |                         |            |     | •   |
| 2570861 | SR 694 (GANDY BLVD) FROM EAST US19 (SR55) TO E OF I-275 (SR93)       | Add 2 Lanes to build 6 Lanes    | \$6,305  | \$0      | \$3,890  | \$9,000 | \$0  | \$19,194                     | \$0                       |                         | •          | •   |     |
| 4191822 | SR45 (US41) @ SR54 FROM E OF WILSON RD/SR 54 TO E OF OSPREY LN/SR 54 | New Interchange                 | \$3,219  | \$0      | \$0      | \$0     | \$0  | \$3,219                      | \$0                       |                         | •          |     |     |
| 4058222 | US 19 (SR 55) FROM W GREEN ACRES ST TO W JUMP CT                     | Add 2 Lanes to build 6 Lanes    | \$16,985 | \$0      | \$0      | \$0     | \$0  | \$14,657                     | \$0                       | \$2,328                 |            | •   | •   |
| 4058223 | US 19 (SR 55) FROM W JUMP COURT TO W FORT ISLAND TRAIL               | Add 2 Lanes to build 6 Lanes    | \$1,025  | \$6,091  | \$0      | \$0     | \$0  | \$4,855                      | \$2,260                   |                         |            | •   |     |
| 4188607 | US 19 (SR 55) FROM SR 52 TO NEW YORK AVE                             | Add Turn Lane                   | \$407    | \$0      | \$0      | \$0     | \$0  | \$65                         | \$0                       | \$342                   |            |     | •   |
| 4188609 | US 19 (SR 55) FROM SR 52 TO HERNANDO COUNTY LINE                     | Add Turn Lane                   | \$348    | \$0      | \$0      | \$0     | \$0  | \$0                          | \$0                       | \$348                   |            |     | •   |
| 4330461 | US 41 NORTHBOUND AT HARTFORD ST (WB)                                 | Modify Intersection             | \$39     | \$0      | \$0      | \$0     | \$0  | \$3                          | \$36                      |                         | •          |     | •   |
| 4330471 | US 41 NORTHBOUND AT RALEIGH (WESTBOUND)                              | Modify Intersection             | \$50     | \$0      | \$0      | \$0     | \$0  | \$13                         | \$37                      |                         | •          |     | •   |
| 4330481 | US 41 NORTHBOUND AT TOWAWAY AVE (WB)                                 | Modify Intersection             | \$47     | \$0      | \$0      | \$0     | \$0  | \$14                         | \$33                      |                         | •          |     | •   |
|         | US 41 NORTHBOUND AT S 34TH AVE (WESTBOUND)                           | Modify Intersection             | \$49     | \$0      | \$0      | \$0     | \$0  | \$14                         | \$34                      |                         | •          |     | •   |
|         | US 41 SOUTHBOUND AT PEMBROKE RD WESTBOUND                            | Modify Intersection             | \$346    | \$0      | \$0      | \$0     | \$0  | \$46                         | \$299                     |                         | •          |     | •   |
|         |  | ANNUAL TOTALS                   | \$69,299 | \$56,143 | \$39,189 | \$9,000 | \$0  | \$138,215                    | \$20,727                  | \$14,685                |            |     |     |

All Values in Thousands of "As Programmed" Dollars



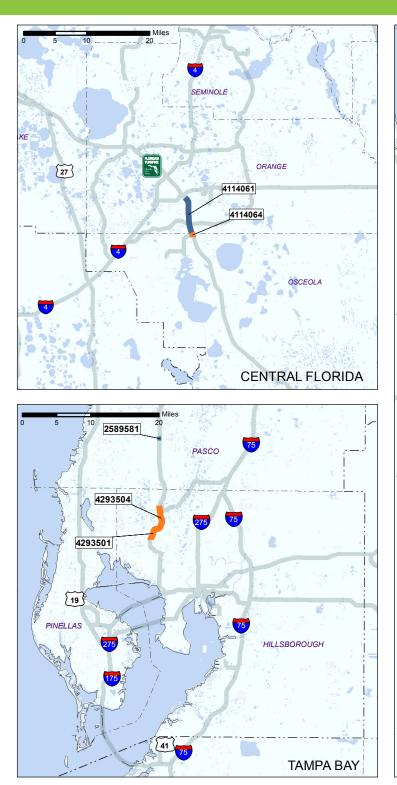
| DISTR<br>First Five<br>Non-Inte |  |                             |
|---------------------------------|--|-----------------------------|
|                                 |  |                             |
| STRATE                          | GIC INTERMOD                           | AL SYSTEM                   |
| Сара                            | city Improvement                       | t Projects                  |
| Ado                             | pted Work P                            | rogram                      |
| FY 2013                         | אל2014 through F<br>(as of July 1, 20) |                             |
| _ LEGEND                        |  |                             |
|                                 |  |                             |
| Project P                       | hase                                   |                             |
| Proj                            | ect Development                        | & Environment               |
| Prel                            | liminary Engineerii                    | ng                          |
| Rigi                            | nt-Of-Way                              |                             |
| Cor                             | struction                              |                             |
|                                 |  |                             |
|                                 |  |                             |
|                                 |  |                             |
| NOTES                           |  |                             |
| Projects color                  | r coded by highest p                   | roject phase.               |
| Some project                    | s may overlap on ma                    | ap.                         |
| Project costs                   | are subject to chang                   | je.                         |
| Ň                               | 0 5 10                                 | 20                          |
| W S E                           | Miles                                  |                             |
|                                 | HIGHWAY                                | Stategic Intermedial System |

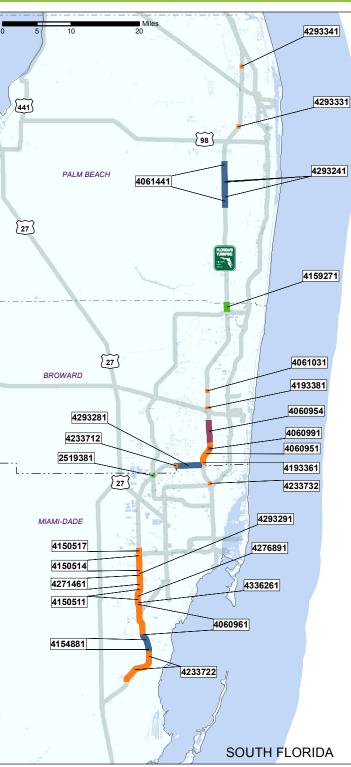


## Turnpike Enterprise SIS Plan



| MAP ID  | FACILITY  | DESCRIPTION                    | 2014      | 2015              | 2016            | 2017       | 2018           | TOTAL<br>DISTRICT<br>MANAGED | TOTAL<br>STATE<br>MANAGED | TOTAL<br>LOCAL<br>FUNDS | PD&E | PE       | CON |
|---------|---|--------------------------------|-----------|-------------------|-----------------|------------|----------------|------------------------------|---------------------------|-------------------------|------|----------|-----|
|         | BIRD RD INTERSECTION IMPROVEMENTS (HEFT MP 23)  | Modify Interchange             | \$4,563   | \$0               | \$0             | \$0        | \$0            | \$4,563                      | \$0                       |                         | •    |          | •   |
|         | GOLDEN GLADES INTCH. IMPROVEMENTS (MAINLINE SPUR MP 0X)   | Modify Interchange             | \$4,505   | \$6,000           | \$6,743         | \$63,506   | \$0<br>\$0     | \$76,249                     | \$0<br>\$0                |                         | -    | •        | • • |
|         | H.E.F.T. (SR821) / I-75 INTCHG (MP 39)  | Modify Interchange             | \$0       | \$0,000           | \$0,743         | \$03,500   | \$0<br>\$0     | \$70,249                     | \$0<br>\$0                |                         | •    | -        |     |
|         | HEFT AUXILIARY LANES FROM NW 57 AVE TO MIRAMAR TOLL PLAZA (MP 43 - 47   |                                | \$0       | \$0               | \$0             | \$0        | \$3,973        | \$3,973                      | \$0<br>\$0                |                         | -    | •        |     |
|         | HEFT/NW 57TH AVENUE INTERCHANGE IMPROVEMENT   | Modify Interchange             | \$0       | \$4.085           | \$0<br>\$0      | \$0<br>\$0 | \$3,973        | \$4,085                      | \$0<br>\$0                |                         |      | -        | •   |
|         | HEFT-SR836 EXPRESS L ANES DIRECT CONNECT RAMPS (MP 26)  | Managed Lanes                  | \$0       | \$4,085           | \$49,328        | \$0<br>\$0 | \$0<br>\$0     | \$49,328                     | \$0<br>\$0                |                         |      | -        | •   |
|         | HOLLYWOOD BLVD / TPK (SR820 / SR91) INTCHG MODIFICATION (MP 49)   | Modify Interchange             | \$0       | \$0<br>\$0        | \$49,320        | \$0<br>\$0 | \$0<br>\$1,800 | \$1,809                      | \$0<br>\$0                |                         | •    | •        | •   |
|         | KENDALL DRIVE RAMP INTERSECTION MODIFICATION (MP 49)  | Modify Interchange             | \$3,330   | \$0<br>\$0        | \$0<br>\$0      | \$0<br>\$0 | \$1,800        | \$1,809                      | \$0<br>\$0                |                         |      | <u> </u> | •   |
|         | KILLIAN PARKWAY PARTIAL INTERCHANGE NORTH ONLY (HEFT MP 19.4)   | Modify Interchange             | \$3,330   | \$0               | \$33.091        | \$0<br>\$0 | \$0<br>\$0     | \$33,091                     | \$0<br>\$0                |                         |      | •        | •   |
|         | OKEECHOBEE BLVD SOUTHBOUND RAMP IMPROVEME NT (MP99)   | Modify Interchange             | \$1,058   | \$0<br>\$0        | \$33,091        | \$0<br>\$0 | \$0<br>\$0     | \$33,091                     | \$0<br>\$0                |                         |      | -        | •   |
|         | PGA BLVD INTERCHANGE IMPROVEMENTS (TPK MP 109)  | Modify Interchange             | \$1,000   | \$0<br>\$0        | \$0<br>\$0      | \$0<br>\$0 | \$0<br>\$0     | \$1,038                      | \$0<br>\$0                |                         |      |          | •   |
|         | RIDGE RD / SUNCOAST PKWY (SR 589) INTERCHANGE   | New Interchange                | \$1,131   | \$0<br>\$0        | \$0<br>\$0      | \$0<br>\$0 | \$0<br>\$0     | \$1,131                      | \$0<br>\$0                |                         | •    | -        |     |
|         | SUNRISE BLVD / TPK INTERCHANGE MODIFICATION (SR 838 / SR 91) (MP 58)  | Modify Interchange             | \$5,366   | \$76,763          | \$0<br>\$0      | \$0<br>\$0 | \$0<br>\$0     | \$82,129                     | \$0<br>\$0                |                         | •    |          | • • |
|         |   | Add 2 Auxiliary Lanes          | \$5,300   | \$70,703          | \$0<br>\$0      | \$0<br>\$0 | \$0<br>\$961   | \$961                        | \$0<br>\$0                |                         | -    | •        |     |
|         | TPK RAMPS FROM I-595 TO GRIFFIN ROAD SB WORK  | Modify Interchange             | \$1,071   | \$0               | \$0             | \$0<br>\$0 | \$901          | \$701                        | \$1,064                   |                         |      | -        | • • |
|         | TURNPIKE AUX LANES NB FROM I-595 TO SO. OF PETERS RD. MP55.9 - 56.4   | Add 2 Auxiliary Lanes          | \$206     | \$0               | \$0<br>\$0      | \$0<br>\$0 | \$0<br>\$0     | \$0<br>\$206                 | \$1,004                   |                         |      |          | •   |
|         | TURNPIKE MOX LANES NOT ROM 1-393 TO SO. OF PETERS RD. MF35.7 - 30.4<br>TURNPIKE WIDENING OSCEOLA COUNTY LINE TO BEACHLINE, MP 249-254     | Add 2 Lanes to build 6 Lanes   | \$200     | \$0               | \$0<br>\$0      | \$0<br>\$0 | \$0<br>\$0     | \$200                        | \$0<br>\$0                |                         |      | •        |     |
|         | TURNPIKE WIDENING SOLULA COUNTY LINE TO BEACHLINE, MF 249-234<br>TURNPIKE WIDENING SOUTH OF OSCEOLA PARKWAY TO OSCEOLA COUNTY LI          |                                | \$0       | \$800             | \$0<br>\$0      | \$0<br>\$0 | \$0<br>\$0     | \$800                        | \$0<br>\$0                |                         |      | -        | •   |
|         | WIDEN HEFT - S OF KI LLIAN PKWY TO N OF SW72ST (19.4-21.87)INC EXP LANES  |                                | \$76,307  | \$0<br>\$0        | \$0             | \$0<br>\$0 | \$0<br>\$0     | \$77,141                     | \$0<br>\$0                |                         |      | •        | •   |
|         | WIDEN HEFT- N OF EUR EKA TO S OF KILLIAN PKWY (14.5-19.4) INC EXP LANES   |                                | \$45,371  | \$0               | \$034           | \$0<br>\$0 | \$0<br>\$0     | \$1,384                      | \$29,426                  | \$14,561                |      | •        | •   |
|         | WIDEN HEFT N OF SW72 TO BIRD RD)(MP21.873-23.8)(6TO10) INC EXPRESS LN   | /                              | \$64,649  | \$0               | \$0<br>\$0      | \$0<br>\$0 | \$0<br>\$0     | \$64,649                     | <u>\$29,420</u><br>\$0    | \$14,001                |      | •        | •   |
|         | WIDEN HEFT- SW 216TH ST TO N OF EUREKA DR MP11 .8-14.5 INC EXPRESS LA   | 1                              | \$350     | \$0               | \$0             | \$0        | \$0<br>\$0     | \$350                        | \$0<br>\$0                |                         |      | •        |     |
|         | WIDEN HEFT,BIRD RD - SR836(MP23.8-26) (6 TO 10 LANES) INC. EXPRESS LANE   |                                | \$350     | \$124,641         | \$0             | \$0        | \$0<br>\$0     | \$124,641                    | \$0<br>\$0                |                         |      | •        | •   |
|         | WIDEN HEFT-SW 288 ST TO SW216 ST (MP5-11.8) 4 TO6 LNS INC. EXPRESS LNS  |                                | \$0       | \$62,112          | \$0<br>\$0      | \$0<br>\$0 | \$0<br>\$0     | \$62,113                     | \$0<br>\$0                |                         |      | •        | •   |
|         |   | Add 2 Lanes to build 6 Lanes   | \$2       | \$02,112          | \$0<br>\$0      | \$0<br>\$0 | \$2,000        | \$2,000                      | <u>\$0</u><br>\$0         |                         |      | -        |     |
|         | WIDEN TER(SR91) FROM H.E.F.T. (SR821) TO N OF JOHNSON ST (6TO8 LANES)   |                                | \$0       | \$0               | \$0             | \$0        | \$2,000        | \$2,000                      | \$0<br>\$0                |                         |      | -        | •   |
|         | WIDEN TPK(SR91) FROM N OF JOHNSON ST TO GRIFFIN RD (SR818) (6T08)   | Add 2 Lanes to build 8 Lanes   | \$2       | \$0               | \$0<br>\$0      | \$0<br>\$0 | \$0<br>\$0     | \$1                          | \$0<br>\$0                |                         |      |          | •   |
|         | WIDEN TPK(SR91) FROM IN OF JOHNSON ST TO GRIFFIN RD (SR818) (8106)<br>WIDEN TPK(SR91) FROM SAWGRASS (SR869) TO PALM BEACH CTY LINE (MP 71 |                                | \$2       | \$0<br>\$0        | \$0<br>\$0      | \$0<br>\$0 | \$0<br>\$0     | \$2<br>\$1                   | \$0<br>\$0                |                         | •    | +        | -   |
|         | WIDEN TERCISEUT) FROM SAWGRASS (SR009) TO PALIM BEACH CITELINE (MP 7)<br>WIDEN VETERANS FROM S OF GUNN TO SUGARWOOD MAINLINE PLAZA (MP 9- |                                | \$61,286  | \$0<br>\$0        | \$0<br>\$0      | \$0<br>\$0 | \$0<br>\$0     | \$61,286                     | <u>\$0</u><br>\$0         |                         | -    | •        | •   |
|         | WIDEN VETERANS FROM SUGARWOOD MAINLINE PLAZA (MP 9-<br>WIDEN VETERANS FROM SUGARWOOD MAINLINE PLAZA TO VAN DYKE RD (MP                    |                                | \$250     | \$69.987          | \$0<br>\$0      | \$0<br>\$0 | \$0<br>\$0     | \$70,237                     | \$0<br>\$0                |                         |      | •        | •   |
| 4275504 |   | AUU 4 Lailes to build 8 Lailes | \$264,958 | \$344,388         | \$0<br>\$89,996 | \$63,506   | \$8.734        | \$726.529                    | \$0<br>\$30,490           | \$14,561                |      |          |     |
|         |   | ANNUAL TUTALS                  | \$204,938 | <b>\$</b> 544,508 | \$09,990<br>\$  | \$03,300   | -\$0,734       | \$720,329                    | \$30,490                  | \$14,301                |      |          |     |











| MAP ID  | D FACILITY   | DESCRIPTION    | 2014     | 2015     | 2016     | 2017     | 2018     | TOTAL<br>STATE<br>MANAGED | TOTAL<br>LOCAL<br>FUNDS | PD&E<br>PE | ROW<br>CON | GRANT |
|---------|--|----------------|----------|----------|----------|----------|----------|---------------------------|-------------------------|------------|------------|-------|
| Aviat   | ion Capacity Improvements  |                |          |          |          |          |          |                           |                         |            |            |       |
| 4314131 | 1 SOUTHWEST FLORIDA INTERNATIONAL AIRPORT CAPITAL IMPROVEMENT        | AIRPORTS       | \$0      | \$0      | \$0      | \$1,750  | \$0      | \$875                     | \$875                   | •          |            |       |
| 4184251 | 1 SOUTHWEST FLORIDA INTERNATIONAL AIRPORT MIDFIELD ENTRANCE ROAD     | INTERMODAL     | \$0      | \$2,917  | \$0      | \$0      | \$0      | \$2,917                   |                         | •          |            |       |
| 4206521 | 1 SOUTHWEST FLORIDA INT'L ARP - PARALLEL RUNWAY 6R/24L PHASE I       | RUNWAYS        | \$7,259  | \$6,000  | \$8,000  | \$0      | \$16,542 | \$8,271                   | \$29,529                | •          |            |       |
| 4283631 | 3 NORTHWEST FL BEACHES INTERNATIONAL AIRPORT CONST CROSSWIND RUNWAY  | RUNWAYS        | \$20,000 | \$0      | \$0      | \$0      | \$0      | \$10,000                  | \$10,000                | •          |            |       |
| 4283633 | 3 NORTHWEST FL BEACHES INTERNATIONAL AIRPORT EXPAND TERMINAL APRON   | APRON          | \$0      | \$0      | \$0      | \$0      | \$2,600  | \$1,300                   | \$1,300                 | •          |            |       |
| 4296092 | 3 PENSACOLA GULF COAST REGIONAL AIRPORT                              | AIRPORTS       | \$0      | \$0      | \$0      | \$0      | \$3,000  | \$1,500                   | \$1,500                 | •          |            |       |
| 4296093 | 3 PENSACOLA GULF COAST REGIONAL AIRPORT                              | AIRPORTS       | \$0      | \$0      | \$0      | \$0      | \$851    | \$176                     | \$675                   | •          |            |       |
| 4077041 | 4 FORT LAUDERDALE - HOLLYWOOD INTERNATIONAL RUNWAY 9R/27L EXTENSION  | RUNWAYS        | \$10,500 | \$22,858 | \$30,525 | \$27,397 | \$0      | \$27,775                  | \$63,506                | •          |            |       |
| 4332751 | 5 BREVARD-MELB INTL MULTI-MODAL CARGO FACILIT Y                      | CARGO          | \$0      | \$0      | \$0      | \$0      | \$600    | \$300                     | \$300                   | •          |            |       |
| 4312021 | 5 BREVARD-MELBOURNE IN T'L CONSTRUCT TAXIWAY J & RUNWAY 9L EXTENSION | TAXIWAYS       | \$0      | \$0      | \$0      | \$2,000  | \$0      | \$1,000                   | \$1,000                 | •          |            |       |
| 4312011 | 5 ORANGE-ORLANDO INT'L DOWDEN ROAD EXTENSION                         | ACCESS         | \$0      | \$0      | \$0      | \$0      | \$30,000 | \$15,000                  | \$15,000                | •          |            |       |
| 4183181 | 5 ORANGE-ORLANDO INT'L INTERIM WIDENING OF SOUTH ACCESS ROAD         | ACCESS         | \$0      | \$10,579 | \$0      | \$0      | \$0      | \$7,515                   | \$3,064                 | •          |            |       |
| 4332781 | 5 SEMINOLE-ORL SANFORD EXTEND RUNWAY 18-36                           | RUNWAYS        | \$0      | \$0      | \$0      | \$0      | \$8,800  | \$4,400                   | \$4,400                 | •          |            |       |
| 4332731 | 5 VOLUSIA-DAY BCH INTL REALIGN AIRPORT ENTRANCE                      | RELOCATION     | \$0      | \$0      | \$0      | \$0      | \$5,000  | \$2,500                   | \$2,500                 | •          |            |       |
| 4332701 | 5 VOLUSIA-DAY BCH INTL TRANSPORTATION LOOP ROAD                      | ACCESS         | \$0      | \$0      | \$0      | \$0      | \$5,500  | \$2,750                   | \$2,750                 | •          |            |       |
| 4315371 | 5 VOLUSIA-DAYTONA BCH REALIGN BELLEVUE AVENUE                        | RELOCATION     | \$0      | \$0      | \$0      | \$0      | \$5,000  | \$2,500                   | \$2,500                 | •          |            |       |
| 4292711 | 6 MIAMI INT'L AIRPORT PERIMETER ROAD WIDENING & REALIGNMENT          | ACCESS         | \$0      | \$0      | \$100    | \$3,864  | \$11,072 | \$5,536                   | \$9,500                 | •          |            |       |
| 4208081 | 7 TAMPA INTERNATIONAL AIRPORT  | TAXIWAYS       | \$0      | \$0      | \$10,800 | \$0      | \$0      | \$5,400                   | \$5,400                 | •          |            |       |
| 4313001 | 7 TAMPA INTERNATIONAL AIRPORT  | AIRPORTS       | \$0      | \$0      | \$0      | \$10,000 | \$0      | \$5,000                   | \$5,000                 | •          |            |       |
| 4333391 | 9 SPACEPORT LAUNCH SUPPORT FACILITY IMPROVEMENTS                     | LAUNCH COMPLEX | \$0      | \$0      | \$10,000 | \$5,000  | \$5,000  | \$20,000                  |                         | •          |            |       |
|         |  | ANNUAL TOTALS  | \$37,759 | \$42,354 | \$59,425 | \$50,011 | \$93,965 | \$124,715                 | \$158,799               |            |            |       |

All Values in Thousands of "As Programmed" Dollars





| MAP ID  | D  | FACILITY  | DESCRIPTION          | 2014     | 2015      | 2016    | 2017     | 2018     | TOTAL<br>STATE<br>MANAGED | TOTAL<br>LOCAL<br>FUNDS | PD&E | PE | CON | GRANT |
|---------|----|---|----------------------|----------|-----------|---------|----------|----------|---------------------------|-------------------------|------|----|-----|-------|
| Rail (  | Ca | apacity Improvements  |                      |          |           |         |          |          |                           |                         |      |    |     |       |
| 4313561 | 1  | S CENTRAL FL EXPRESS BRIDGE UPGRADES                                  | BRIDGE               | \$0      | \$7,820   | \$0     | \$0      | \$0      | \$3,910                   | \$3,910                 |      |    |     | •     |
| 4335151 | 1  | S. CENTRAL FLORIDA EXPRESS INTERCHANGE TRACK S                        | TRACK UPGRADE        | \$0      | \$0       | \$0     | \$5,000  | \$0      | \$3,750                   | \$1,250                 |      |    |     | •     |
| 4206761 | 1  | SOUTHWEST FLORIDA RAIL CORRIDOR                                       | PRESERVE             | \$0      | \$3,062   | \$0     | \$0      | \$0      | \$3,062                   |                         |      |    | •   |       |
| 4314501 | 2  | FEC SIS FOR R/R BOWDEN INTERMODAL YARD IMPROVEMENTS                   | RAIL YARD            | \$0      | \$14,360  | \$0     | \$0      | \$0      | \$7,180                   | \$7,180                 |      |    |     | •     |
| 4126487 | 2  | JAXPORT-INTERMODAL CONTAINER TRANSFER FACILITY RAIL IMPROVEMENT       | INTERMODAL           | \$15,000 | \$0       | \$0     | \$0      | \$0      | \$10,000                  | \$5,000                 |      |    |     | •     |
| 4181843 | 3  | BAY LINE R/R TRACK UPGRADE  | TRACK UPGRADE        | \$8,578  | \$0       | \$0     | \$0      | \$0      | \$6,434                   | \$2,145                 |      |    |     | •     |
| 4187342 | 4  | FEC SIS FOR R/R FROM HYPOLUXO TO VILLA RICA                           | DOUBLE TRACK         | \$0      | \$37,764  | \$0     | \$0      | \$0      | \$18,882                  | \$18,882                |      |    |     | •     |
| 4170315 | 4  | SFECC CORRIDOR TRANSIT ALT, FROM MIAMI TO POMPANO BEACH               | PASSENGER RAIL       | \$7,000  | \$0       | \$0     | \$0      | \$0      | \$7,000                   |                         |      | •  |     |       |
| 4170316 | 4  | SFECC CORRIDOR TRANSIT ALT, FROM POMPANO BEACH TO WEST PALM BEACH     | PASSENGER RAIL       | \$7,350  | \$0       | \$0     | \$0      | \$0      | \$7,350                   |                         |      | •  |     |       |
| 4170317 | 4  | SFECC CORRIDOR TRANSIT ALT, FROM WEST PALM BEACH TO JUPITER           | PASSENGER RAIL       | \$3,150  | \$0       | \$0     | \$0      | \$0      | \$3,150                   |                         |      | •  |     |       |
| 4304581 | 4  | SFRTA/TRI-RAIL BOCA RATON NEW STATION                                 | RAIL                 | \$0      | \$0       | \$0     | \$1,500  | \$8,500  | \$1,500                   | \$8,500                 | •    |    |     |       |
| 4312471 | 6  | FEC MIAMI FREIGHT FORWARDING YARD                                     | RAIL YARD            | \$0      | \$0       | \$0     | \$0      | \$7,076  | \$3,538                   | \$3,538                 |      |    |     | •     |
| 4335111 | 6  | NE 203 ST & NE 215 ST INTERSECTION IMPROVMTS BTWN US-1 & W. DIXIE HWY | PASSING TRACK/SIDING | \$2,000  | \$0       | \$3,600 | \$0      | \$0      | \$5,600                   |                         |      | •  | ,   |       |
| 4294871 | 6  | SFRTA FROM HIALEAH MARKET TRI- RAIL STATION TO MIC                    | RAIL                 | \$0      | \$0       | \$0     | \$15,000 | \$6,000  | \$15,000                  | \$6,000                 | •    |    |     |       |
| 4301271 | 9  | FEC TRACK UPGRADE   | TRACK UPGRADE        | \$18,129 | \$0       | \$0     | \$0      | \$0      | \$18,129                  |                         | •    |    |     |       |
| 4301261 | 9  | FEC/AMTRAK PASSENGER SERVICE  | PASSENGER RAIL       | \$0      | \$100,000 | \$0     | \$0      | \$0      | \$100,000                 |                         | •    |    |     |       |
|         |    |   | ANNUAL TOTALS        | \$61,207 | \$163,006 | \$3,600 | \$21,500 | \$21,576 | \$214,485                 | \$56,405                |      |    |     |       |

All Values in Thousands of "As Programmed" Dollars





| Map ID  | D FACILITY   | DESCRIPTION              | 2014     | 2015     | 2016       | 2017     | 2018     | TOTAL<br>STATE<br>MANAGED | TOTAL<br>LOCAL<br>FUNDS | PD&E | PE<br>Row | CON  | GRANT    |
|---------|--|--------------------------|----------|----------|------------|----------|----------|---------------------------|-------------------------|------|-----------|------|----------|
| Seap    | ort Capacity Improvements  |                          |          |          |            |          |          |                           |                         |      |           |      |          |
| 4225901 | 1 PORT MANATEE CAPITAL IMPROVEMENTS COLD STORAGE WAREHOUSE           | SEAPORT                  | \$1,638  | \$14,537 | \$477      | \$0      | \$0      | \$2,500                   | \$14,152                | •    |           |      |          |
|         | 1 PORT MANATEE RAIL TO DOCKSIDE CAPITAL IMPROVEMENTS                 | SEAPORT                  | \$0      | \$0      | \$0        | \$0      | \$4,000  | \$2,000                   | \$2,000                 | •    |           |      |          |
|         | 2 JAXPORT PHASE II - TRA PAC CONTAINER TERMINAL PROJECT              | SEAPORT CAPACITY PROJECT | \$20,000 | \$0      | \$0        | \$0      | \$0      | \$18,000                  | \$2,000                 | •    |           |      |          |
| 4314491 | 2 JAXPORT-TALLEYRAND RECONSTRUCTION OF WHARF/ BULKHEADS-PH2/CONCRET  | SEAPORT                  | \$0      | \$0      | \$0        | \$18,000 | \$0      | \$9,000                   | \$9,000                 | •    |           |      |          |
|         | 2 PORT OF FERNANDINA BERTH DREDGING                                  | SEAPORT BERTH            | \$0      | \$0      | \$0        | \$0      | \$4,867  | \$3,650                   | \$1,217                 | •    |           |      |          |
| 4332891 | 2 PURCHASE OF NEW CRANE JAXPORT ICTF                                 | SEAPORT CAPACITY PROJECT | \$0      | \$0      | \$0        | \$0      | \$12,000 | \$6,000                   | \$6,000                 | •    |           |      |          |
| 4283646 | 3 PORT OF PANAMA CITY BERTH 3 DREDGING                               | SEAPORT BERTH            | \$0      | \$0      | \$0        | \$0      | \$2,700  | \$1,350                   | \$1,350                 | •    |           |      |          |
| 4181822 | 3 PORT OF PANAMA CITY DREDGING                                       | DRCHAN                   | \$0      | \$0      | \$0        | \$3,000  | \$0      | \$1,500                   | \$1,500                 | •    |           |      |          |
| 4301231 | 4 PORT EVERGLADES NEW BULKHEAD AT BERTHS 9 AND 10                    | SEAPORT                  | \$6,000  | \$0      | \$0        | \$0      | \$0      | \$3,000                   | \$3,000                 | •    |           |      |          |
| 4333001 | 4 PORT EVERGLADES POST PANAMAX CRANE FOR ICTF                        | SEAPORT CAPACITY PROJECT | \$0      | \$0      | \$0        | \$0      | \$12,000 | \$6,000                   | \$6,000                 | •    |           |      |          |
| 4305961 | 4 PORT EVERGLADES SOUTHPORT TURNING NOTCH EXPANSION                  | SEAPORT                  | \$0      | \$17,218 | \$0        | \$18,000 | \$0      | \$19,000                  | \$16,218                | •    |           |      |          |
| 4312031 | 5 BREVARD-CANAVERAL PO RT AUTHORITY WEST TURN BASIN CHANNEL WIDENING | DRCHAN                   | \$27,733 | \$0      | \$0        | \$0      | \$0      | \$10,000                  | \$17,733                | •    |           |      |          |
| 4332801 | 5 BREVARD-PORT CANAVER AL DEVELOP ON PORT RAIL ACCESS                | ACCESS                   | \$0      | \$0      | \$0        | \$0      | \$10,000 | \$5,000                   | \$5,000                 | •    |           |      |          |
| 4225332 | 5 PORT CANAVERAL NORTH SIDE DEVELOPMENT CONTAINER YARD EXPANSION     | SEAPORT CONTAINER YARD   | \$0      | \$19,500 | \$0        | \$0      | \$0      | \$9,750                   | \$9,750                 | •    |           |      |          |
| 4311261 | 6 PORT OF MIAMI FROM PORT OF MIAMI (POM) TO POST PANAMAX CRANES      | SEAPORT                  | \$5,000  | \$0      | \$0        | \$1,374  | \$12,000 | \$6,000                   | \$12,374                | •    |           |      |          |
| 2544522 | 6 PORT OF MIAMI SOUTH FISHERMAN'S CHANNEL                            | DRCORR                   | \$39,465 | \$0      | \$0        | \$0      | \$0      | \$886                     | \$38,579                | •    |           |      |          |
| 4313021 | 7 PORT OF TAMPA  | SEAPORT                  | \$0      | \$0      | \$0        | \$6,250  | \$0      | \$5,000                   | \$1,250                 | •    |           |      |          |
| 4228262 | 7 PORT OF TAMPA CONTAINER YARD IMPROVEMENTS                          | SEAPORT CONTAINER YARD   | \$0      | \$20,800 | \$0        | \$0      | \$0      | \$10,400                  | \$10,400                | •    |           |      |          |
| 4332401 | 7 TAMPA PORT AUTHORITY   | SEAPORT                  | \$0      | \$0      | \$0        | \$0      | \$10,000 | \$5,000                   | \$5,000                 | •    |           |      |          |
|         |  | ANNUAL TOTALS            | \$99,836 | \$72,055 | \$477      | \$46,624 | \$67,567 | \$124,036                 | \$162,523               |      |           |      |          |
| Trans   | sit Capacity Improvements  |                          |          |          |            |          |          |                           |                         |      |           |      |          |
| 4314081 | 1 SOUTHWEST FLORIDA MULTIMODAL CORRIDOR STUDY                        | PTO STUDIES              | \$0      | \$0      | \$0        | \$500    | \$0      | \$500                     |                         | •    |           |      |          |
| 4297671 | 4 SFRTA LAYOVER MAINTENANCE FACILITY W/RTA                           | RAIL YARD                | \$0      | \$0      | \$0        | \$0      | \$5,900  | \$5,900                   |                         | •    |           |      |          |
| 4129948 | 5 CENTRAL FLORIDA COMMUTER RAIL SYSTEM OPERATIONS AND MAINTENANC     | PASSENGER RAIL           | \$13,471 | \$10,858 | \$20,141   | \$22,047 | \$22,637 | \$32,768                  | \$56,385                | •    |           |      |          |
| 4313351 | 7 I-75 FROM MANATEE/SARASOTA TO WESLEY CHAPEL                        | PTO STUDIES              | \$0      | \$0      | \$0        | \$1,620  | \$0      | \$1,620                   |                         | •    |           |      |          |
| 4313591 | 7 USF TO WESLEY CHAPEL SIS TRANSIT PROJECT                           | PTO STUDIES              | \$0      | \$0      | \$0        | \$2,780  | \$0      | \$2,780                   |                         | •    |           |      | -        |
|         | 7 WESTSHORE TO INVERNESS SIS TRANSIT PROJECT                         | PTO STUDIES              | \$0      | \$0      | \$0        | \$1,620  | \$0      | \$1,620                   |                         | •    |           |      | -        |
|         |  | ANNUAL TOTALS            | \$13,471 | \$10,858 | \$20,141   | \$28,567 | \$28,537 | \$45,188                  | \$56,385                |      |           |      |          |
| Multi   | -Modal Capacity Improvements   |                          |          |          |            |          |          |                           |                         |      |           |      |          |
| 4314141 | 1 ROSA PARKS DOWNTOWN INTERMODAL CAPACITY IMPROVEMENTS               | INTERMODAL               | \$0      | \$0      | \$0        | \$0      | \$6,000  | \$6,000                   |                         |      |           |      |          |
|         | 5 CENTRAL FLORIDA COMMUTER RAIL SYSTEM                               | PASSENGER RAIL           | \$4,289  | \$0      | \$0        | \$0      | \$0      | \$2,145                   | \$2,145                 |      | •         | ,    |          |
|         |  | ANNUAL TOTALS            | \$4,289  | \$0      | \$0<br>\$0 | \$0      | \$6.000  | \$8,145                   | \$2,145                 |      | anim a    | أحصف | <b>e</b> |

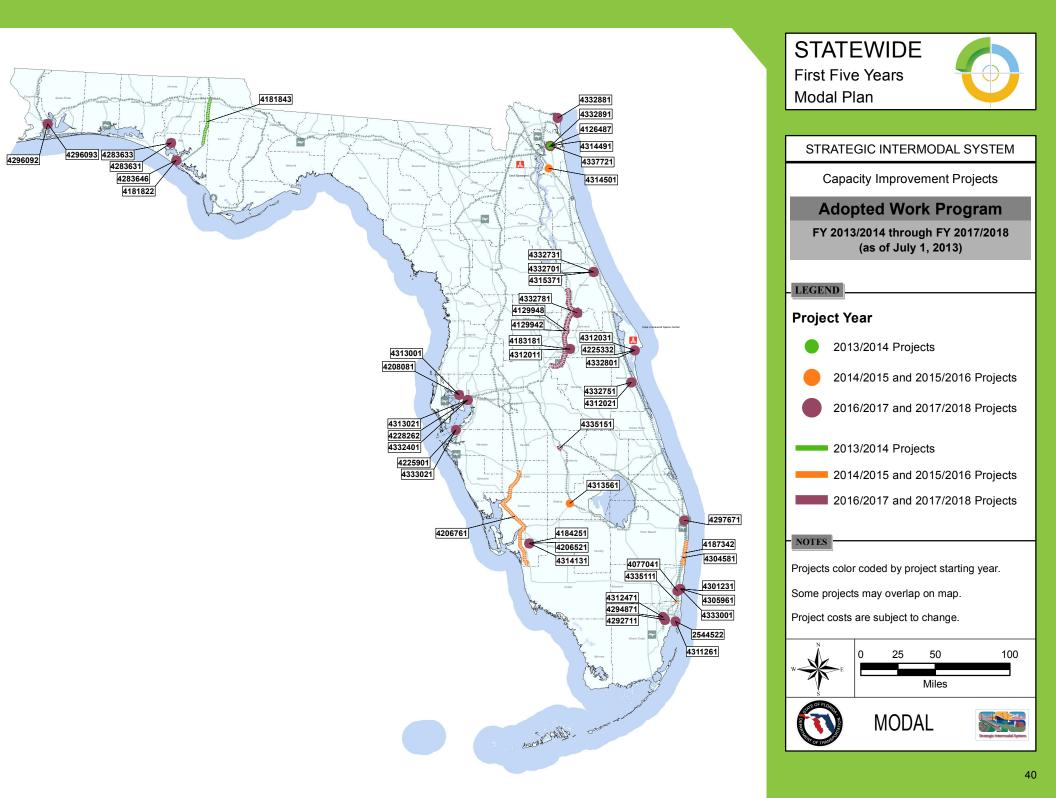
#### All Values in Thousands of "As Programmed" Dollars





| MAP ID D FACILITY   | DESCRIPTION    | 2014     | 2015     | 2016    | 2017    | 2018     | TOTAL<br>STATE<br>MANAGED | TOTAL<br>LOCAL<br>FUNDS | PD&E<br>PE | ROW | CON<br>GRANT |
|---|----------------|----------|----------|---------|---------|----------|---------------------------|-------------------------|------------|-----|--------------|
| Modal Reserve Capacity Improvements   |                |          |          |         |         |          |                           |                         |            |     |              |
| Statewide 9 SIS MODAL CAPACITY RESERVE (ITEMSEG #4167863, #4167864, AND #4167865) | FUNDING ACTION | \$67,085 | \$16,365 | \$2,028 | \$6,584 | \$13,909 | \$105,969                 |                         |            |     | •            |
|   | ANNUAL TOTALS  | \$67,085 | \$16,365 | \$2,028 | \$6,584 | \$13,909 | \$105,969                 |                         |            |     |              |

All Values in Thousands of "As Programmed" Dollars



This Page is intentionally left blank



State of Florida Department of Transportation Intermodal Systems Development Systems Planning Office http://www.dot.state.fl.us/planning/systems/