Welcome

The City of Wilton Manors TRANSPORTATION MASTER PLAN







JOIN US to learn more and share your thoughts about proposed improvements to sidewalks, bike facilities, and roadways in Wilton Manors.

STAY INFORMED



BrowardMPO.org/Plans/ City-of-Wilton-Manors



Have a comment or question? Contact (954) 390-2103 or PLANDI@WiltonManors.org

















Meeting Purpose:

We want to hear from you

- Where are improvements needed
- ☐ What type of improvements are needed
- Which improvements are needed now and which are needed in the future

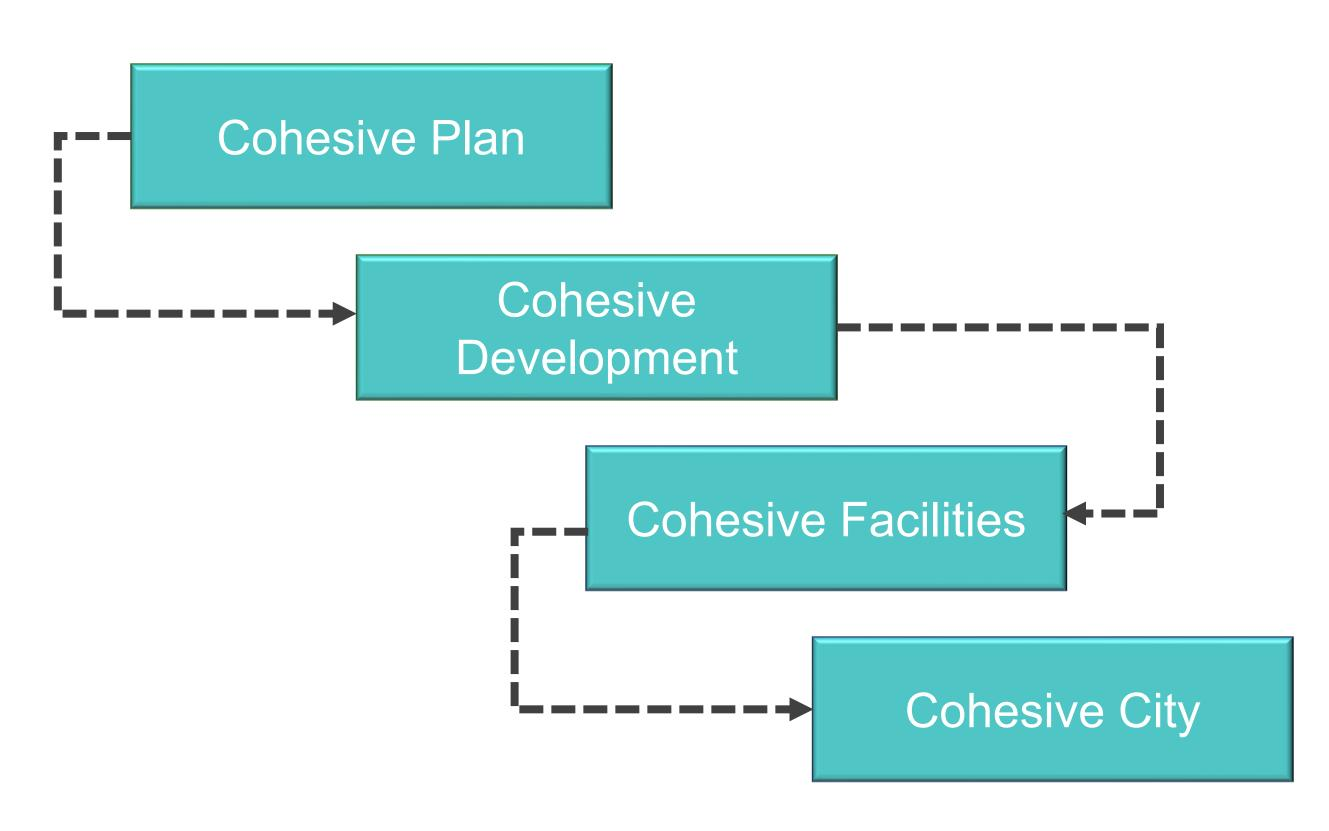
Some of our questions....

- ✓ Where would you like to be able walk (or bike) to in the City?
- ✓ What are your biggest concerns about walking and biking in Wilton Manors?
- ✓ Do you feel comfortable crossing the "big" roads in the City?
- ✓ Do you have a favorite walking or biking route?
- ✓ Do you ride Broward County Transit?
- ✓ What road(s) do you think the City should prioritize?

Plan Vision:

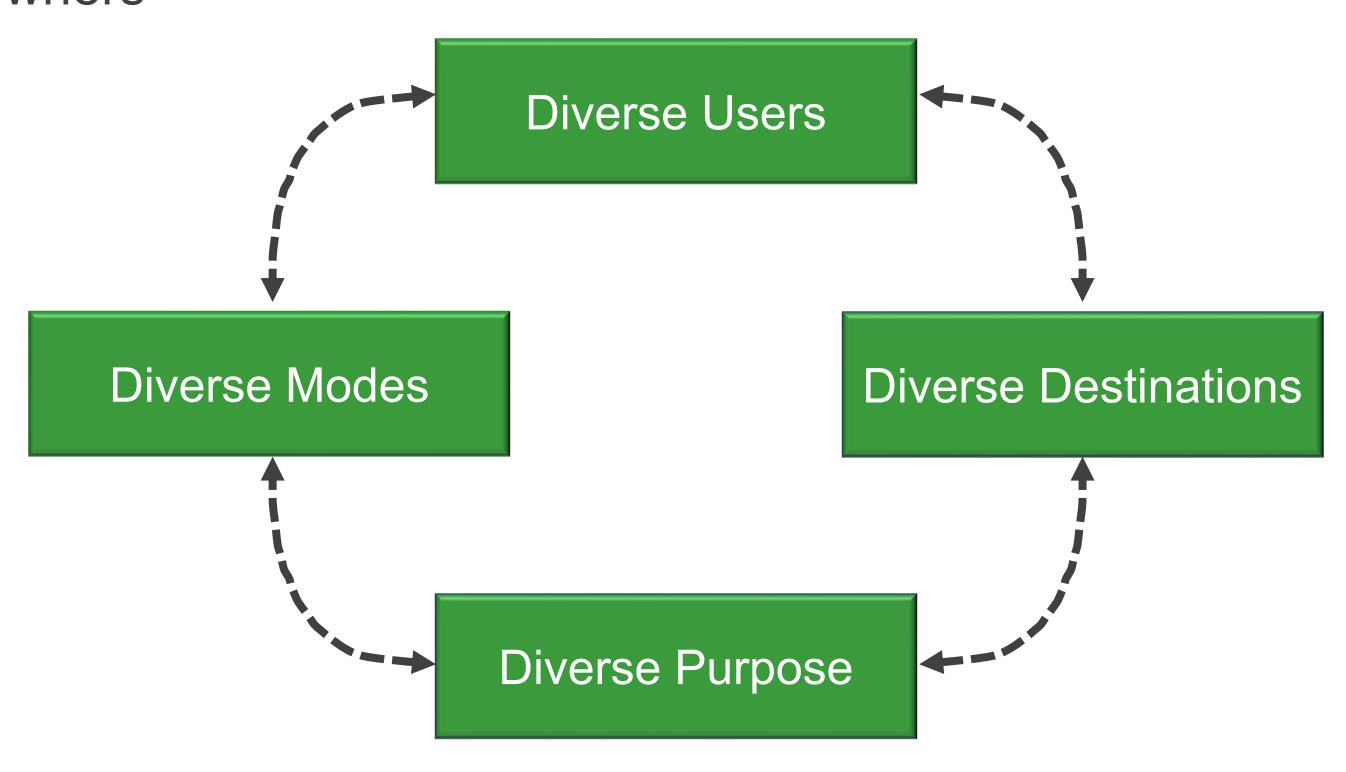
- ✓ Develop multimodal facilities
- ✓ Create a cohesive community
- ✓ Address the diverse needs of residents, visitors, and business owners
- ✓ Improve safety, walkability, quality of life, and economic development
- ✓ Safe, comfortable, and convenient walking and biking networks
- ✓ Facilities for both daytime and nighttime usage
- ✓ Identify specific transportation projects
- ✓ Assist the City in prioritizing effective transportation investments in the short, mid, and long-term

✓ Create a cohesive community



Plan Vision:

✓ Address the diverse needs of residents, visitors, and business owners



FAQ #1:

Q. What is a Transportation Master Plan?

A. The Plan will identify *multimodal* facilities that improve safety, comfort, and convenience for *all* roadways users, including pedestrians, bicyclists, transit riders, and automobile users.

Q. Why is the City developing a Transportation Master Plan?

A. The City wants to ensure the roadways in Wilton Manors are safe for all roadway users. It will also help the City prioritize improvements.

Q. What type of recommendations will the Plan have?

A. The recommendations *may* include wide sidewalks or shared-use paths, high-visibility or raised crosswalks, roundabouts, signage, pedestrian-scale lighting, bicycle facilities, ADA-compliant curb ramps, intersection safety improvements, and other improvements to improve safety, comfort, and convenience.

Q. When will the Plan be complete?

A.The Plan will be completed by Spring 2024

Q. Where will the projects be located?

A. The Plan will identify recommendations for a select set of roadways in the City. The roadways will be selected based on feedback from community members and City Staff. A map of the roadways will be posted on the project website.

Q. How much will the projects cost?

A. The project costs are unknown at this time. However, the final plan will include planning-level cost estimates.

Q. Will there be other Community Meetings?

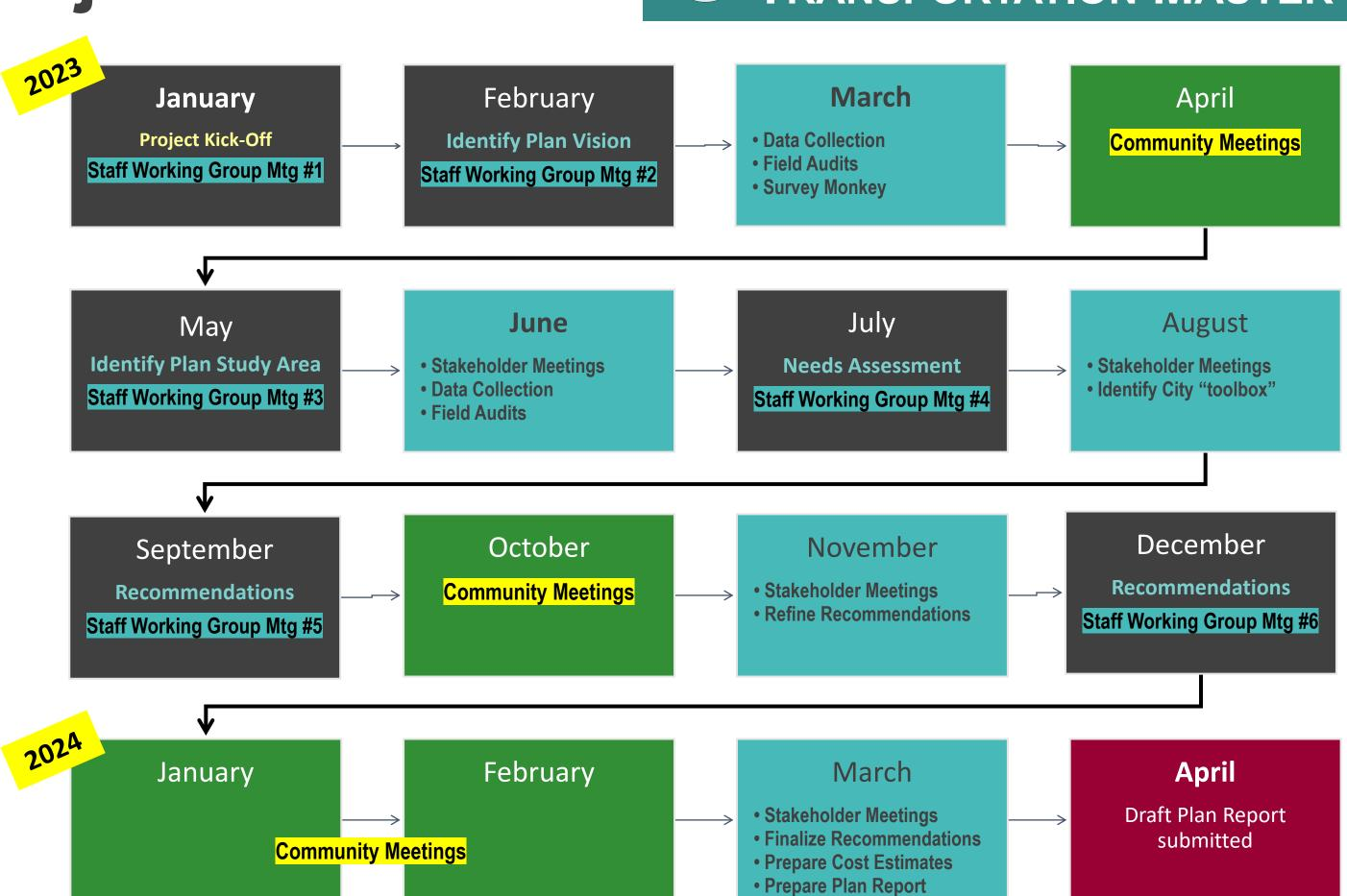
A. Yes. The City is planning to host community meetings in October 2023 and February 2024.

Q. How can I find out more information?

A. There is a dedicated project website with the project information. https://www.browardmpo.org/plans/city-of-wilton-manors



Project Schedule

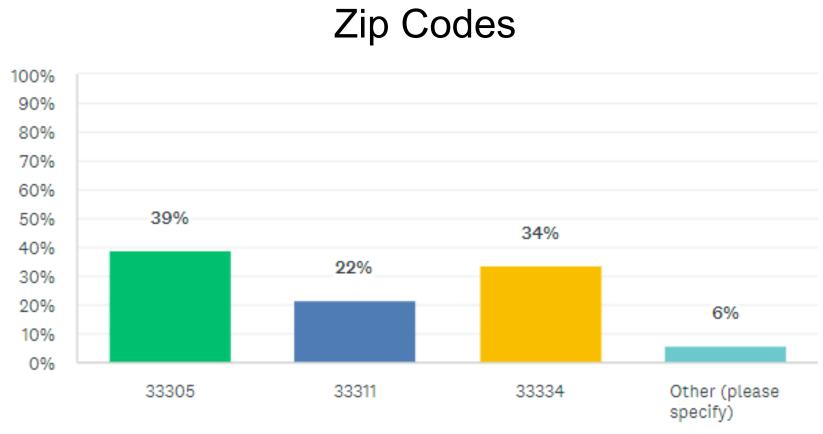


Survey Monkey so far....



As of April $10^{th} = 435$ Surveys



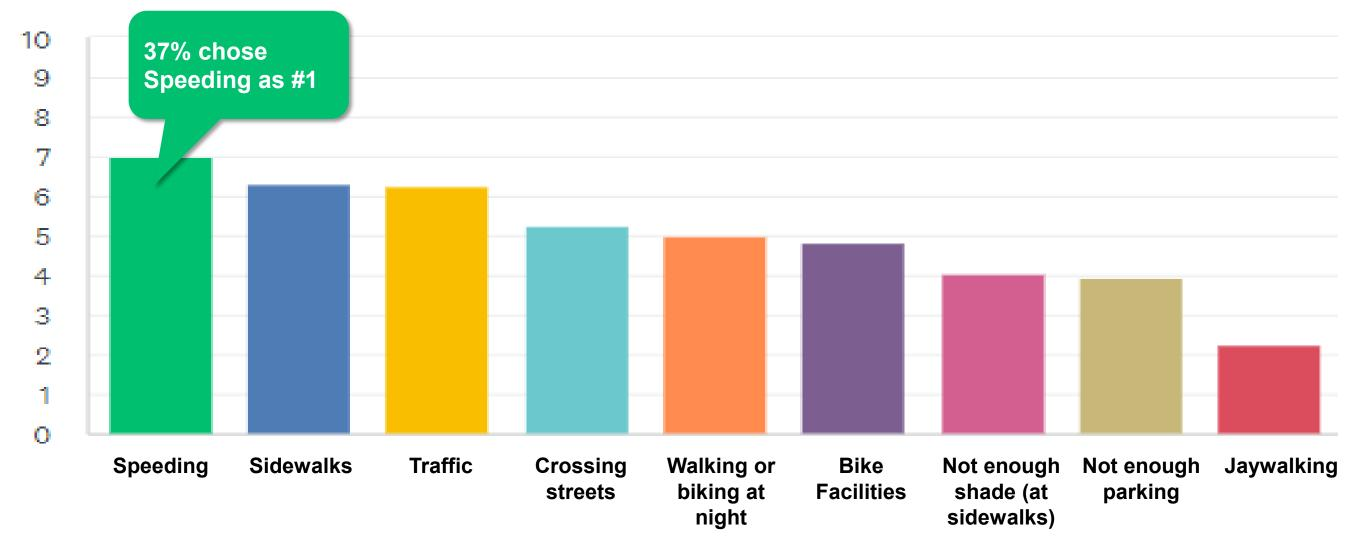




so far....

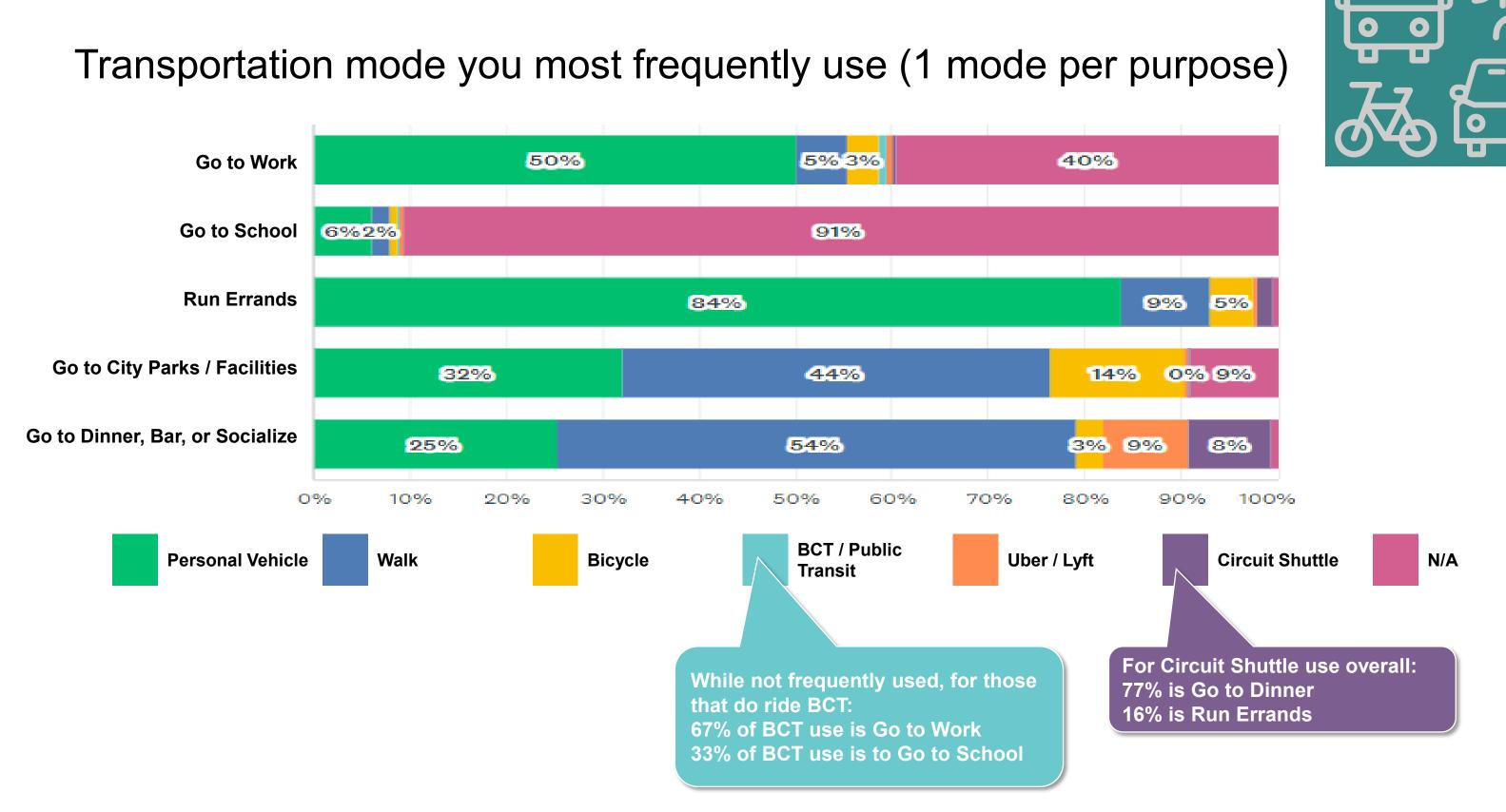
Please rank in order your biggest concerns about transportation in Wilton Manors (1 is biggest concern)







so far....

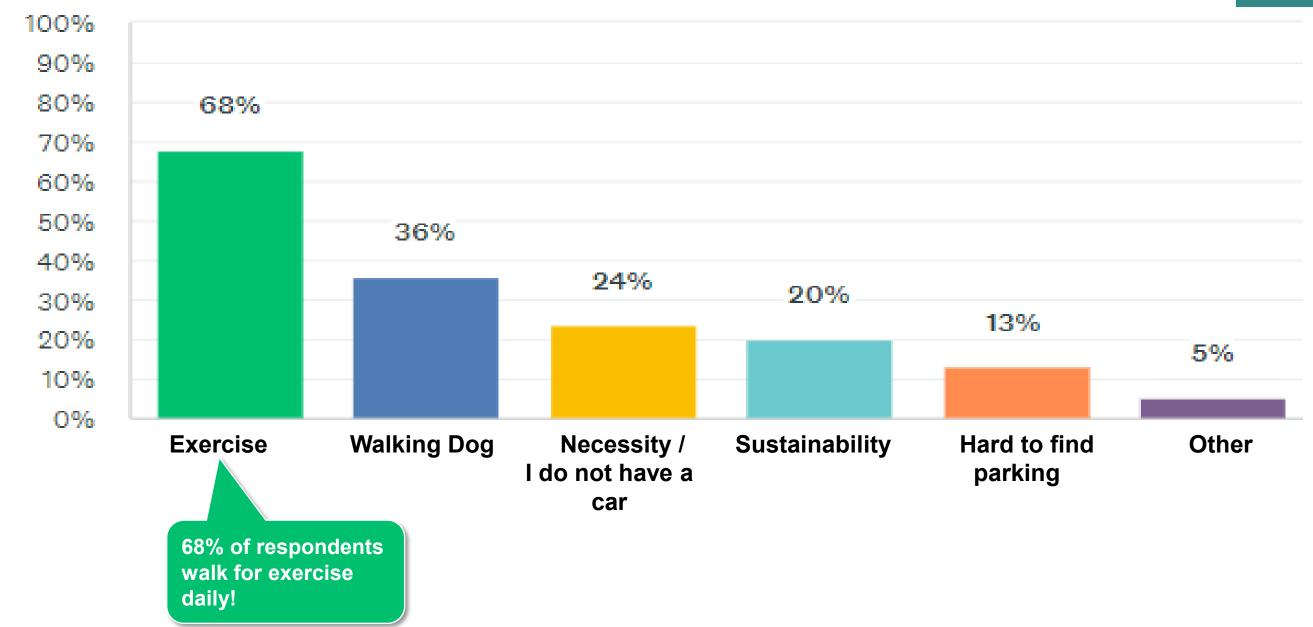




so far....

On a <u>daily</u> basis, what is your main purpose for walking? (select all that apply)





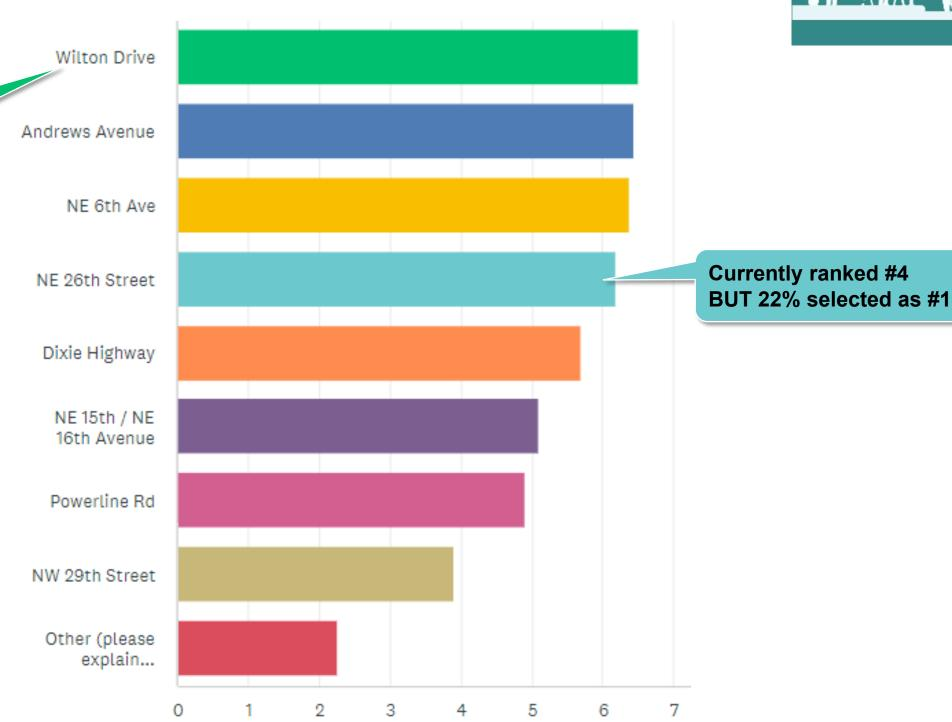
Currently ranked #1 25% selected as #1



so far....

Rank in order the streets you would like to have better walkability

(1 being highest priority)





so far....

Rank in order the locations in Wilton Manors you would like to be able to walk or bike to. (1 being highest priority)

