





Agenda

- Since we last met.....
- Next Steps
- Overview of 2 Alternatives
- Additional Improvements
- Improvements for Residential Area (SW 9 Av to SW 4 Av)

Meeting Goals:

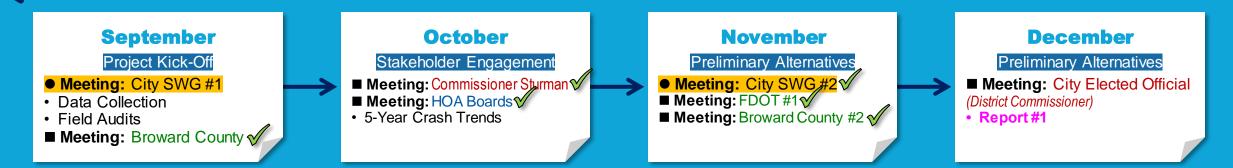
- ✓ Discuss Current Status
- ✓ Discuss January 11th Community Meeting
- ✓ Hear Feedback on the alternatives







Şince we last met.....

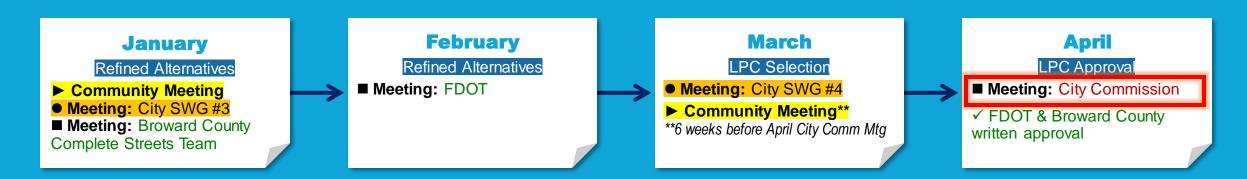


Accomplishments to date:

- ✓ 2 meetings with City Staff Working Group
- ✓ 2 meetings with Broward County Staff
- √ 1 meeting with FDOT Staff
- ✓ 2 meetings with Stakeholders: Broward Health & Barron Development
- ✓ Developed 2 Preliminary Alternatives
- ✓ Refined the 2 Preliminary Alternatives
- ✓ Reviewed BCR Plans / Attended BCP Public Meeting
- ✓ Scheduled Community Meeting (January 11th)
- ✓ Scheduled presentation to Broward County Complete Streets Team (January 17th)



Next Steps



January Community Meeting Logistics:

- January 11, 2024
- Meeting Location?
- Meeting to begin at 6:00 p.m.
- Brief Presentation
- 4 Stations: (1) SW 9 Av to SW 4 Av; (2) SW 4 Av to FEC;
 (3) FEC to SE 3 Av; & (4) SE 3 Av to US1
- Residents can provide comments at meeting
- Residents will Vote for preferred Alternative using SurveyMonkey
 - One week deadline for voting
 - Information about the Alternatives will also be available on MPO webpage



17th Street: 2 Alternatives

Alternative 1:

Raised Bike Lane on both sides of roadway

- More conventional bike facility design
- Fewer disruptions with Trees & Utilities
- Lower cost (compared to Alt. 2)



Alternative 2:

Raised 2-way Cycle Track on south side of roadway

- Dedicated Pedestrian / Bike space on one side of roadway
- Direct access for all bicyclists to Croissant Park and Elementary School









SW 4 Ave to US-1 Alternative 1

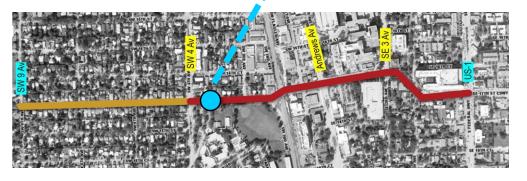
Raised bike lane on both sides of roadway

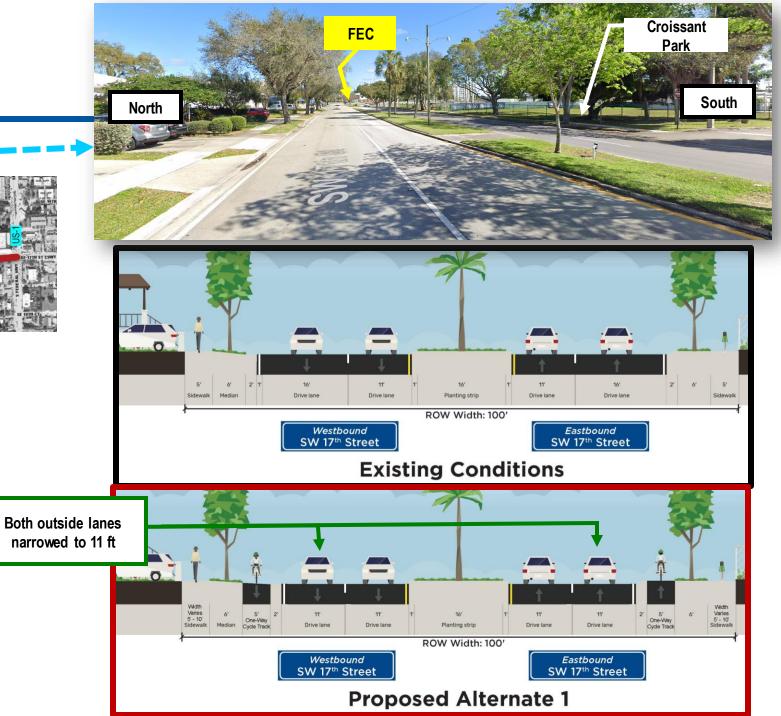






East of SW 4 Av

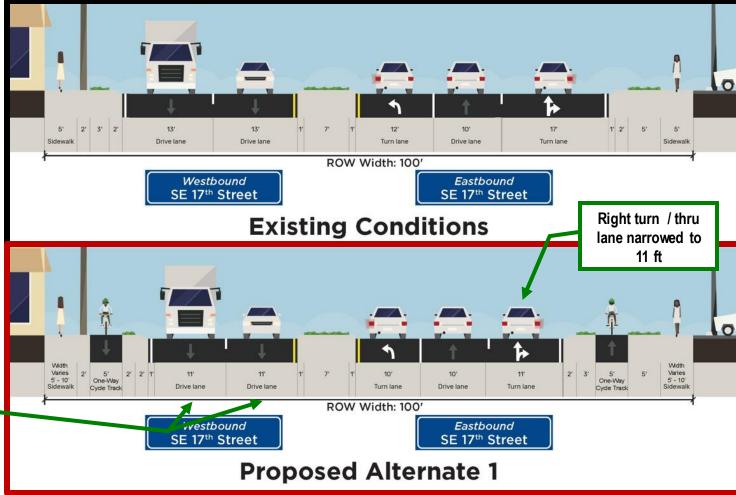




West side of Andrews Av

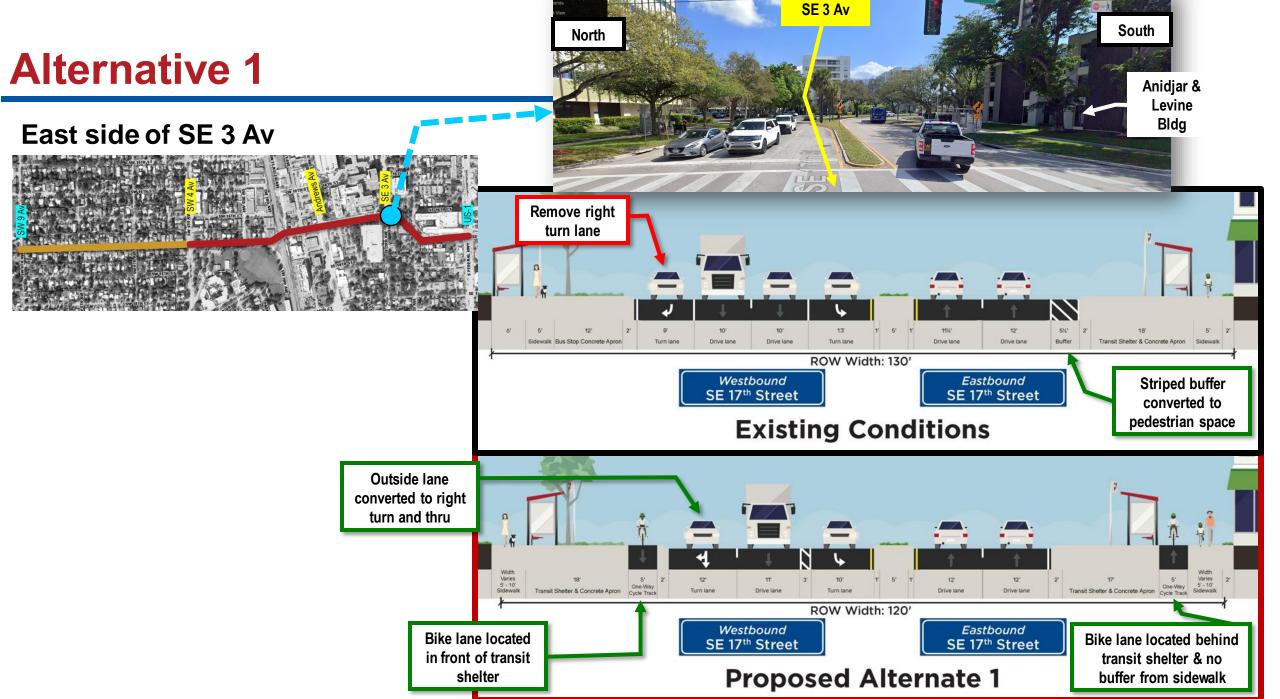






Both WB lanes narrowed to 11 ft

Hospital **Parking** Hospital SE 1 Av Garage **Alternative 1** North South West side of SE 1 Av Remove left turn lane Remove right turn lane 91/2" ROW Width: 100 Westbound Eastbound Remove right turn lane SE 17th Street SE 17th Street **Existing Conditions** Widen both inside Widen both lanes to 10 ft outside lanes to 12 ft 10 Drive lane ROW W dth: 100' Westbound Eastbound Widen center lane SE 17th Street SE 17th Street median to 15 ft **Proposed Alternate 1**

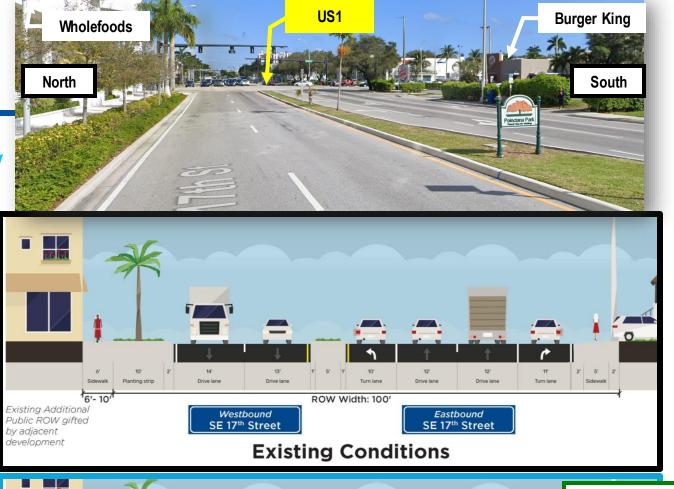


Alternative 1 & 2

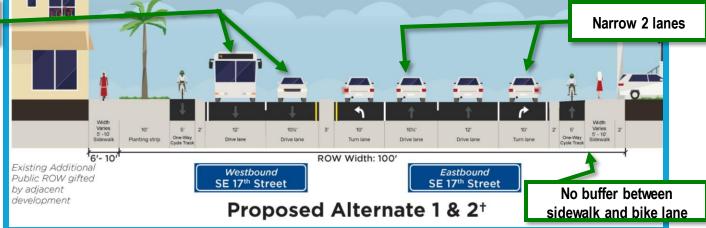
East of SE 4 Av

- both Alternatives have same configuration





Narrow both lanes



SW 4 Ave to US-1 Alternative 2

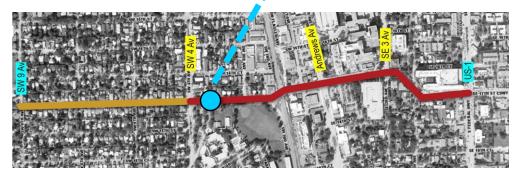
2-way Cycle Track on south side of roadway



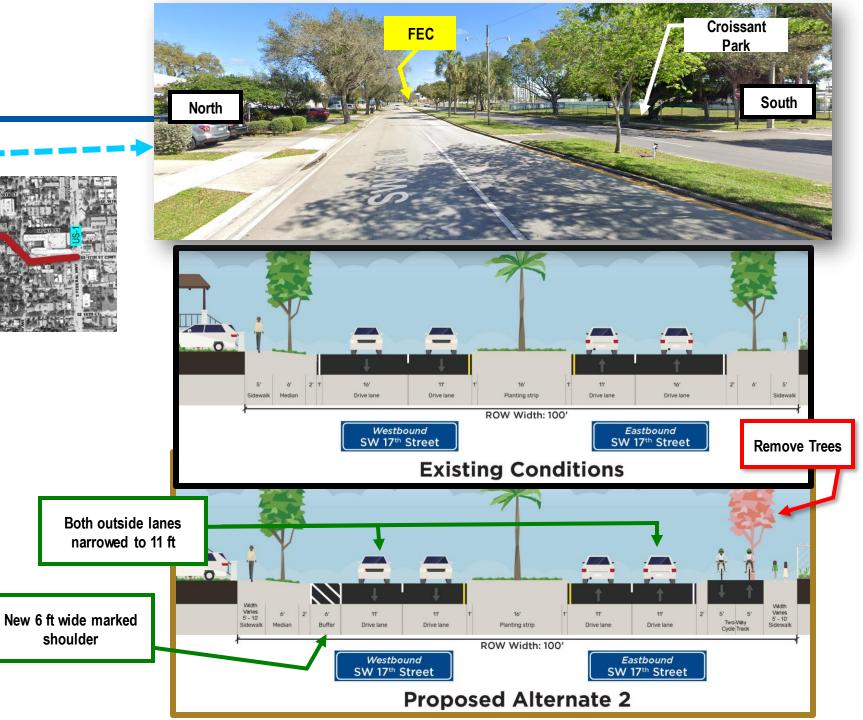




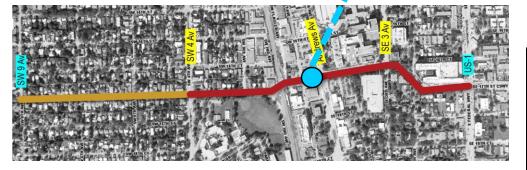
East of SW 4 Av



shoulder

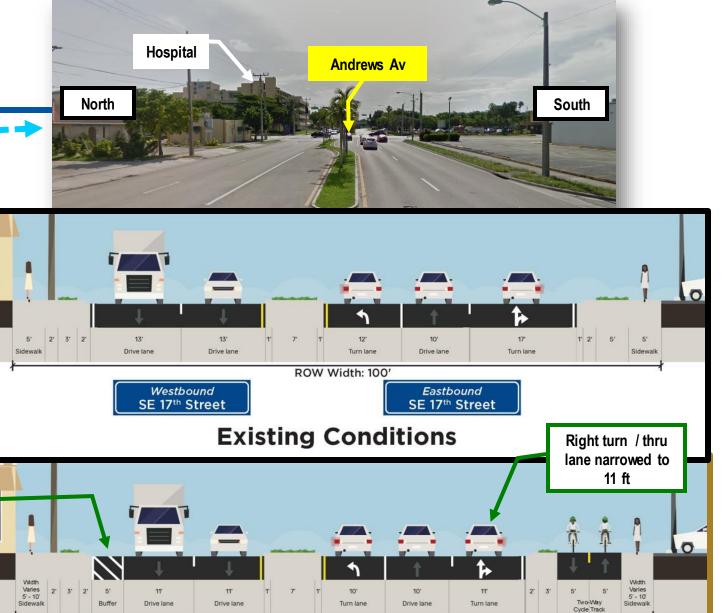


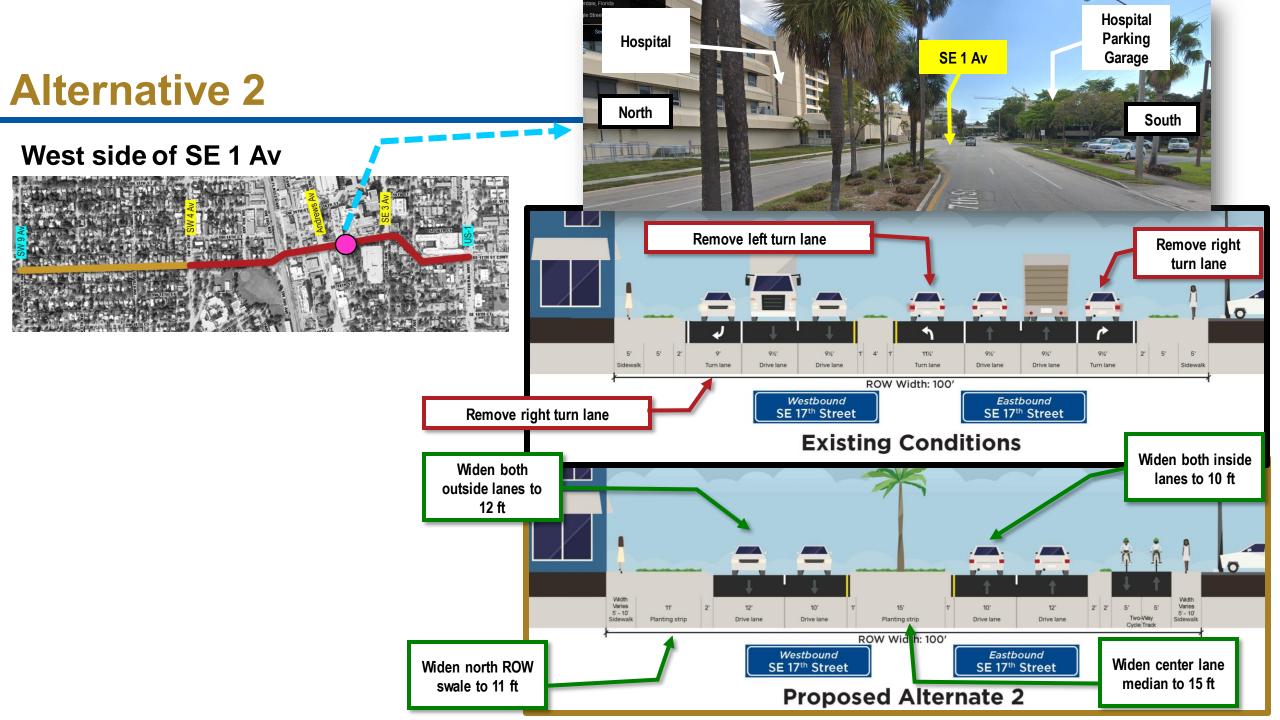
West side of Andrews Av



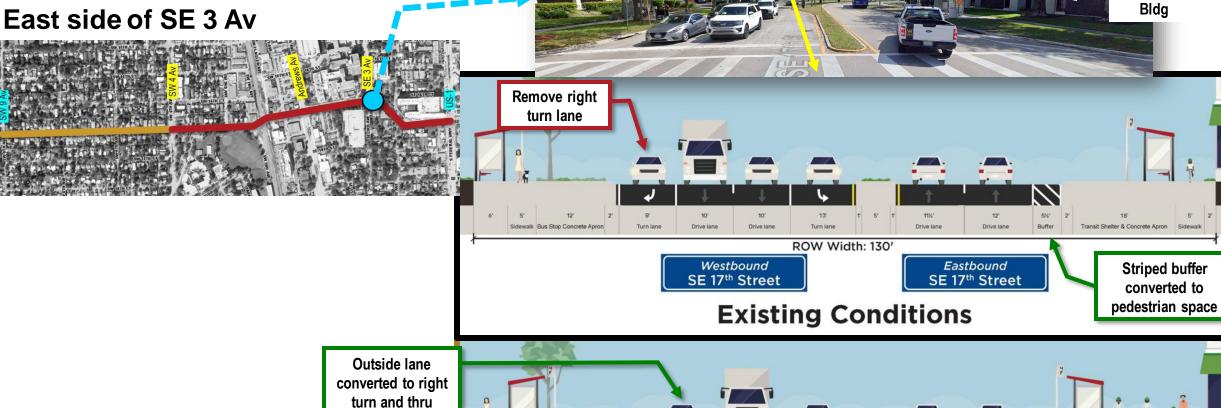
New 5 ft wide marked shoulder

Both WB lanes narrowed to 11 ft





East side of SE 3 Av



Transit Shelter & Concrete Apron

North

Sidewalk moved behind transit shelter

Eastbound SE 17th Street **Proposed Alternate 2**

ROW Width: 120'

Westbound

SE 17th Street

SE 3 Av

2-way Cycle Track located behind transit shelter

South

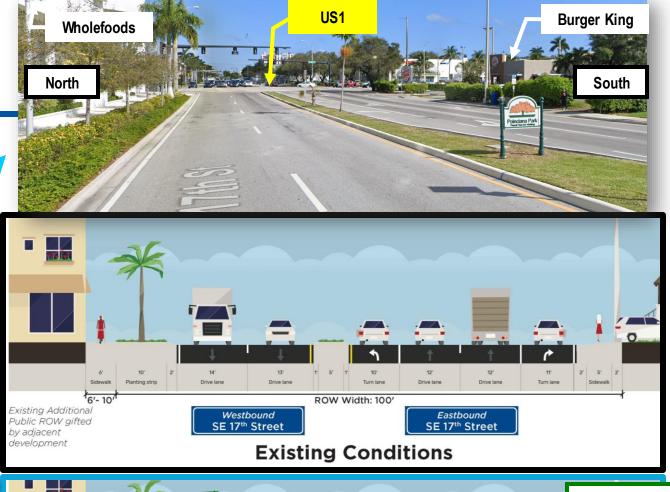
Anidjar & Levine

Alternative 1 & 2

East of SE 4 Av

- both Alternatives have same configuration





Narrow both lanes



Additional Improvements



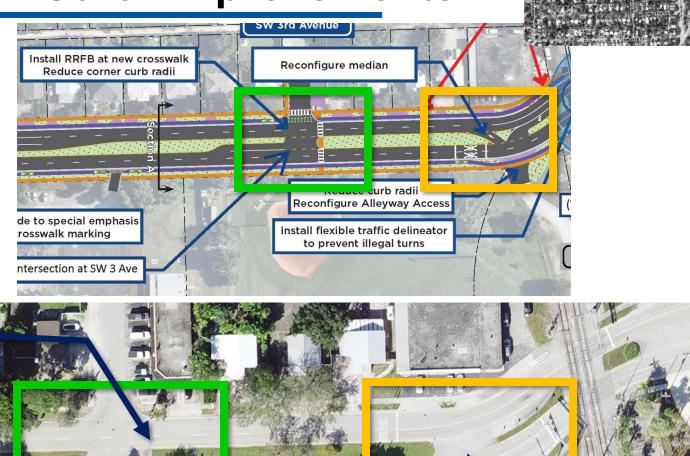






Alternative 1 & 2: Other Improvements

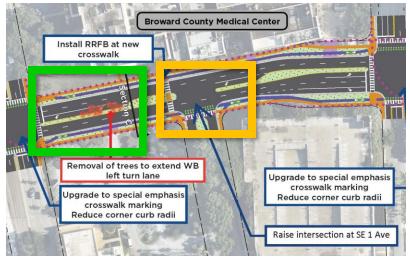
New pedestrian crossing



Raised Intersection

Median opening to be reconfigured

Alternative 1 & 2: Other Improvements





New pedestrian crossing

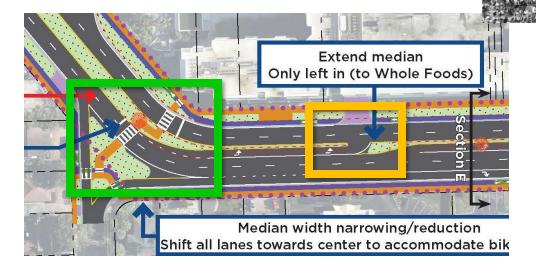
Raised Intersection

Median opening to be re

Median reconfigured to create more space for cars waiting to make SB Left turns

Median opening to be redesigned to prohibit U-Turns

Alternative 1 & 2: Other Improvements





New Raised Pedestrian Crossing to connect via pork chop

Median opening to be redesigned to prohibit left turns from WF Garage

SW 9 Av to SW 4 Av





-- - : Property/ROW line

: Location of existing pavement

₃>>> : Sharrows

: Fill in Sidewalk Gaps



After this meeting....

- Email meeting presentation
- Email full Plan View sets
 - Shows in detail crossings and other improvements
- Email full Street View sets
- Prepare the Community Meeting Flyer
- Promote Community Meeting
- Prepare for Community Meeting
- Answer any questions.....









