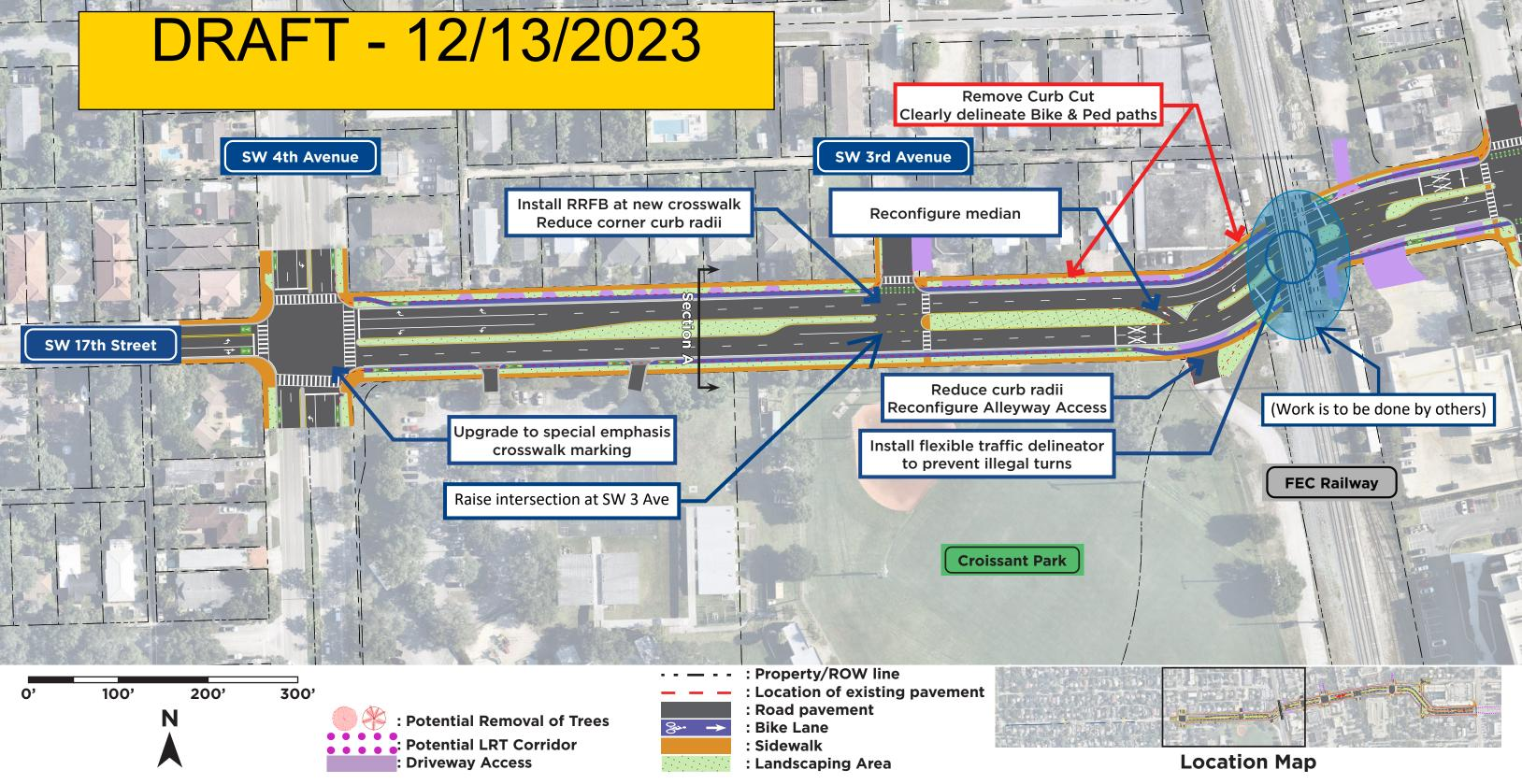


Note: These images and diagrams represent a planning concept based on cursory planning efforts. If concept advances, significant additional design would be required.





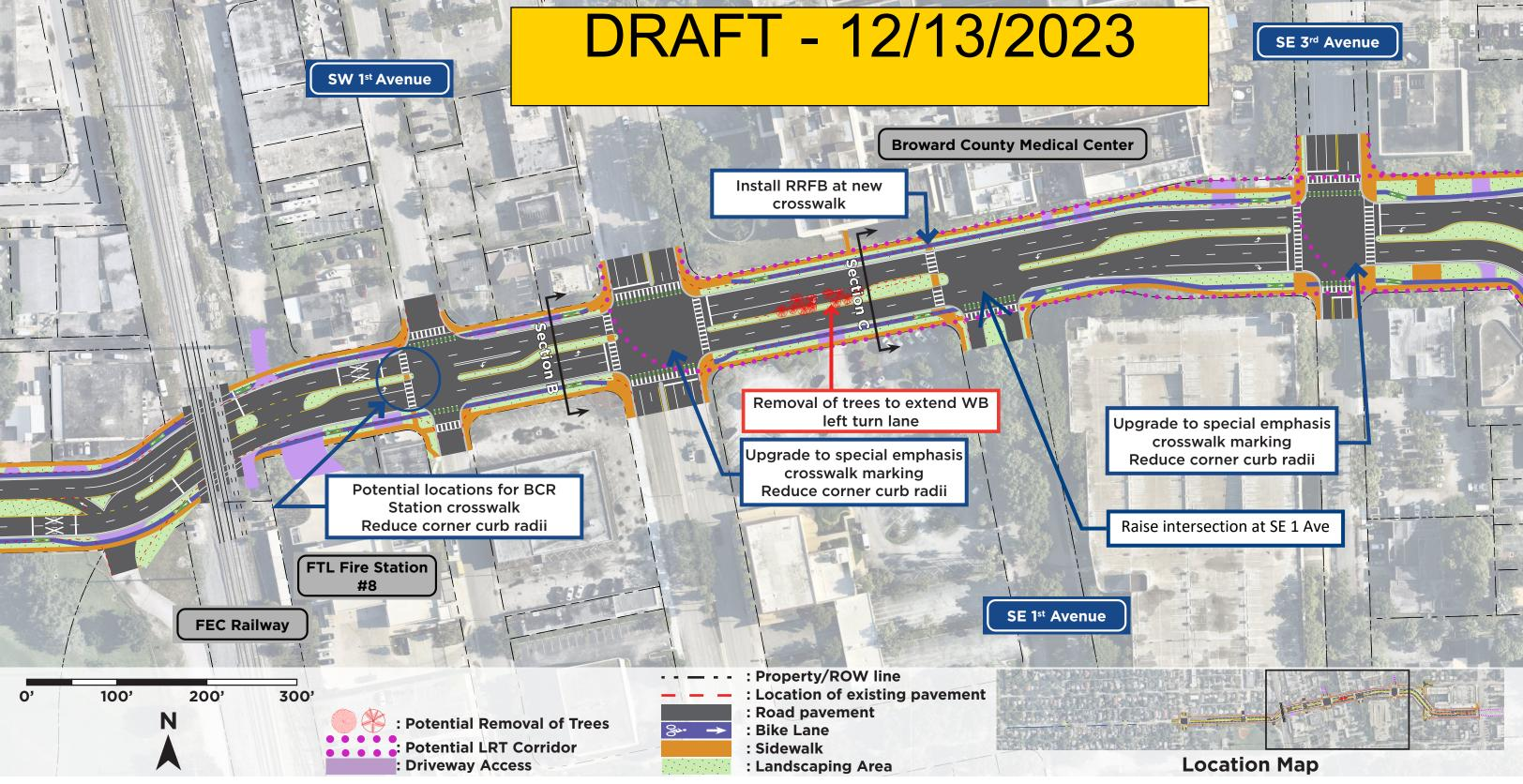




Note: These images and diagrams represent a planning concept based on cursory planning efforts. If concept advances, significant additional design would be required.



Alternate 1, Segment 2 SW 17th Street between SW 4th Avenue and the FEC Railway

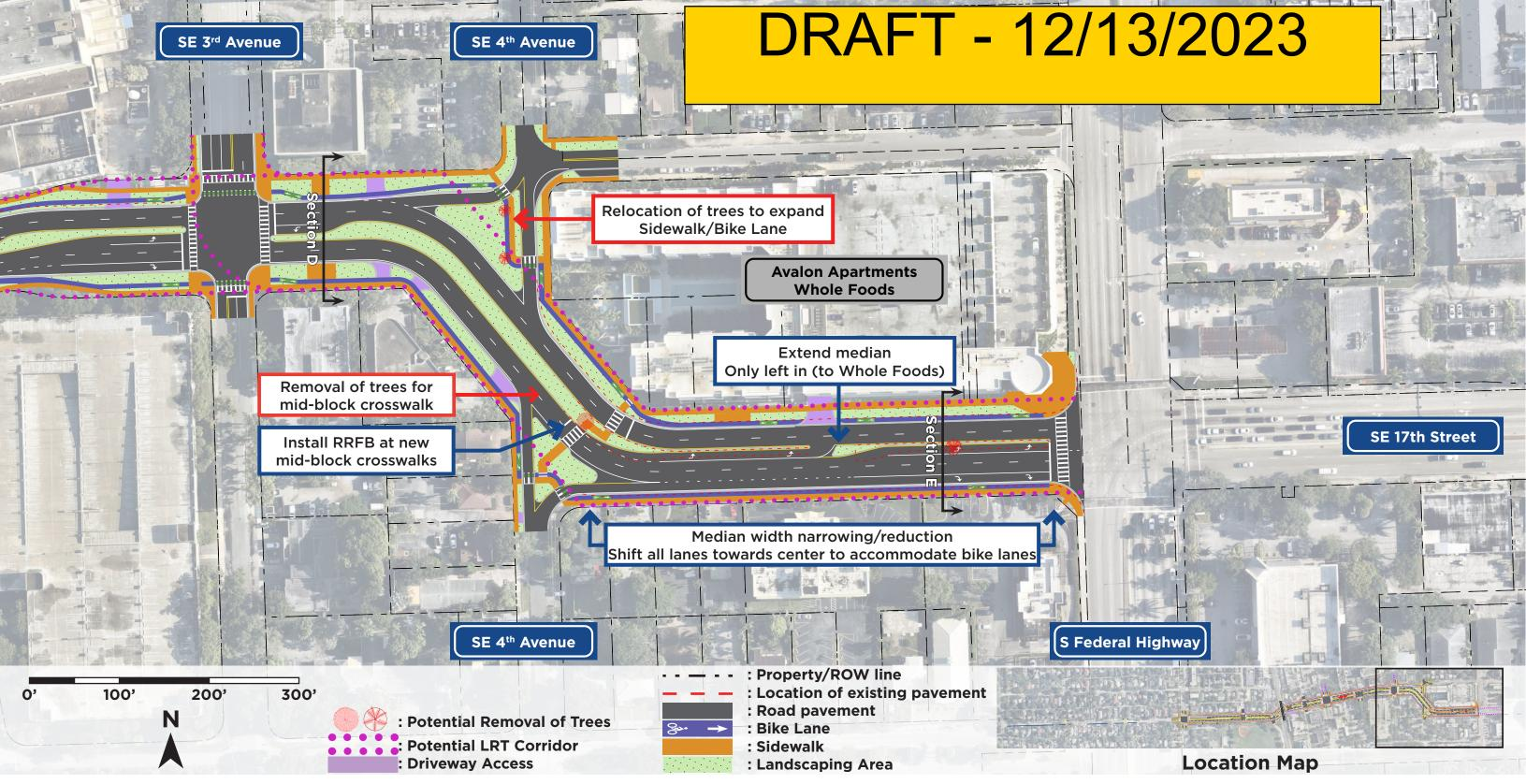


Note: These images and diagrams represent a planning concept based on cursory planning efforts. If concept advances, significant additional design would be required.



Alternate 1, Segment 3 SW 17th Street between the FEC Railway and SE 3rd Avenue





Note: These images and diagrams represent a planning concept based on cursory planning efforts. If concept advances, significant additional design would be required.



Alternate 1, Segment 4 SW 17th Street between SE 3rd Avenue and US-1/S Federal Highway