



Agenda

- Introduction
- Project Background
- Framework
- ☐ Federal Highway Study Area Overview, Data Collection, & Field Review
- Next Steps
- Questions & Open Discussion

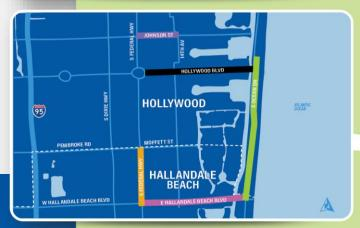


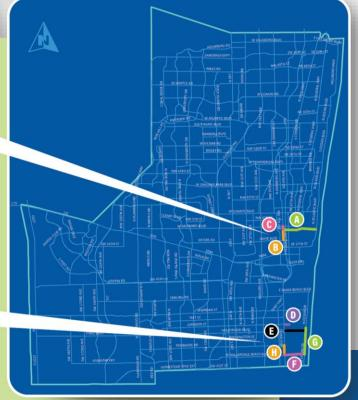
Resiliency – 2045 Metropolitan Transportation Plan (MTP)

- (A) E Las Olas Blvd from US-1/SR-5 to SR-A1A
- B US-1/SR-5 from E Las Olas Blvd to SR-736/Davie Blvd
- (B) US-1/SR-5 from SR-842/Broward Blvd to E Las Olas Blvd
- D Johnson St from US-1/SR-5 to N 14th Ave

- SR-820/Hollywood Blvd from US-1/SR-5 to SR-A1A
- SR-858/Hallandale Beach Blvd from US-1/SR-5 to SR-A1A
- G SR-A1A from S of Arizona St to SR-858/Hallandale Beach Blvd
- US-1/SR-5 from SR-824/Pembroke Rd to SR-858/Hallandale Beach Blvd










Resiliency Framework - Purpose

Develop a framework to further enhance transportation resilience, identify and address network vulnerabilities from climate change, and to support incorporation of preparedness into project planning, design, and construction.

Enhance and further incorporate transportation resiliency into the MPO's 2050 Metropolitan Transportation Plan (MTP) and the future efforts of our partners.





Resiliency Framework – Development Process

- Builds upon prior resiliency work
- Technical Working Group
 - FDOT District 4
 - South Florida Water Management District
 - South Florida Regional Planning Council
 - Florida Atlantic University
 - Broward County
 - Cities of Fort Lauderdale, Hallandale Beach, and Hollywood
- MPO Board Endorsement (2/9/2023)





Resiliency Framework





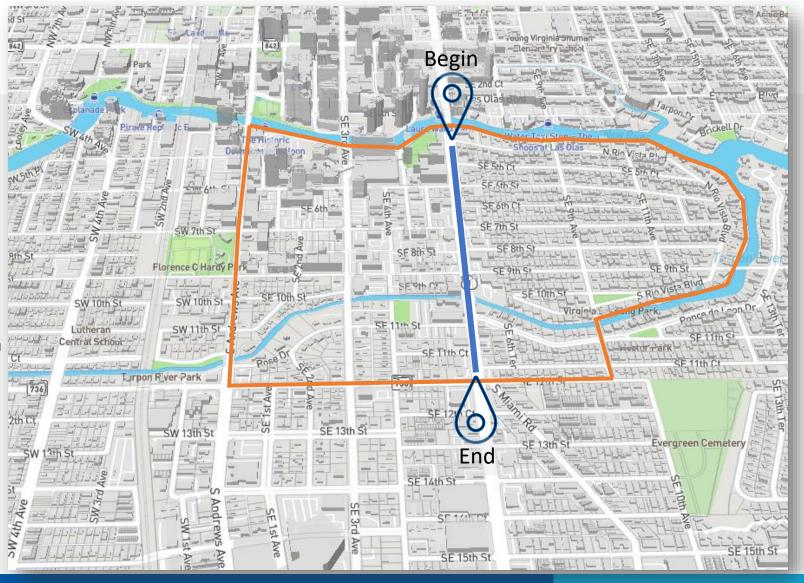
browardmpo.org

FEDERAL HIGHWAY Influence Area



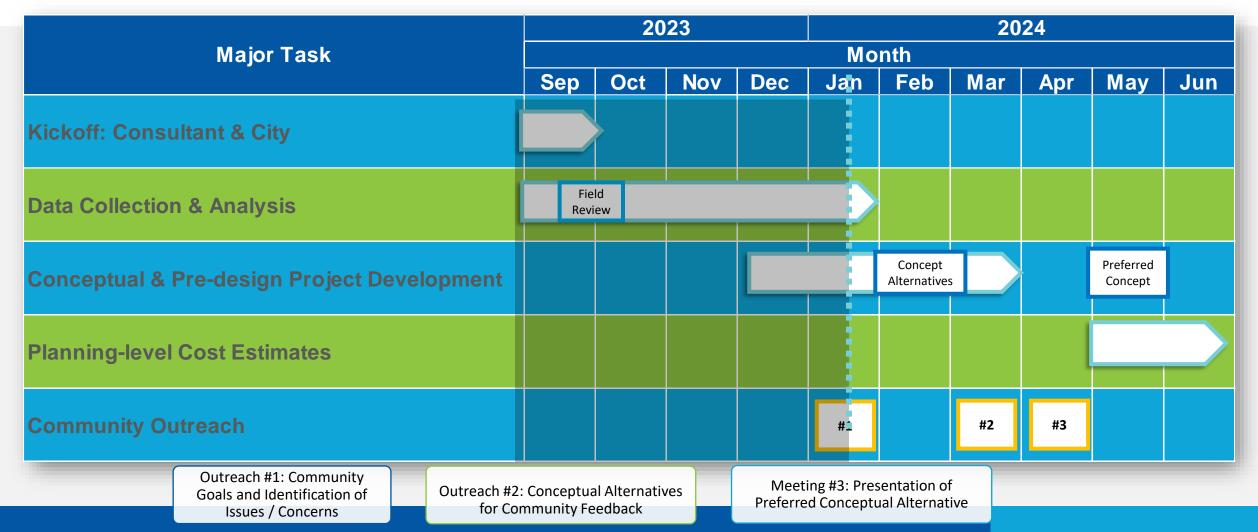
Study Area
Influence Area

- Rio Vista Civic Association
- Downtown Fort Lauderdale Civic Association
- Stormwater MP projects outside of the influence area might be evaluated for impact.







Draft Schedule




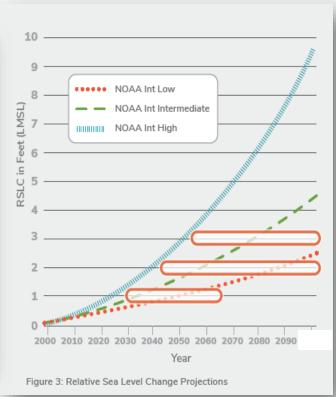


Federal Highway – Sea-level Rise











Federal Highway – Storm Surge

National Hurricane Center Storm Surge Risk Maps





US1 FORT LAUDERDALE Data Collection

Request for Information (FDOT, City)

- Survey with elevations
- Utilities- private and public
- List of planned and proposed Capital projects, policies within ½ mile of the corridor
- List of roadway assets

Climate Data

- Extreme Rainfall
- Storm Surge with Sea-Level Rise
- Tidal Flooding with Sea-Level Rise
- Groundwater Table with Sea-Level Rise
- Extreme Heat

Socio-Economic Data

- 2020 Census data
- Climate and Economic Justice Screening Tool

Transportation Systems


- Bus Stops
- Circulator and Transit Routes




US1 FORT LAUDERDALE

Field Review









Next Steps

Public Outreach Survey

- January
- March


Stakeholder Meeting (City, FDOT, Broward County)

- ✓ September 2023
- March
- April

Public Meeting

May

https://www.browardmpo.org/current-studies/fort-lauderdale-framework





Questions?

Levi Stewart-Figueroa
Senior Transportation Planner
stewartl@browardmpo.org
(954) 876-0079

