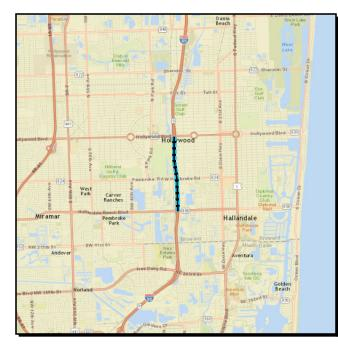
4369031

## SR-9/I-95 FROM N.OF HOLLYWOOD BLVD TO S. OF SR-858/HALLANDALE BCH BLVD SIS



| Work Summary: |                | PD&E/E          | MO STUDY  | From:   |        |      |           |
|---------------|----------------|-----------------|-----------|---------|--------|------|-----------|
|               |                |                 |           | То:     |        |      |           |
| Lead Agency:  |                | MANAGED BY FDOT |           | Length: | 6.157  |      |           |
|               |                |                 |           | LRTP #: | Pg. 47 |      |           |
| Phase         | Fund<br>Source | 2019            | 2020      | 2021    | 2022   | 2023 | Total     |
| PE            | DIH            | 0               | 100,000   | 0       | 0      | 0    | 100,000   |
| PE            | DDR            | 0               | 8,000,000 | 0       | 0      | 0    | 8,000,000 |
| Total         |                | 0               | 8,100,000 | 0       | 0      | 0    | 8,100,000 |

| Prior Year Cost:  | 5,150,284 |
|-------------------|-----------|
| Future Year Cost: |           |

**Total Project Cost:** 

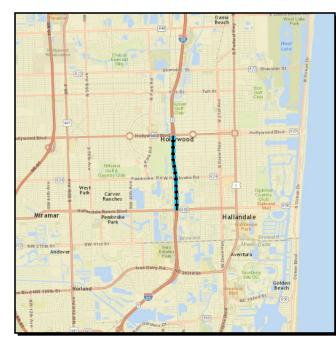
**Project Description:** 

13,250,284

NB AND SB BRAIDED RAMPS BETWEEN HALLANDALE BEACH BOULEVARD AND PEMBROKE ROAD, AND BETWEEN PEMBROKE ROAD AND HOLLYWOOD BOULEVARD. ADD LANES TO RAMP TERMINAL INTERSECTIONS AND INCREASE STORAGE CAPACITY FOR TURN LANES. WIDENING OF CROSS STREET APPROACHES TO THE INTERCHANGE.

4369031

## SR-9/I-95 FROM N.OF HOLLYWOOD BLVD TO S. OF SR-858/HALLANDALE BCH BLVD SIS



| Work Summary: |                | PD&E/EMO STUDY  |           | From:   |        |      |           |
|---------------|----------------|-----------------|-----------|---------|--------|------|-----------|
|               |                |                 |           | То:     |        |      |           |
| Lead Agency:  |                | MANAGED BY FDOT |           | Length: | 6.157  |      |           |
|               |                |                 |           | LRTP #: | Pg. 47 |      |           |
| Phase         | Fund<br>Source | 2019            | 2020      | 2021    | 2022   | 2023 | Total     |
| PE            | DIH            | 14,500          | 100,000   | 0       | 0      | 0    | 114,500   |
| PE            | DDR            | 0               | 8,000,000 | 0       | 0      | 0    | 8,000,000 |
| Total         |                | 14,500          | 8,100,000 | 0       | 0      | 0    | 8,114,500 |

| Prior Year Cost: | 5,150,284 |
|------------------|-----------|
|                  |           |

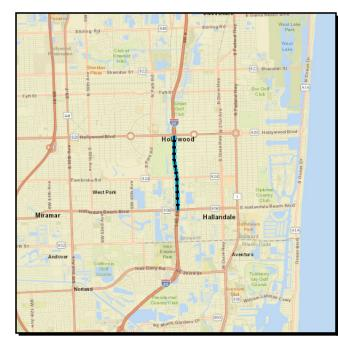
Future Year Cost: Total Project Cost: Project Description:

13,264,784

NB AND SB BRAIDED RAMPS BETWEEN HALLANDALE BEACH BOULEVARD AND PEMBROKE ROAD, AND BETWEEN PEMBROKE ROAD AND HOLLYWOOD BOULEVARD. ADD LANES TO RAMP TERMINAL INTERSECTIONS AND INCREASE STORAGE CAPACITY FOR TURN LANES. WIDENING OF CROSS STREET APPROACHES TO THE INTERCHANGE.

4369031

## SR-9/I-95 FROM N.OF HOLLYWOOD BLVD TO S. OF SR-858/HALLANDALE BCH BLVD SIS



| Work Summary: |                | PD&E/E          | MO STUDY  | From:   |        |      |           |
|---------------|----------------|-----------------|-----------|---------|--------|------|-----------|
|               |                |                 |           | То:     |        |      |           |
| Lead Agency:  |                | MANAGED BY FDOT |           | Length: | 6.157  |      |           |
|               |                |                 |           | LRTP #: | Pg. 47 |      |           |
| Phase         | Fund<br>Source | 2019            | 2020      | 2021    | 2022   | 2023 | Total     |
| PE            | DIH            | 46,212          | 100,000   | 0       | 0      | 0    | 146,212   |
| PE            | DDR            | 29,365          | 8,000,000 | 0       | 0      | 0    | 8,029,365 |
| Total         |                | 75,577          | 8,100,000 | 0       | 0      | 0    | 8,175,577 |

| Prior Year Cost: | 5,150,284 |
|------------------|-----------|
|------------------|-----------|

Future Year Cost: Total Project Cost:

**Project Description:** 

13,325,861

NB AND SB BRAIDED RAMPS BETWEEN HALLANDALE BEACH BOULEVARD AND PEMBROKE ROAD, AND BETWEEN PEMBROKE ROAD AND HOLLYWOOD BOULEVARD. ADD LANES TO RAMP TERMINAL INTERSECTIONS AND INCREASE STORAGE CAPACITY FOR TURN LANES. WIDENING OF CROSS STREET APPROACHES TO THE INTERCHANGE. SEE ATTACHED TABLE FOR COMPLETE PROJECT LIMTS.