


Broward Complete Streets **Technical Advisory Committee (TAC) Meeting**

Monday November 9, 2015



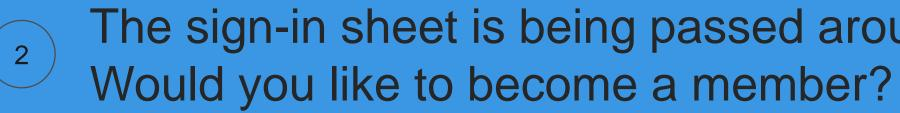








Please make sure you have an agenda.



This meeting is being recorded. 3

Please introduce yourself and the organization(s) you represent.

Complete Streets TAC

4










The sign-in sheet is being passed around. Is your information correct?





MPO Current Efforts

- **Bicycle and Pedestrian Safety Action Plan** \bigcirc Update
 - Project kick-off January 2016 \bigcirc
 - Contact us if you are interested in serving on the Stakeholder \bigcirc Advisory Group
- **Complete Streets Initiative Update** \bigcirc

Complete Streets TAC


















Complete Streets and Other Localized \bigcirc Initiatives 2016 Funding Cycle Announced on November 2nd \bigcirc Applications due January 15th, 2016 at 5 p.m. \bigcirc

- Safe Streets Summit \bigcirc January 29th, 2016 \bigcirc
 - Please submit your award nominations \bigcirc https://www.surveymonkey.com/r/s3awards \bigcirc

Let's Go Biking – Pembroke Pines \bigcirc

Complete Streets TAC


















Partner Spotlight City of Coconut Creek Complete Streets Master Plan

Presented by: Sheila Rose, Department of Sustainable Development Director



Complete Streets TAC









Complete Streets Master Plan



COMPLETE STREETS

MASTER PLAN

TYLIN

INTERNATIONAL

City of Coconut Creek

Complete Streets Plan





PREPARED BY: TY:LININTERNATIONAL

GOAL: Create a Complete Street BENEFITS OF COMPLETE STREETS



CREATE A SPACE FOR ALL USERS:

• Bicycles Decrease car trips (fuel consumption)

> • Pedestrians **Increase safety**


• Transit riders Increase property values

• Drivers



Complete Streets Master Plan ATED 11 ROADWAYS / AREAS

Atlantic Blvd.
Copans Road
Johnson Road
NW 40th Street
Sample Road
Banks Road



Cullum Road
Lyons Road
NW 54th Ave.
SR - 7
Main Street

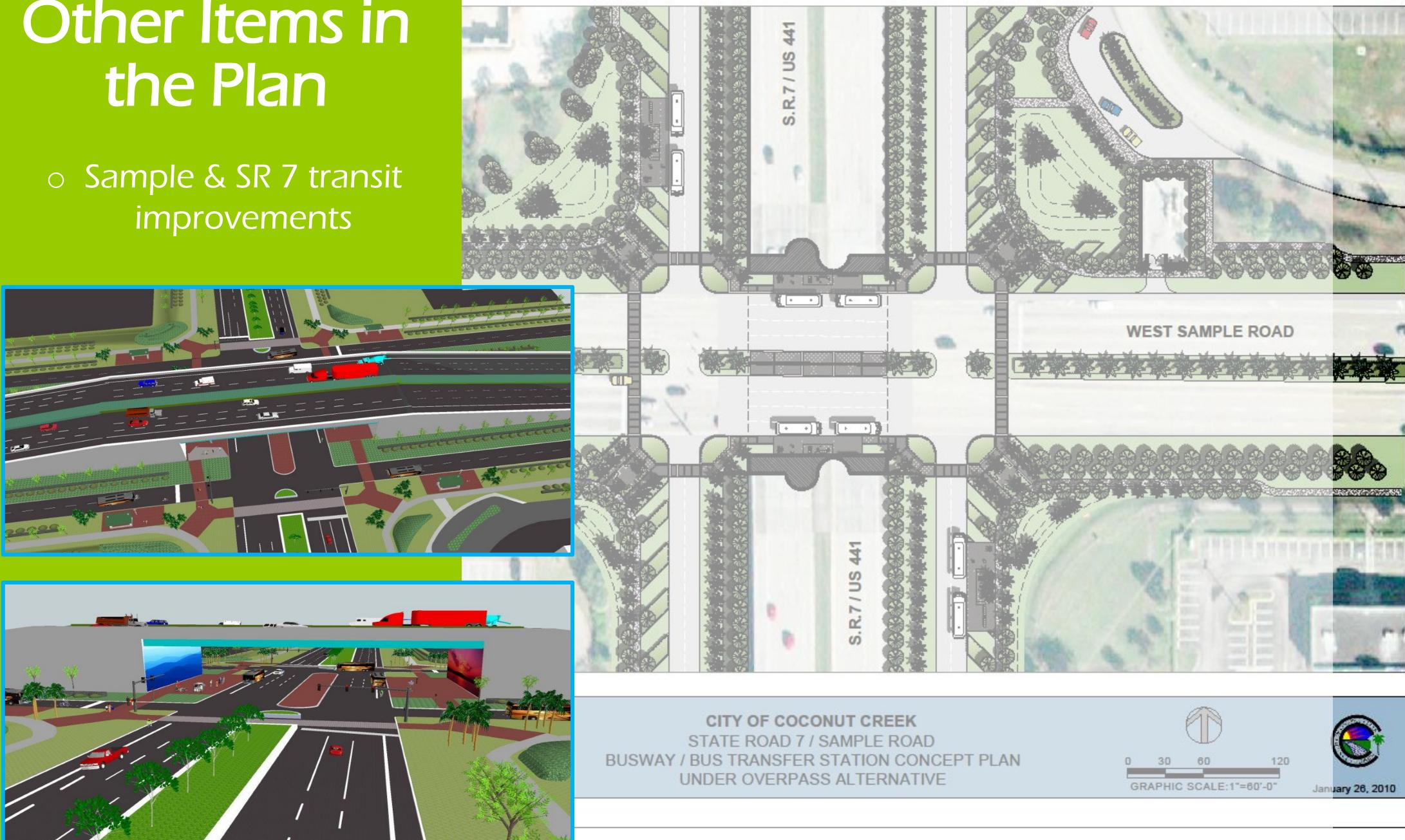
Key Component LIST OF PRIORITY PROJECTS

Project Cost Breakdown - Planning Level Cost Estimate Complete Streets Plan, City of Coconut Creek

Project ID	Project Type	Roadway	From	То	Work Description	Construction Cost from LRE*	Scope Contingency (25%)	Total Construction Cost	PE Design (15%)	CEI (15%)	Total Project Cost**
3	Complete Streets	Banks Road	Sample Road	Wiles Road	Widen / New construction to 4 lanes with sidewalks, bicycle lanes/bike path.	\$5,186,000	\$1,296,000	\$6,482,000	\$972,000	\$972,000	\$8,426,000
5	Complete Streets	Atlantic Boulevard	Banks Road	Florida's Turnpike	Restripe for buffered bike lanes.	\$1,695,000	\$424,000	\$2,119,000	\$318,000	\$318,000	\$2,755,000
6	Complete Streets	Copans Road	Hammocks Boulevard	Florida's Tumpike	Widen roadway for buffered bike lanes - Construct / widen sidewalks	\$1,440,000	\$360,000	\$1,800,000	\$270,000	\$270,000	\$2,340,000
7	Complete Streets	Sample Road	SR 7	Florida's Turnpike	Restripe for buffered bike lanes.	\$3,145,000	\$786,000	\$3,931,000	\$590,000	\$590,000	\$5,111,000
8	Complete Streets	Cullum Road	SR 7	Banks Road	Four (4) lanes divided including construction of the missing link between NW 54 th Avenue (Wochna Boulevard and Banks Road) with sidewalks, bicycle lanes/bike path.	\$1,476,000	\$369,000	\$1,845,000	\$277,000	\$277,000	\$2,399,000
9	Complete Streets	Cullum Road	Banks Road	Lyons Road	Two (2) lanes undivided with sidewalks, bicycle lanes/bike path.	\$698,000	\$174,000	\$872,000	\$131,000	\$131,000	\$1,134,000
10	Complete Streets	Wiles Road	SR 7	Florida's Turnpike	Restripe for buffered bike lanes.	\$2,255,000	\$564,000	\$2,819,000	\$423,000	\$423,000	\$3,665,000
11	Complete Streets	Johnson Road	SR 7	Lyons Road	New construction four (4) lanes divided with sidewalks, raised cycle tracks (SR 7 to School Park Road) and new construction two (2) lanes undivided with sidewalks, raised cycle tracks (School Park Road to Lyons Road).	\$4,801,000	\$1,200,000	\$6,000,000	\$900,000	\$900,000	\$7,800,000
12	Complete	Hillsboro Boulevard	SR 7	Florida's Turnpike	Restripe for buffered bike lanes.	\$3,099,000	\$775,000	\$3,874,000	\$581,000	\$581,000	\$5,036,000
15	Greenway	Johnson Road	Recreation Complex	Lyons Creek Middle School	Construct 12-foot wide concrete shared use path.	\$66,000	\$17,000	\$83,000	\$12,000	\$12,000	\$107,000
20	Sidewalk	Atlantic Boulevard	Lyons Road	500 ft. East of Lyons Road	Construct / widen sidewalks.	\$3,145,000	\$786,000	\$3,931,000	\$590,000	\$590,000	\$5,111,000
21	Sidewalk	Sample Road	Florida's Turnpike	1200 ft. West of Florida's Turnpike	Construct / widen sidewalks.	\$1,695,000	\$424,000	\$2,119,000	\$318,000	\$318,000	\$2,755,000

Other Items in the Plan

improvements




the Plan



Other Items in the Plan

Safety (signalization)



LYONS ROAD



Bike Lanes

Sidewalks

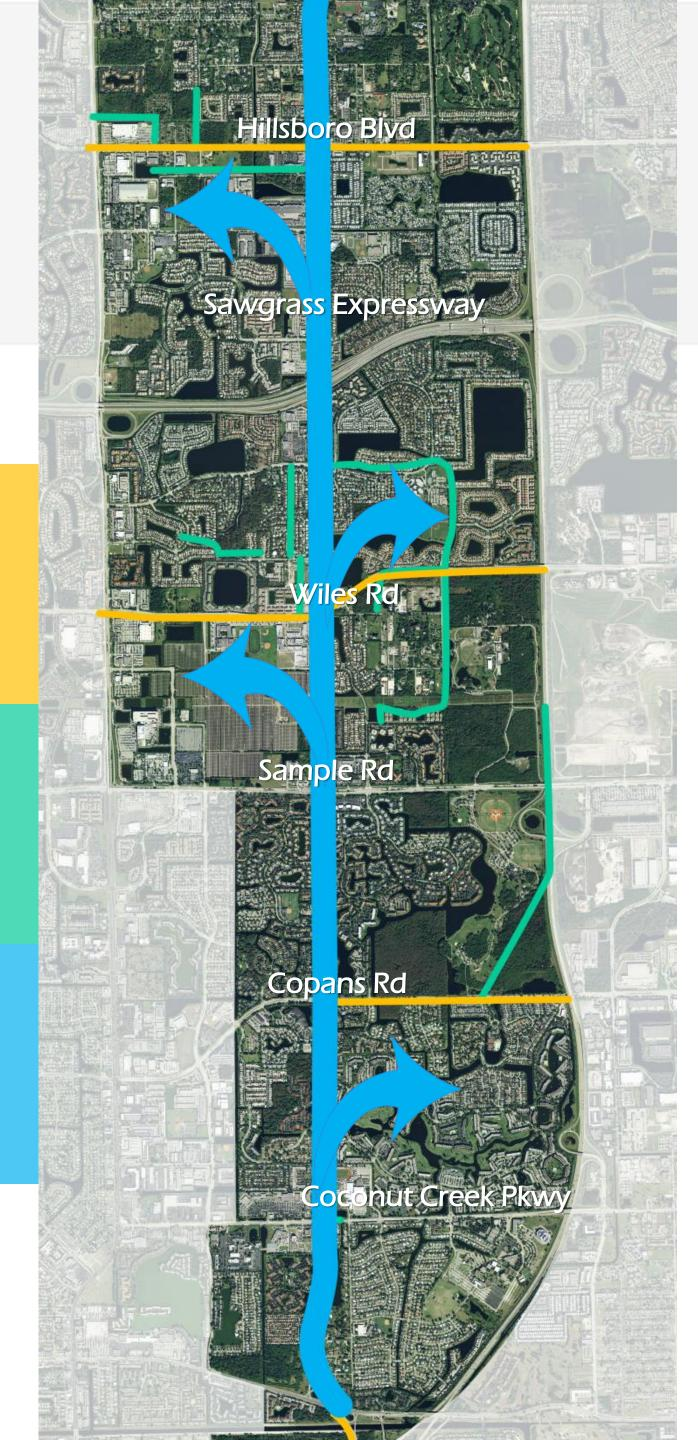
Crosswalks






Project Limits ATLANTIC BLVD TO NORTHERN CITY LIMITS





Walk Audit COCONUT CREEK PKWY TO COPANS ROAD



Preliminary Finding

Preliminary Finding Bicyclist riding on the sidewalk

Lack of bike lanes along Lyons Road **Preliminary Finding** Unsafe for pedestrians



Preliminary Design Specifications

• Existing 120' right-of-way

 Minimum 4' green* designated bike lane (5' preferred)

• 3' Buffers where adequate rightof-way exists

• Some minor road widening

No median impact –
 complementary to new medians

• Final Design will require City Commission approval

Green color requires a maintenance agreement with Broward County

Segments ATLANTIC BLVD TO NORTHERN CITY LIMITS

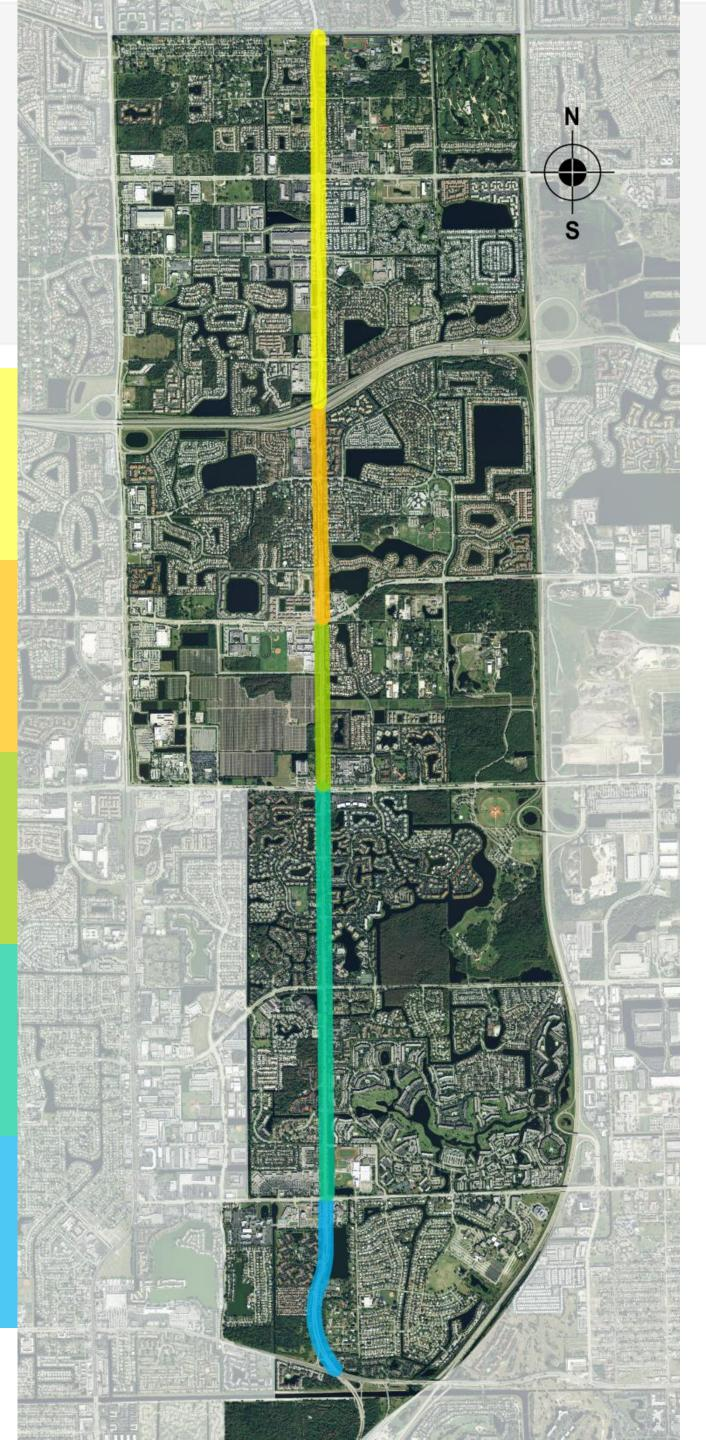
Sawgrass Expressway to Northern City Limit

Wiles Road to Sawgrass Expressway

Sample Road to Wiles Road

Coconut Creek Parkway to Sample Road

Atlantic Blvd to Coconut Creek Parkway



Segment 1 Atlantic blvd to coconut creek pkwy



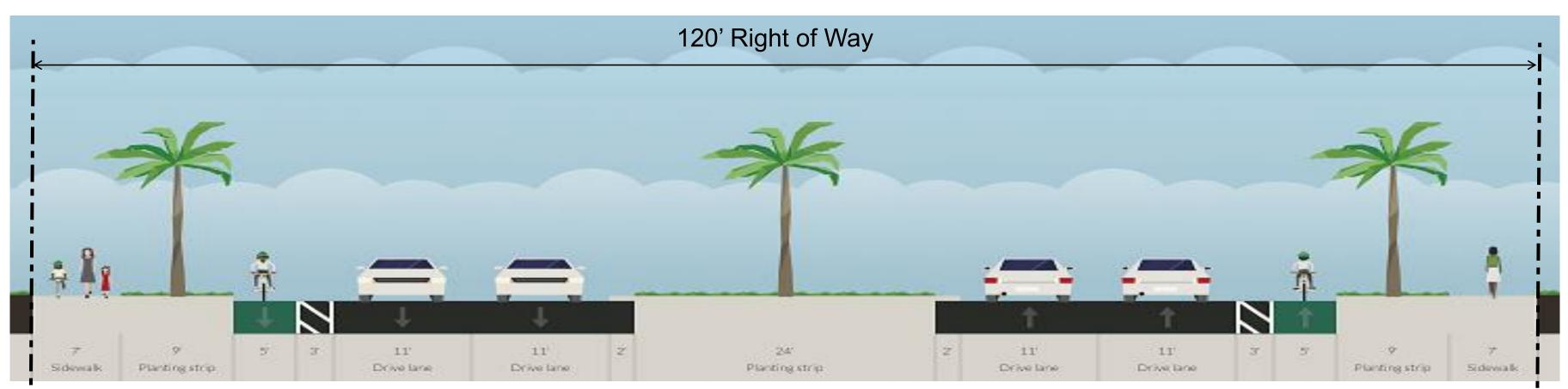


EXISTING

PROPOSED

Segment 2 COCONUT CREEK PKWY TO SAMPLE RD





120' Right of Way


Drive lane

Sidemalk,

Planting strup

EXISTING

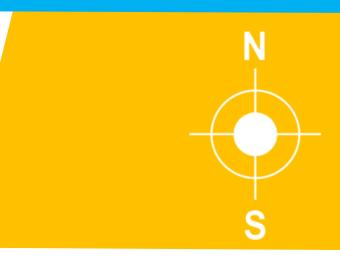
PROPOSED



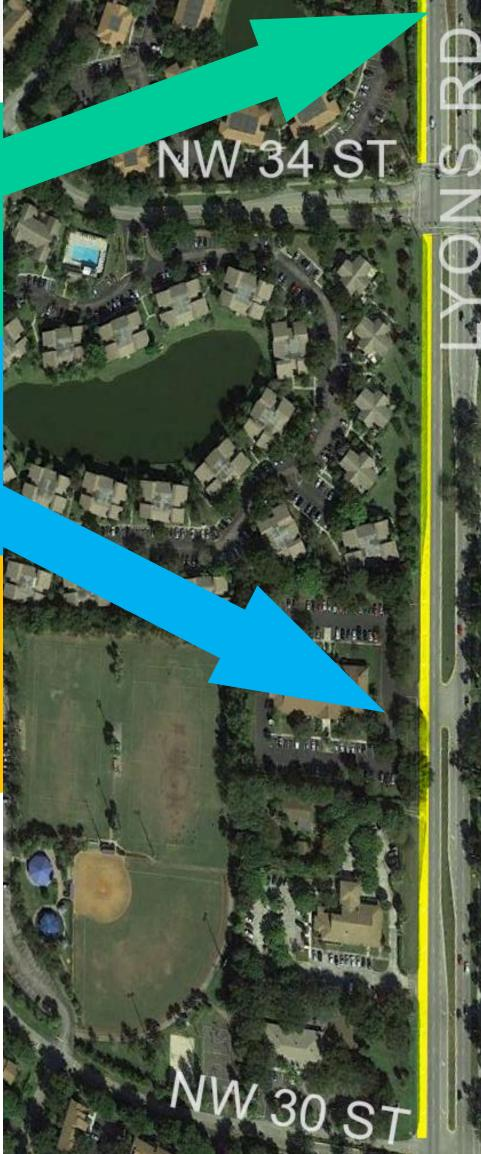
Missing Sidewalk COPANS RD TO SAMPLE RD

Reduce or Eliminate turn lane

Modify drainage



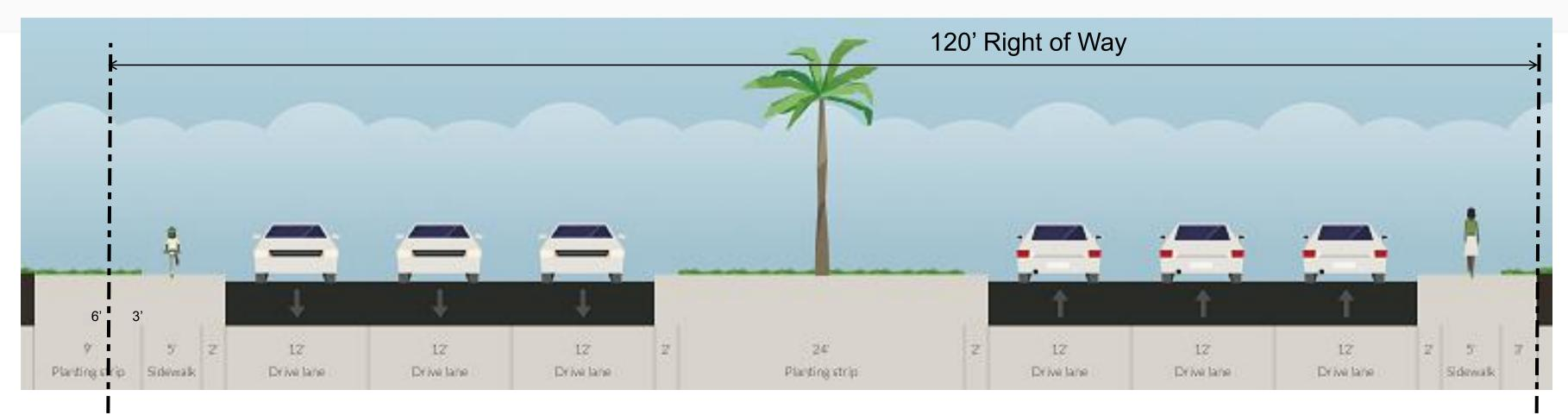








SAMPLE RD TO WILES RD

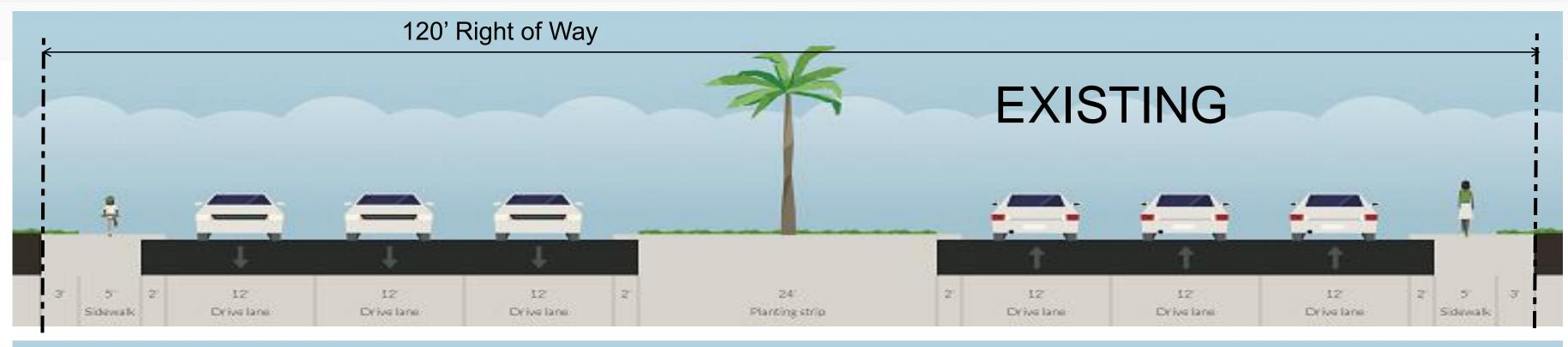


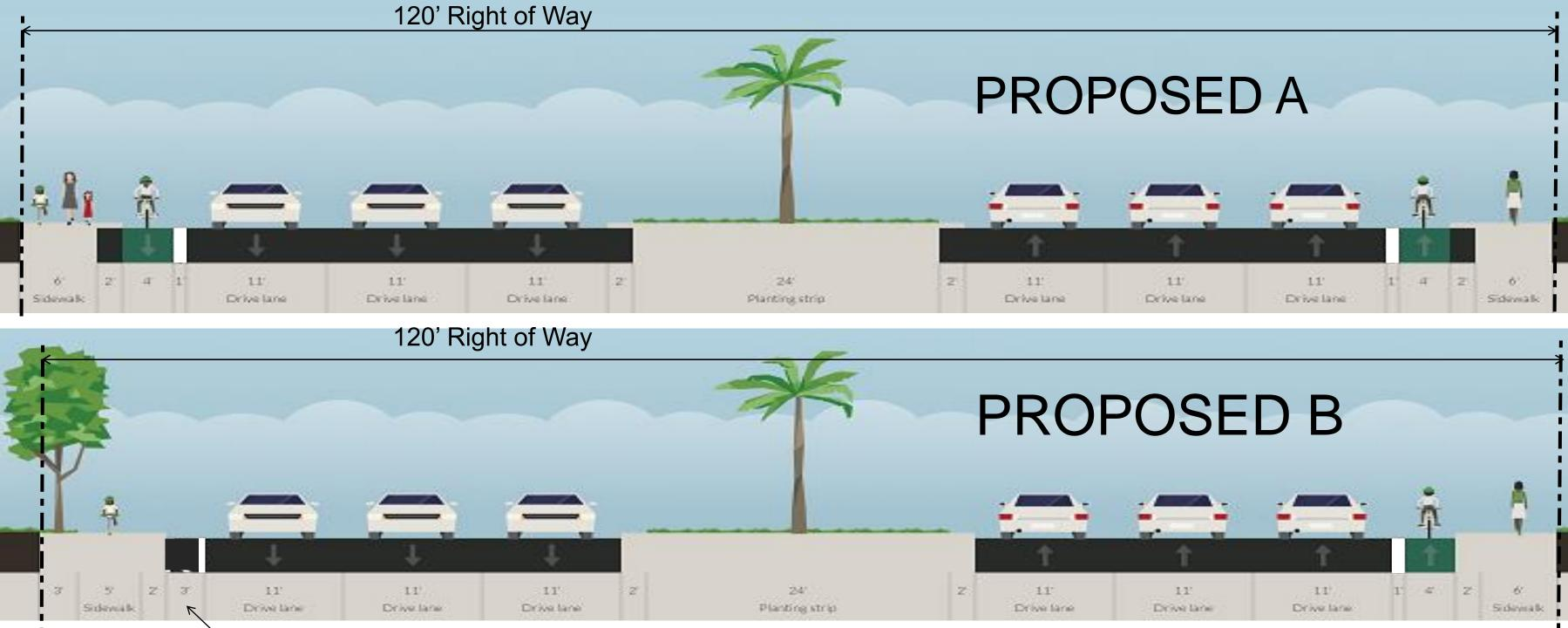


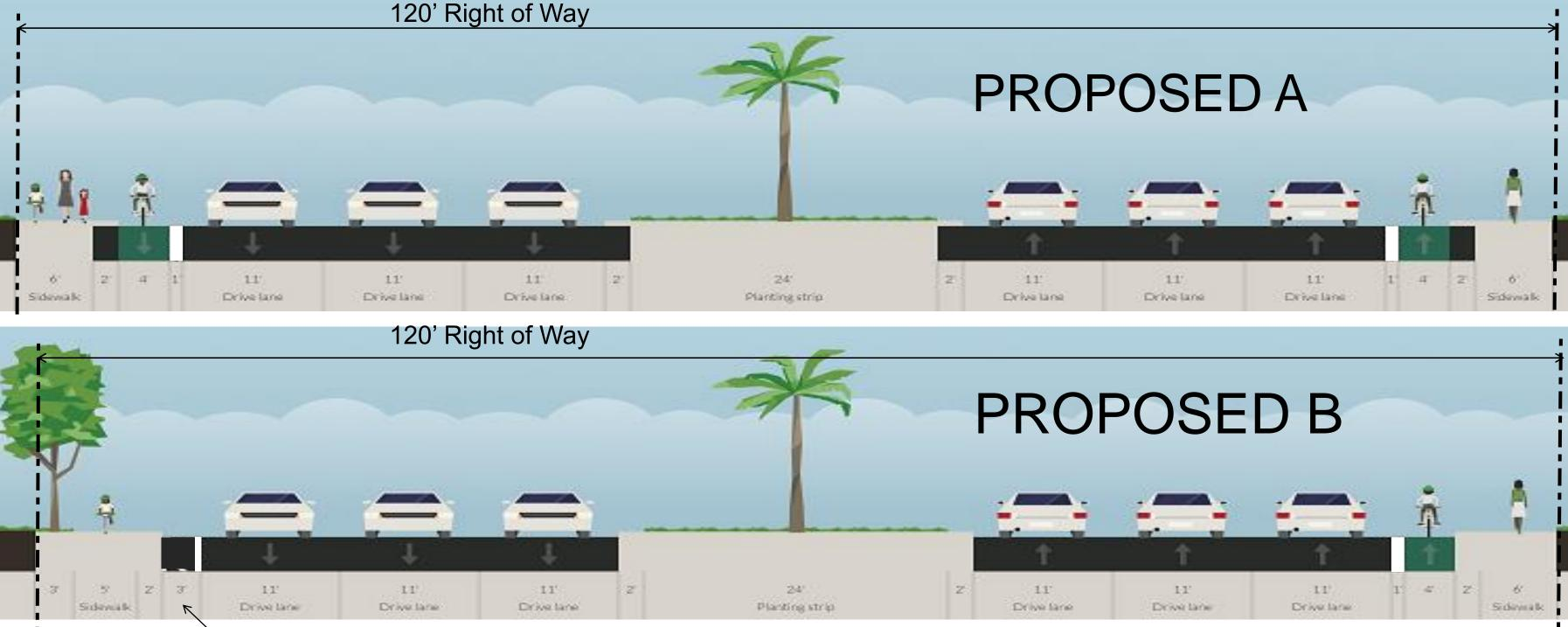
EXISTING



Segment 4 WILES RD TO SAWGRASS EXPWY

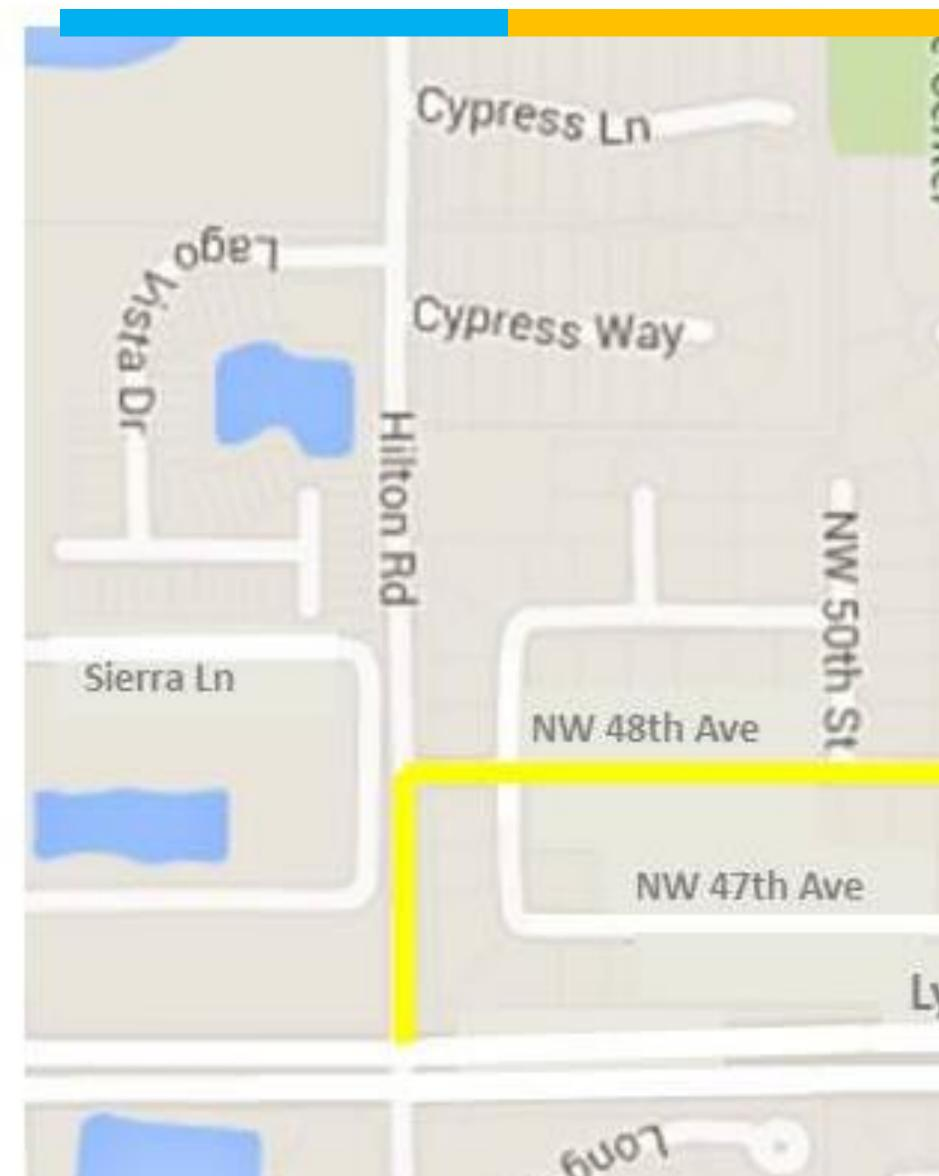






3' undesignated bike lane (southbound) Winston Park residential area

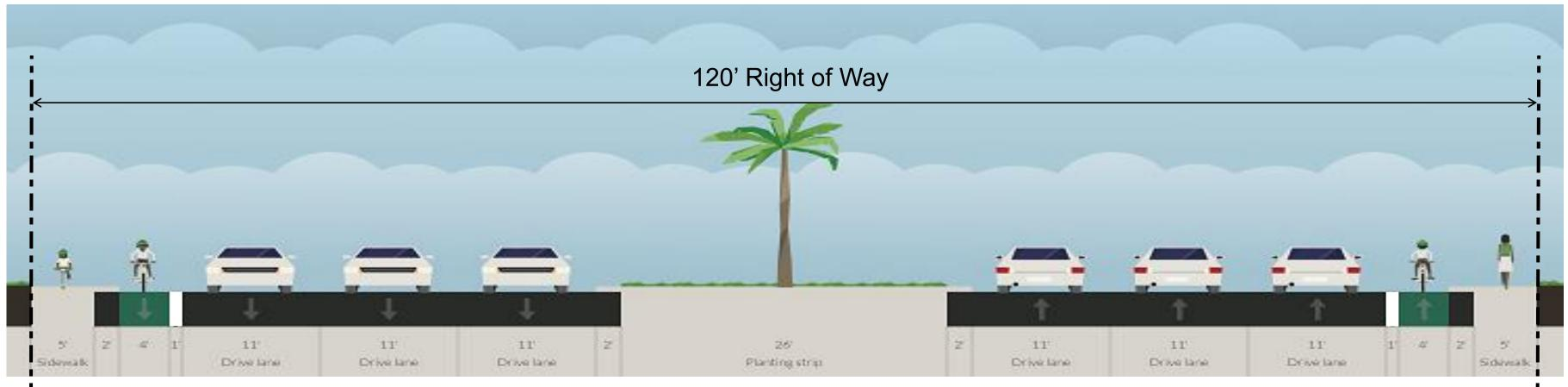
Winston Park By-Pass Southbound



Park			nston	
NN			Park	and
1 50t	WW 5	NW 49th Ave	-	
hOr	1st St	NW 48th Ave	VW 52n	Wins
		NW 47th Ave	d St	pping (
	bad			ě ž

Sawgrass expwy to Northern City Limits





EXISTING

PROPOSED

Regional Partnership



Provide Funding



Florida Department of Transportation Design & Construct Project

FDOT



COCONUT CREEK

Broward County

Provide Funding for Segment 5

City of Coconut Creek Provide Design Funding

Cost Estimates

SEGMENTS 1-4

Broward MPO - \$15.3 Million Coconut Creek - \$600k Total of \$15.9 Million

> broward MPO metropolitan planning organization

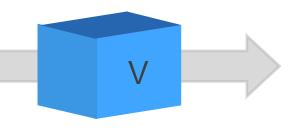
FDO





Cypress Creek Interchange Study

Complete Streets TAC







Legislative Priorities

Presented by: Shane Laasko, Renaissance Planning





BACKGROUND - CYPRESS CREEK "UPTOWN" AREA

- Well-positioned for future investment
 - Dynamic growth area
 - Excellent access to I-95, Tri-Rail, and bus services
 - Higher education institutions
 - Major corporate facilities
 - High elevation
- Area roads have safety and operational deficiencies that are projected to get worse
- FDOT is beginning the PD&E process for interchange improvements



INTRODUCTION

30

FDOT'S PURPOSE FOR EXAMINGING THE INTERCHANGE

- Safety and congestion concerns at the interchange
 - Traffic to/from Cypress Creek and Commercial interchanges produce operational and safety issues
- First ever systematic analysis of Broward I-95 interchanges since construction in 1970s
 - FDOT mandate to preserve safety and operational efficiency on the SIS
 - Establishing funding priorities for SIS improvements



WHAT IS PD&E?

- FDOT Project Development and Environment (PD&E)
- Used to review different alternatives, including a "No Build" scenario
 - Contains an <u>extensive public comment process</u>
- Commercial/ Cypress Creek I-95 system interchange PD&E study starts December 2015

This outreach will help FDOT prepare for the second s



he PD&E process

INTRODUCTION

32

CYPRESS CREEK I-95 INTERCHANGE

Areawide Vision

Conceptual Site Plan

- ullet

Interchange Concept Reports



The interchange area has been studied by several stakeholder groups

• Uptown Urban Village - ULI Technical Assistance Panel for the City of Fort Lauderdale • 2011 TOD Training Course

Cypress Creek TOD (Proposed Pilot Project) – Seven50 Southeast Florida Prosperity Plan • Cypress Creek Mobility Hub Master Plan – SFRTA & MPO • FDOT Park-And-Ride Site Plan – Stiles Cypress Creek Conceptual Site Plan (No Longer Under Consideration)

Interchange Concept Development Report: I-95 at Cypress Creek Road [Cypress Creek ICDR] Interchange Concept Development Report: I-95 at Commercial Boulevard [Commercial Blvd ICDR]

INTRODUCTION

CYPRESS CREEK I-95 INTERCHANGE - VISIONS


- Stakeholder visioning plans contain a wide range of possibilities
 - Stakeholders envision...
 - Walkable, mixed-use, development, close to transit
 - A vibrant, urban economic hub
 - Transform Cypress Creek from a barrier into a seam
- A multiway boulevard concept for Cypress Creek Road and Andrews
 - Removing the southbound I-95 ramp from Andrews Avenue
- Alternative ramp locations for southbound I-95 on-ramp at Andrews Avenue



INTRODUCTION

FDOT'S EFFORT TO DATE

- FDOT is master planning 16 of Broward's I-95 interchanges
- process
 - Several Conceptual Design Alternatives (CDA) were tested
 - FDOT chose one CDA to use to develop cost estimates for work programming purposes



FDOT developed an Interchange Concept Development Report (ICDR) for Cypress Creek Road to inform the PD&E

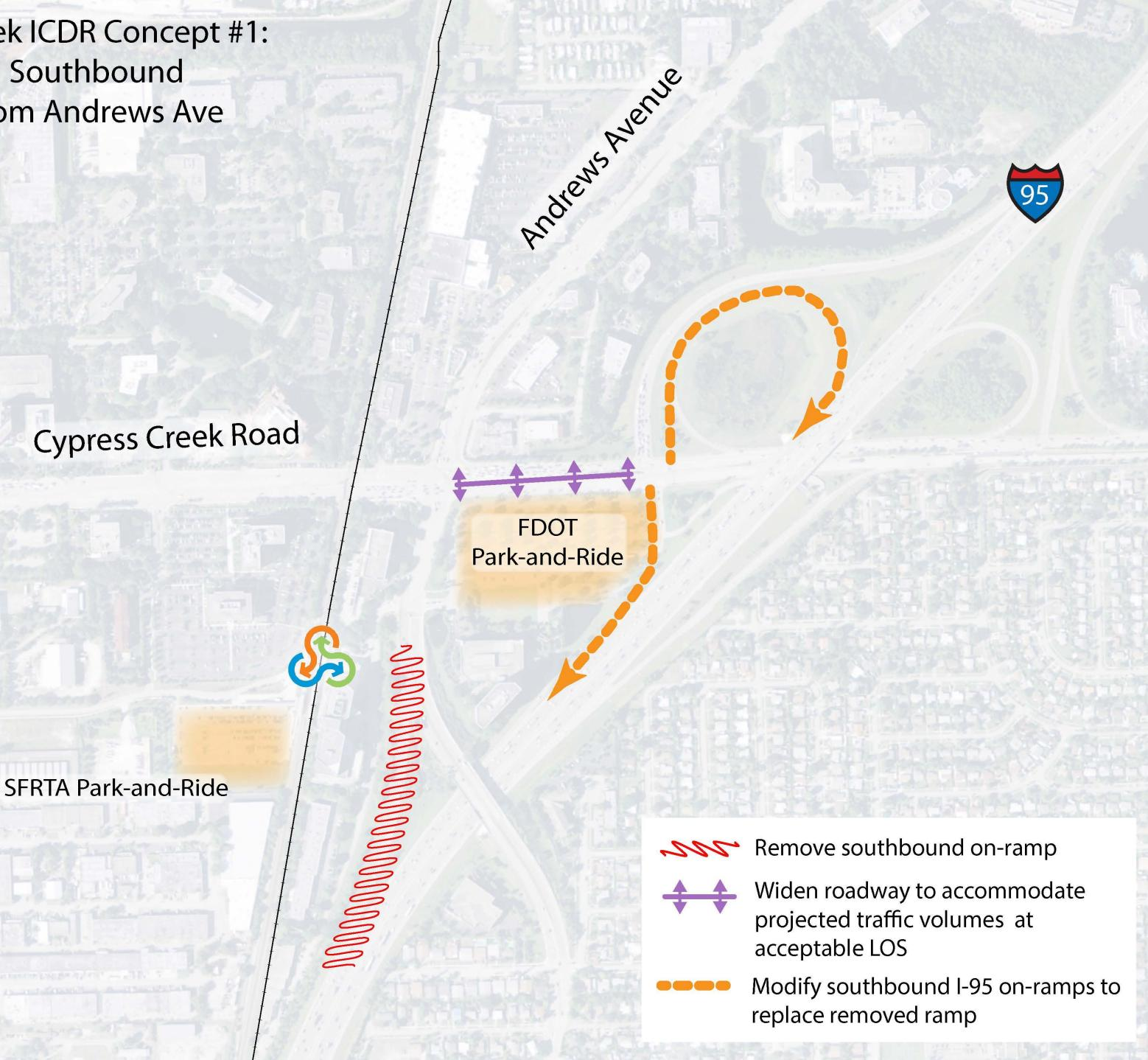
Concept #1:

- Eliminates existing southbound on-ramp from Andrews Avenue
- Diverts volume to Cypress Creek Road / I-95 southbound off-ramp intersection
- Two options for ramps:
 - Existing westbound to southbound loop ramp modified to accommodate leftturning vehicles
 - New southbound ramp through the FDOT park-and-ride lot accessed by rightturning vehicles from Cypress Creek Road

Cypress Creek ICDR Concept #1: Remove I-95 Southbound **On-Ramp from Andrews Ave**

Road

Powerline



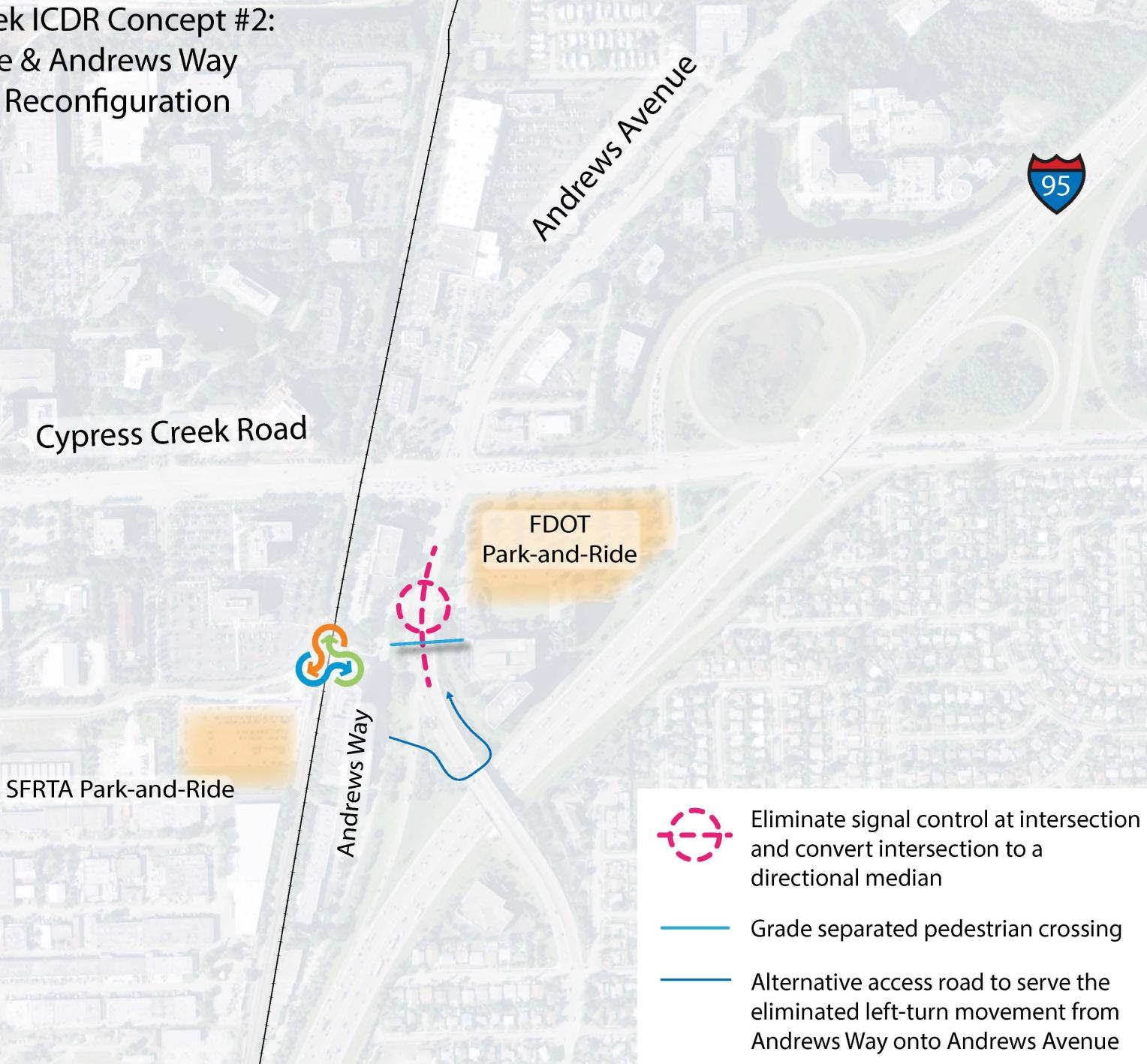
Concept #2:

- Eliminates the signal control at the intersection of Andrews Avenue and Andrews Way
- Converts intersection to a directional median
- Creates grade separated pedestrian crossing

Cypress Creek ICDR Concept #2: Andrews Ave & Andrews Way **Intersection Reconfiguration**

Road

Powerline





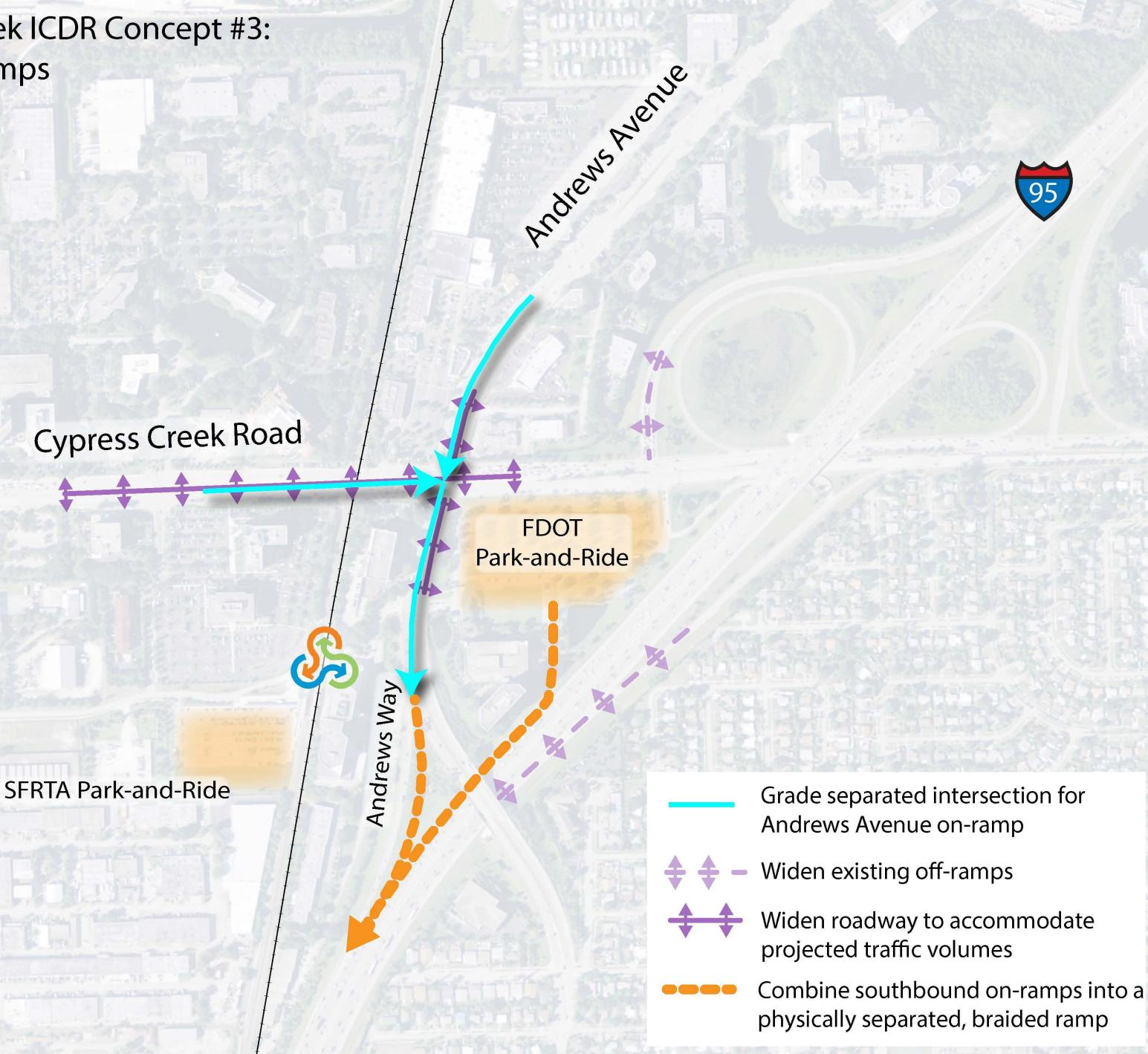
Concept #3:

- Highest LOS mitigation
- Grade separations at Cypress Creek Rd at Andrews Ave and Andrews Ave at Andrews Way
- Traffic to southbound I-95 elevated above local traffic; merges with on-ramp at Andrews Ave
- Balances safer pedestrian crossing of Andrews Ave and Cypress Creek Rd with access to I-95
- Creates a visual impact

Cypress Creek ICDR Concept #3: **Elevated Ramps**

Road


Powerline





STAKEHOLDER REACTION TO ALTERNATIVES

o **Inconsistent** with vision for the area



Conceptual Design Alternatives

39



WHAT NOW?

- FDOT is revisiting projections for the PD&E study
 - ICDR projections are subject to change
 - FDOT priority number one: Safety
 - No traffic backing up onto mainline I-95
 - Ramps and cross-streets need to operate at acceptable levels of service
- Capital improvements are needed to provide needed capacity and safe accommodation for pedestrians and bicyclists

SAFETY FIRST

40

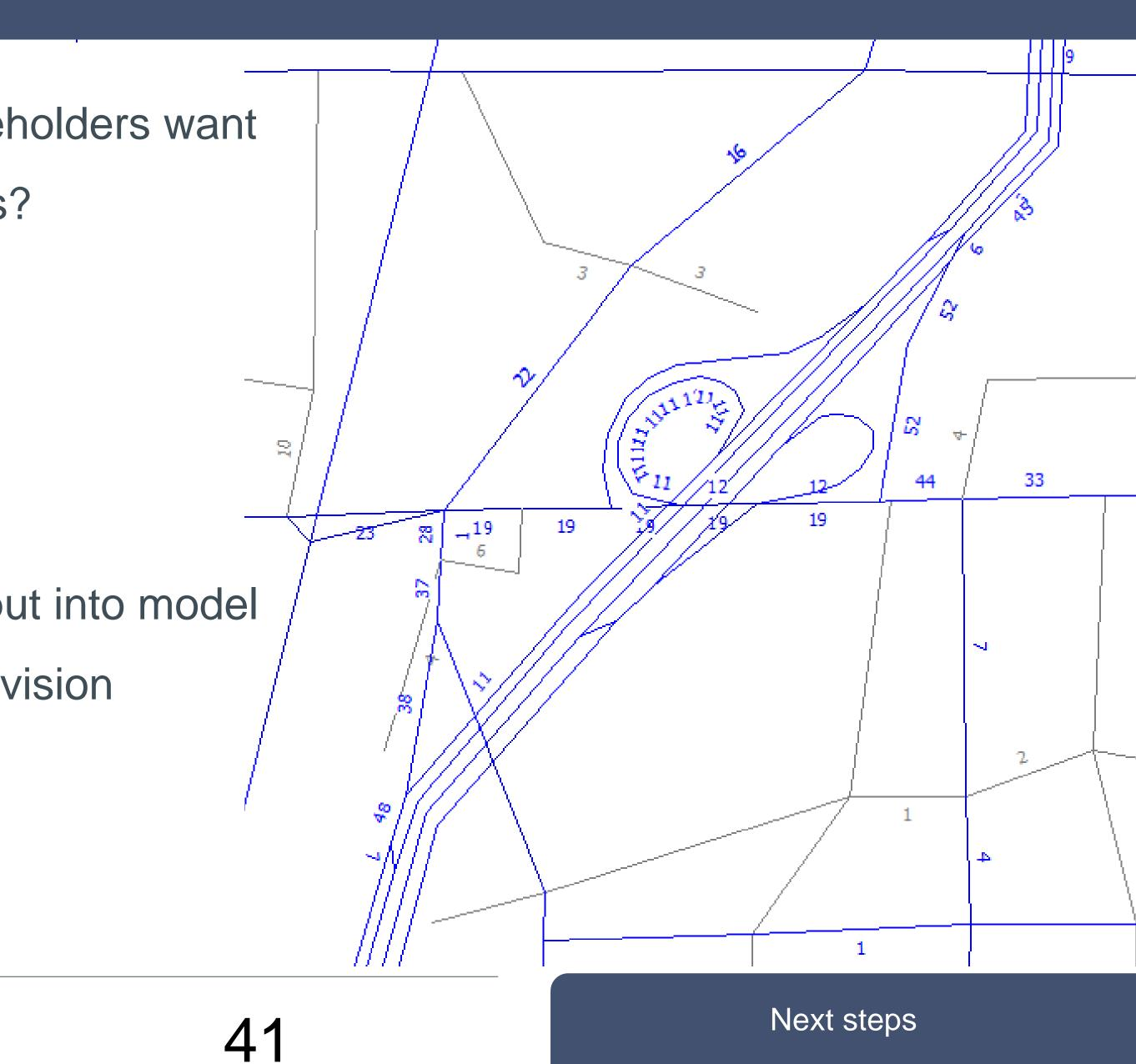
Next steps



NEXT STEPS...

FDOT needs to understand what stakeholders want

- What are stakeholder goals?
 - Development
 - Transit service
 - Transit ridership
 - Mode split
- FDOT needs specific assumptions to put into model
 - To account for stakeholder vision
 - For accuracy



'PRE-PD&E' STAKEHOLDER OUTREACH



FDOT met with 10 stakeholder agencies:

- **Broward County Traffic** Engineering
- Broward County Highway **Construction & Engineering**
- South Florida Regional Transportation Authority
- **Broward County Planning Council**
 - Broward County Planning & **Redevelopment Division**
 - City of Fort Lauderdale
 - **Broward Metropolitan Planning** Organization

42

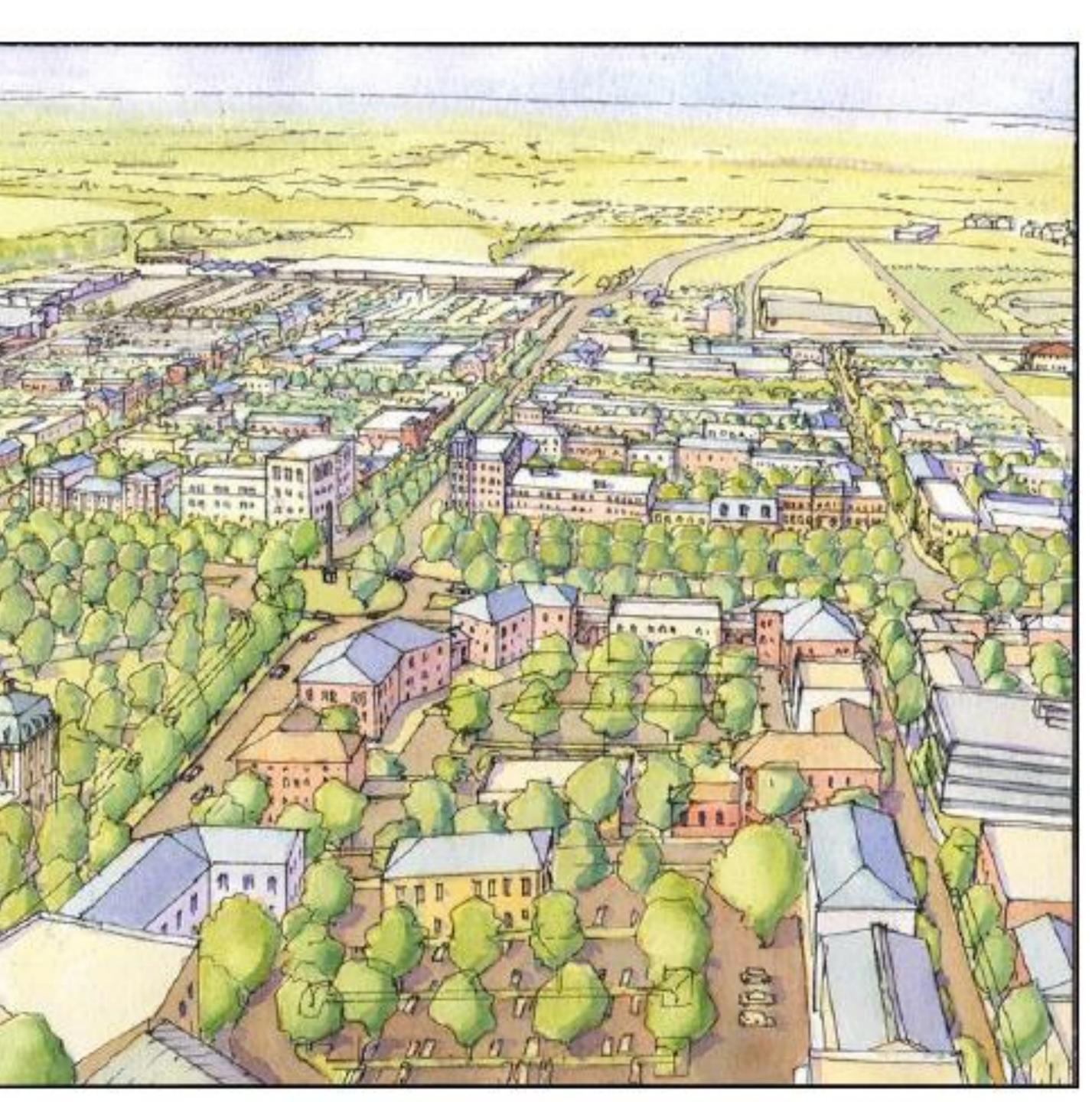
- **Envision Uptown**
- **Broward County Transit**
 - City of Oakland Park

'Pre-PD&E' Stakeholder Outreach





CONSENSUS: Mixed-use walkable vibrant transit-oriented urban village



GENERAL CONSENSUS – BIG PICTURE VISION



RENAISSANCE PLANNING

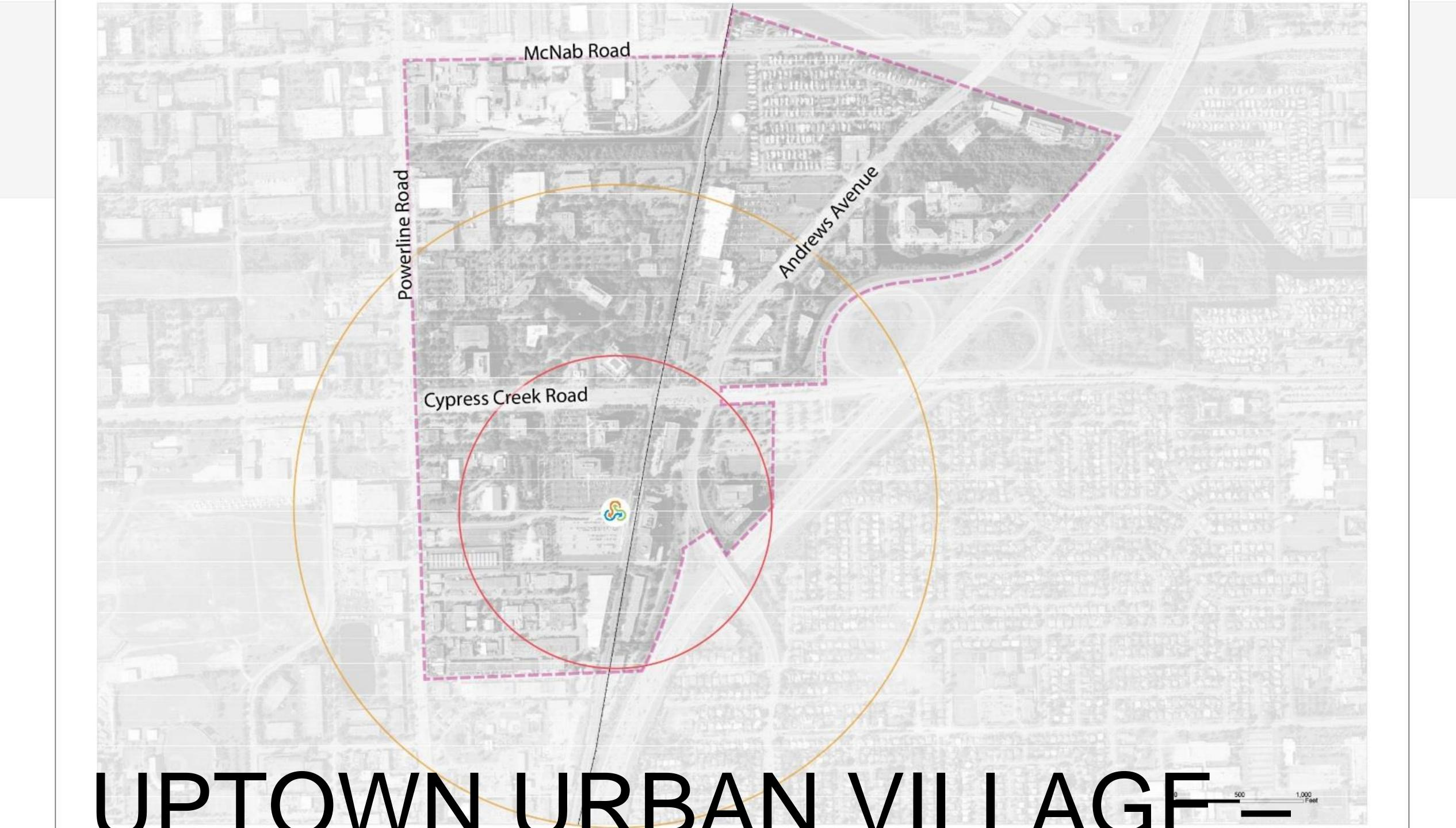


Receiving area for new growth Maximize walkability and transit access

What We've Heard

44

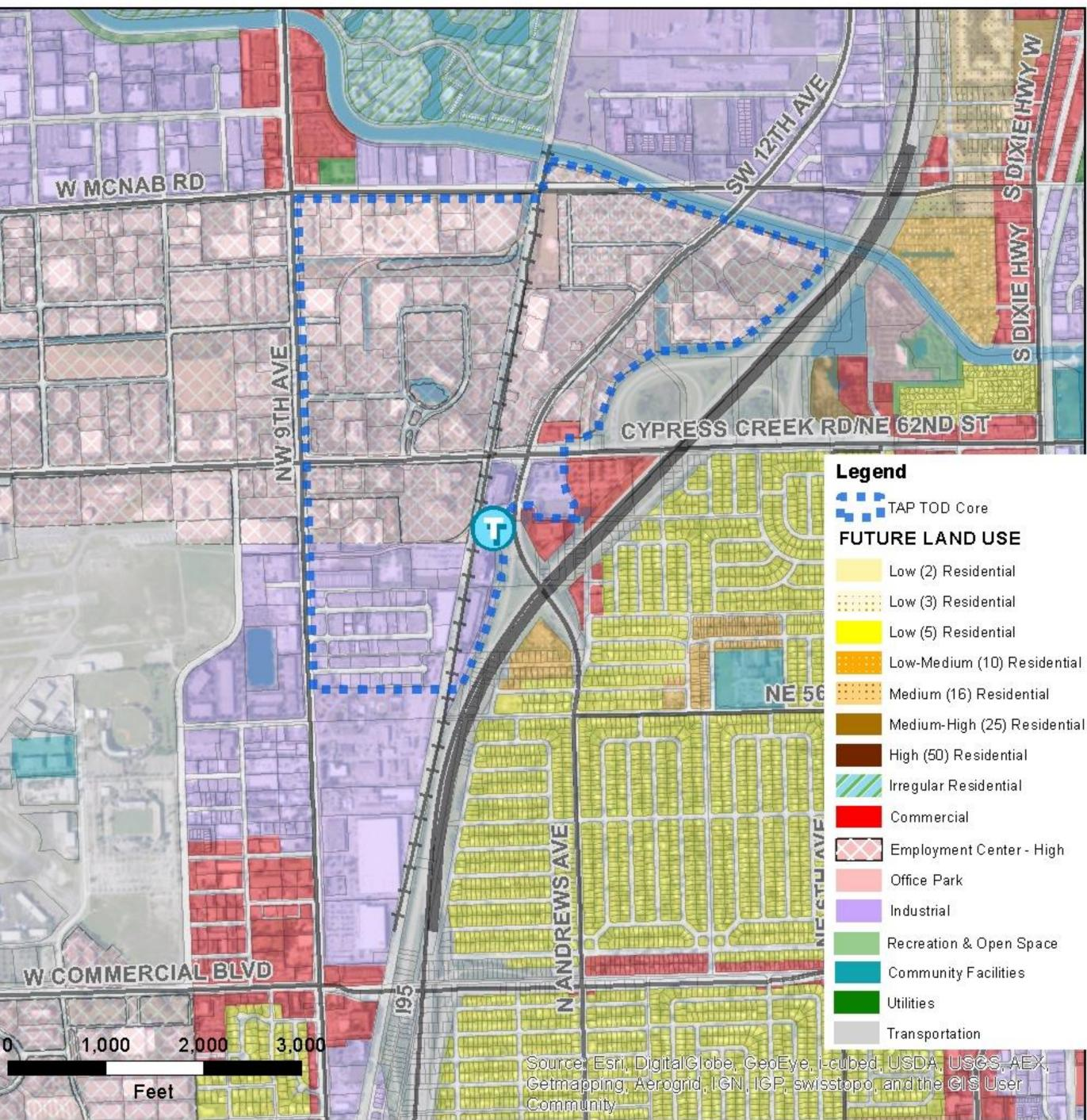






UNANIMOUS:

There will be more density and more residential uses than the MPO's adopted 2040 projections for population and jobs



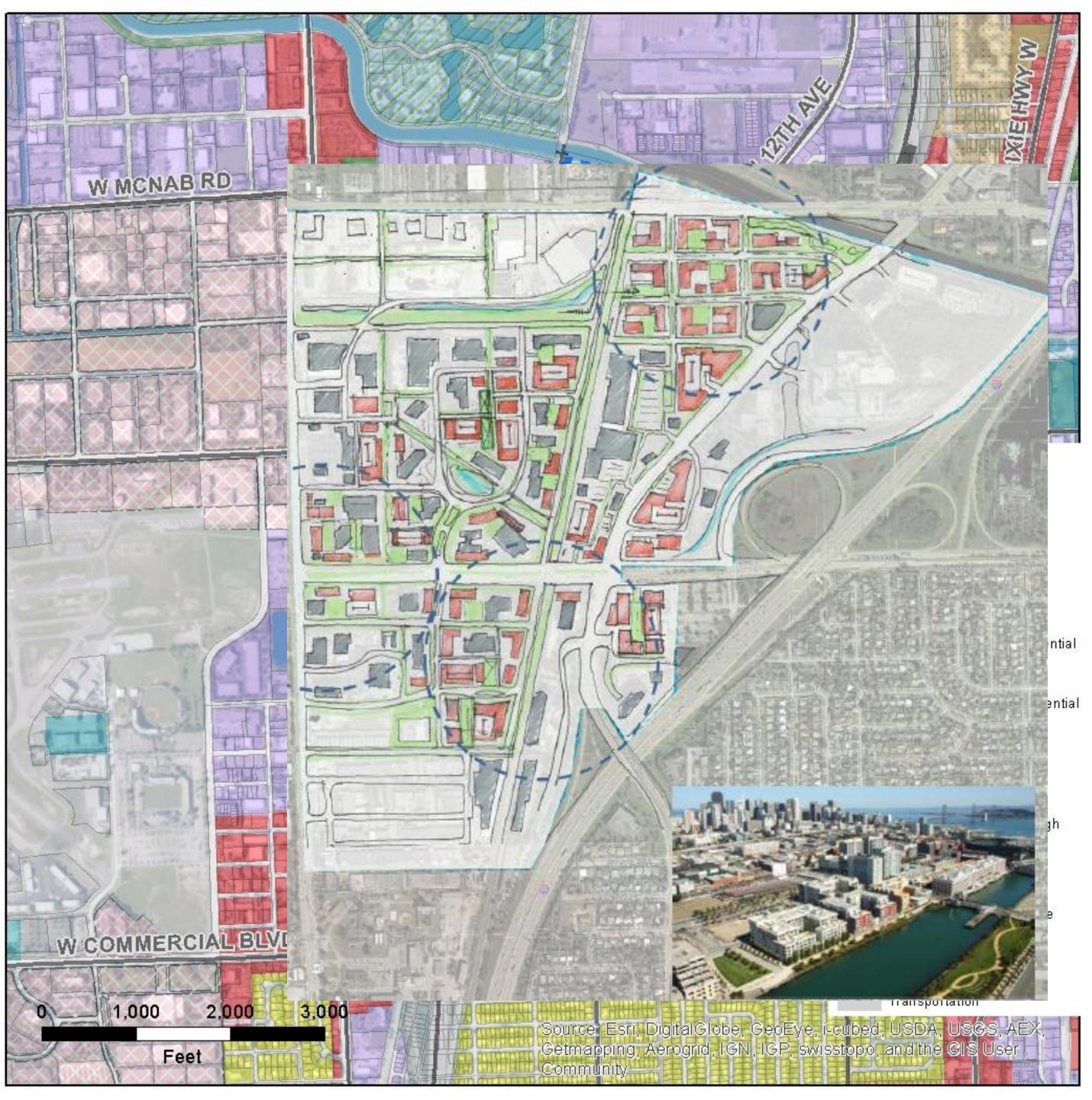


- Cypress Creek Road and Andrews Ave are <u>barriers</u> for pedestrians
- Limited potential for TOD north of Cypress Creek Rd
- Enhanced connectivity across all quadrants of Cypress Creek Rd and Andrews Ave
- Shade and landscaping to improve pedestrian environment



Land Use Plan Amendment

- Key players are still defining the details
 - Who initiates the application?
 - How much added density?
 - What is the phasing of amendments?



Lane Repurposing on Cypress **Creek Rd and Andrews Ave**

- Clear energy to change the cross-section
- City needs to initiate:
 - Lane elimination application
 - Traffic study for County approval

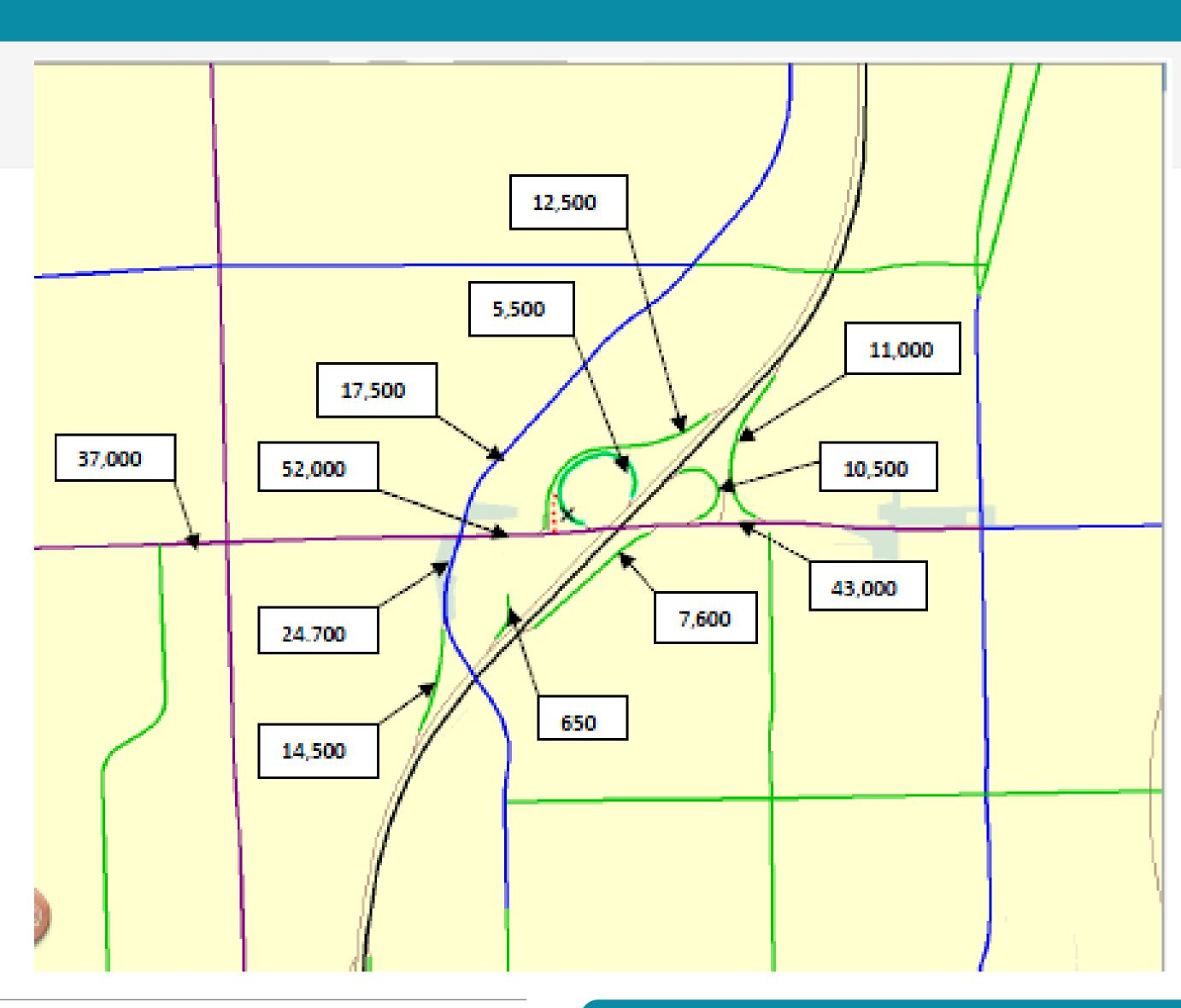


49

What We've Heard

Considerations for Traffic Volumes

- Higher densities
- More balanced jobs/housing
- More walking
- Higher transit ridership
- Millennial impact
- Traffic volume trend



50

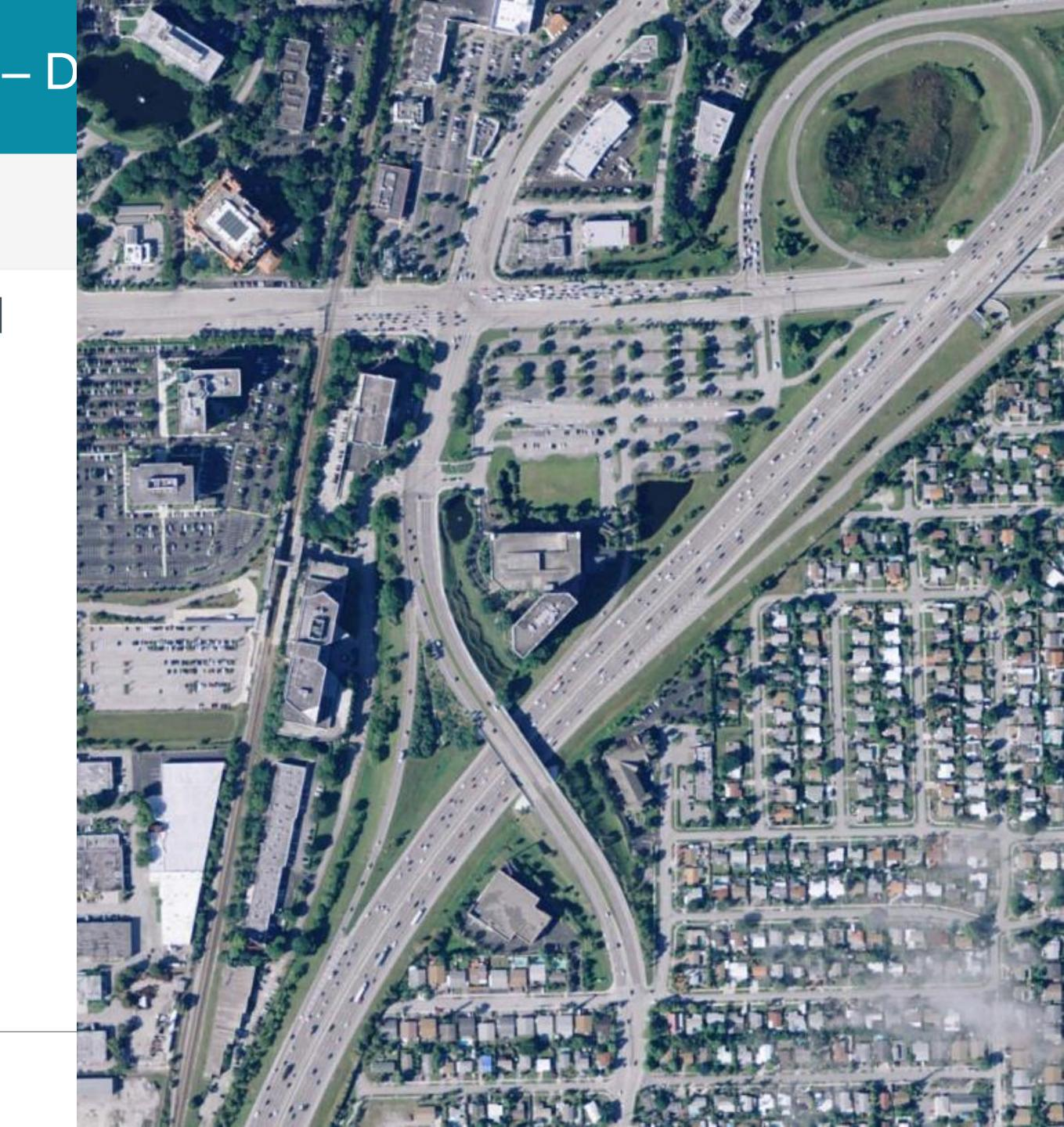
What We've Heard

Eliminate Andrews Ave Southbound On-Ramp

- Key pedestrian and transit connection
- Catalyze development potential

Elevated Ramps

- Levels of opposition
- Design details could be critical



NEXT STEPS...

- We have developed a synthesis report summarizing and comparing the completed studies
 - We will update this report with stakeholder meeting findings
- The outreach for this project will conclude in November 2015
 - FDOT PD&E process will begin in December 2015
 - Stakeholder agencies and the public will have many opportunities to provide comment and be involved in the process



Comments or Questions?

Jessica Dimmick, AICP, EIT jdimmick@citiesthatwork.com 561-404-7261 x304





53



Legislative Priorities




Complete Streets TAC









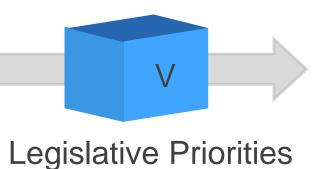






Wheels Conference: November 11-15 in Miami Dania Beach HCZ Nov. 21 at Patch Open Streets Fort Lauderdale Nov. 22 Las Olas


Complete Streets TAC











Thank you!



Don't Forget to Visit: www.browardmpo.org/projects-studies/complete-streets If you have any questions or comments, please contact Ricardo Gutierrez at 954.876.0044







